

# LOCATION OF WAITING RESTRICTION SIGNS

# **JUNE 2007**

Street Name	Page Number					
Abbots Close	132					
Abingdon Drive	150					
Addiscombe Road	49					
Airfield Road	79,92,94,107					
Airfield Way	92,107					
Amble side	39					
Anchor Close	99					
Argyle Road	82,84					
Arthur Lane	50					
Arthur Road	50					
Arundel Way	133					
Asquith Close	58					
Avenue Road	31,47					
Avon Buildings	52					
Avon Run Close	100					
Avon Run Road	100,101,113,115					
Avon View Road	74					
Bailey Drive	32					
Bargates	43,50,52					
Bargates Co-op Access	52					
Bargates Service Road	52					
Barrack Road	15,27,29,31,32,41					
Beacon Drive	132					
Beaconsfield Road	52					
Beaulieu Avenue	27,30					
Beaulieu Road	30,31					
Belvedere Road	50					
Bingham Road	90					
Bosley Close	34					
Bosley Way	34					
Brabazon Drive	109					
Braemar Drive	135,136,148					
Bridge Street	55					
Brook Way	120					
Bronte Avenue	53					
Bub Lane	78,96					
Buccaneers Close	77					
Buce Hayes Close	138					
Bure Close	96,112					
Bure Haven Drive	95,97					
Bure Homage Gardens	97					
Bure Lane	97,98,101,109,119,120					
Bure Road	97					
Burley Road	76,97					
Burnett Avenue	27					
Burnett Road	31					
Burnham Road	66					
Burton Road	87					

Street Name	Page Number
The Buttery	57,65
Castle Avenue	128,130
Cameron Road	57
Campbell Road	73,74
Capesthorne	101
Castle Street	44,56
Caxton Close	106
Chapel Gate	3,5
Chapel Lane	5
Chestnut Way	74
Chewton Common Road	137,138,148
Chichester Way	92,98
Christchurch Bypass	52,61,62,63,64,85,86,87,102,110
Church Lane	44
Church Street	44
Clarendon Road	49
Coastguard Way	84
Copse Way	128
Court Close	77
Cricket Close	83
Croft Road	91
Cross Way	35
Dairy Close	65
De Havilland Way	83,95,96
Dennistoun Avenue	92
Devon Road	27
Disraeli Road	58
Dorset Road	102
Douglas Avenue	42
Dragoon Way	31
Draper Road	89,90
Ducking Stool Lane	43
Dunlin Close	100
Earlsdon Way	127
East Cliff Way	112,120
Edward Road	87,103
Elizabeth Avenue	31
Elm Avenue	35
Elphinstone Road	139
Elmwood Way	132,140
Essex Avenue	37
Everest Road	86
Fairway Drive	24,42
Falcon Drive Service Rd	98
Fairfield	51,52

Street Name	Page Number
Fairmile Road	34,35,36,47,48,49
Falcon Drive	99,100
Farm Lane	99
Fitzmaurice Road	27,29
Forest Rise	123
Forest Way	123
Fountain Way	43
Freshwater Road	112,114
Friars Road	97,100
Fulmar Road	99
Gardner Road	27
Gleadowe Avenue	23,41
Glengarry Way	112
Glenville Road	144,146
Gordon Road	137,138
Grange Road	105,108
Greenways	136
Greywell	13
The Grove	26,34,35,36
Groveley Road	77
Grove Road West	29
Harbour Crescent	82
Heather Close	144,147
Highcliffe Road	105,106,119
High Street	43,44
Highview Close	39
Hillside Drive	39,40
Hinton Wood Avenue	127,128,129,132,134,135
Hoburne Lane	105
Holme Road	139
Hurn Court Lane	12
Hurn Road	33,40
Hunt Road	86,87,88
Hynesbury Road	112,120
Island View Avenue	97,100
Jumpers Avenue	26
Jumpers Road	29
Kings Avenue	23,41
Langley Road	134
Latch Farm Avenue	47
The Lawns	140
Ledbury Road	83,84
Lights Close	51

#### Borough of Christchurch – Street Index

JF/MP/CBC (Con Parking) Order 2007

Street Name	Page Number				
Livingstone Road	57,65				
Lodge Road	26				
Lymington Road	119,121,130,132,138,139,140				
Lyndhurst Road	102,103,111,116,122,123,124				
Magdalen Lane	41				
Maple Close	132				
Marlow Drive	39				
Marlpit Drive	145				
Marmion Green	91				
Martins Hill Lane	68,69,70				
Manor Road	50				
The Meadway	123				
Medina Way	112				
The Meridians	25				
Merlin Way	98				
Merritown Lane	9				
Mill Lane	139, 150				
Mill Road	48				
Millhams Street	43,44				
Millhams Street North	43				
Moffat Road	65				
Monkswell Green	57				
Moorcroft Avenue	66,67				
Montagu Road	140,143				
Mudeford	84,99,101				
Mudeford Green Close	84				
Mudeford Lane	80,83,99				
Mude Gardens	99				
Nea Road	128				
Newlands Road	91				
Normandy Drive	65				
<u></u>	40.00				
Oak Avenue	13,26				
Oakleigh Way	132				
Orchard Close	41				
Orchid Way	63				
Park Close	72				
Park Close	73				
Parkside Parlov Lano	126				
Parley Lane	2,8,9,10,11				
Pauntley Road	78,83				
Pennant Road	91				
Peregrine Road	95,98				
Pine Crescent	128,130				
Pinewood Close	145				
Pittmore Road	66				
Poplar Close	139,140				

Street Name	Page Number	
Portfield Road	31,49	
Princess Avenue	44,46	
Priors Close	120	
Purewell	55,57	
Purewell Close	77	
Purewell Cross Road	65	
Quay Road	44,46,59	
Queens Avenue	46	
Queens Road	77,78	
Ranelagh Road	132	
Raven Way	98	
Redan Close	132	
Regency Crescent	28	
Regent Way	44	
Reid Street	48,49	
Ringwood Road	144,145,149	
Riverlea Road	42	
River Way	14,16,17,18,19,21	
Robins Way	101	
Rothesay Drive	130,131,132	
Rotterdam Drive	65	
Royal Close	47	
The Runway	108,109	
Russell Drive	78	
Sainsburys Access Road	102	
Salisbury Road	67,71,72,73,75,76	
Sandown Road	77	
Sandy Lane	33	
St. Catherines Way	21	
St Catherines Parade	37	
St. Margarets Avenue	42,44,46	
Saufland Drive	117	
Saxonford Road	112,120	
Scotts Hill Lane	65	
Seafield Road	112,120	
Seaton Road	139,140	
Seaway Avenue	112,119,120	
Sheldrake Road	100	
Silver Street	44	
Silver Way	130	
Smugglers Lane North	117,126	
Smugglers Lane South	117,128	
Somerford Road	77,90,91,92,103,106	
Somerford Service Road	90,91,92,103,106	
Somerford Way	90	
Somerset Road	27	

Sopers Lane	
Southcliffe Road	
South View Road	
Stanley Road	
Stanpit	
Station Road	
Stony Lane	
Stony Lane South	
Stour Road	
Stourbank Road	
Stourvale Avenue	
Stour Way	
Stroud Park Avenue	
Stroud Park Avenue	
Suffolk Avenue	
Twynham Avenue	
Tresillian Way	
TESIIIATI WAY	
Valiant Way	
Vecta Close	
Victoria Road	
Viking Way	
vinity vvay	
Warren Avenue	
Waterford Gardens	
Waterford Place	
Waterford Road	
Watermill Road	
Wharncliffe Gardens	3
Wharncliffe Road	
Walkford Road	
Whitehall	
Wickfield Avenue	
Wickfield Close	
Wick Lane	
Willow Drive	
Willow Way	
Wilverley Road	
Woodfield Gardens	
Woodhayes Avenue	
Woodland Way	
Woodstock Road	
Wortley Road	
Wren Close	

### Borough of Christchurch – Street Index

Page Number
42,43,44,45
96,112
42
137,138
77,78,81
50
54,55,63,66,68
55,57
25,41,42,45,50
41,42
14,26
17
 90
 138,140
37
 41,50
146
109
112
81
99
94
84
141
141,143
140,143
47
140
132,141,142,143
145,147,149,151
44,46
44
44
44,46
45
45
103,105,106,107
 125
134
118,121,128
67
138,140,141
 100

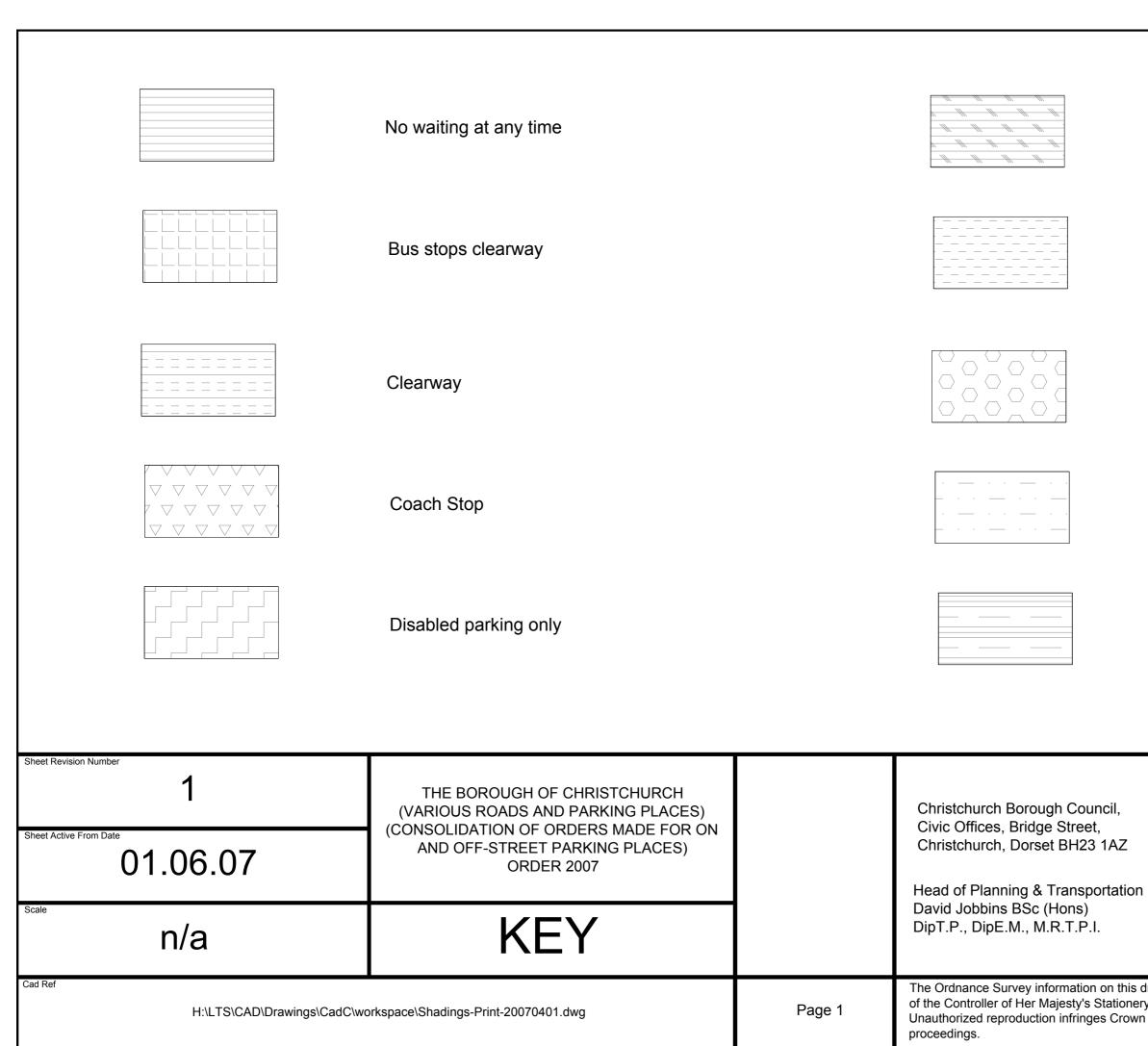
JF/MP/CBC (Con Parking) Order 2007

			-						-		-	-		_		
Area Code	0	1	2	3	4 5	6	Page No.	Area Code	0	1	2	3	4	5	6	
SZ0997NEN	01.03.03						2	SZ1792NWS	01.03.03	01.04.05	01.07.06					
Z0997NES	01.03.03						3	SZ1792NEN	01.03.03							
Z0997SEN	01.03.03						4	SZ1792NES	01.03.03	01.07.06						
Z1097NWN	01.03.03						5	SZ1792SWN	01.03.03							
SZ1097NWS	01.03.03						6	SZ1792SWS	01.03.03	01.04.05						
SZ1097NES	01.03.03						7	SZ1792SEN	01.03.03	01.04.05	01.07.06	01.06.07				
SZ1097SWN	01.03.03					1	8	SZ1792SES	01.03.03	01.04.05	01.07.06	01100101				-
							-			01.04.05	01.07.00					-
SZ1097SEN	01.03.03						9	SZ1793NWN	01.03.03							┢
SZ1197SWN	01.03.03						10	SZ1793NWS	01.03.03	01.06.07						
SZ1197SEN	01.03.03						11	SZ1793NEN	01.03.03	01.06.07						
SZ1197SES	01.03.03						12	SZ1793NES	01.03.03							
SZ1297SES	01.06.07						13	SZ1793SWN	01.06.06							
SZ1393NEN	01.03.03						14	SZ1793SWS	01.03.03	01.07.06	01.06.07					-
											01.00.07					
SZ1393NES	01.03.03						15	SZ1793SEN	01.03.03	01.07.06						-
SZ1394NEN	01.03.03						16	SZ1793SES	01.03.03							
SZ1394NES	01.03.03						17	SZ1891NWN	01.03.03							
SZ1394SEN	01.03.03						18	SZ1892NWN	01.03.03							
SZ1394SES	01.03.03						19	SZ1892NWS	01.03.03			1				
SZ1395NEN	01.03.03	1		1		1	20	SZ1892NEN	01.03.03		1	1	1	1		
		+	<u> </u>				20					+	+	+	<u> </u>	-
Z1395SES	01.03.03					1		SZ1892NES	01.03.03	01.07.05						-
Z1396SWS	01.03.03					-	22	SZ1892SWN	01.03.03	01.04.05		-		-	ļ ļ	
SZ1492NEN	01.03.03						23	SZ1892SWS	01.03.03	01.04.05	01.07.06					
SZ1492NES	01.03.03						24	SZ1892SEN	01.03.03	01.04.05						
Z1492SEN	01.03.03	01.06.07					25	SZ1892SES	01.03.03							
Z1493NWN	01.03.03			1		1	26	SZ1893NWN	01.03.03	01.06.07	1	1	1	1		
SZ1493NWS		01 02 04	01.04.05	01.07.06		1	20	SZ1893NWS		01.06.07	-		1	1		-
	01.03.03	01.03.04	01.04.05	01.07.06		1			01.03.03	01.06.07						-
Z1493NEN	01.03.03	01.04.05				-	28	SZ1893NEN	01.03.03					-	ļ ļ	-
Z1493NES	01.03.03						29	SZ1893NES	01.03.03							
SZ1493SWN	01.03.03	01.07.06					30	SZ1893SWN	01.03.03	01.04.05	01.07.06					
SZ1493SEN	01.03.03						31	SZ1893SWS	01.03.03							
SZ1493SES	01.03.03	1		1		1	32	SZ1893SEN	01.03.03		1	1		1		
Z1494NWN	01.03.03	1		1		1	33	SZ1893SES	01.03.03	01.04.05	1	1	1	1		-
		01.06.07			<u> </u>		33		01.03.03	01.04.00						-
SZ1494NWS	01.03.03	01.06.07						SZ1894SEN								
Z1494SWN	01.03.03						35	SZ1894SES	01.03.03							
SZ1494SWS	01.03.03						36	SZ1992NWN	01.03.03							
Z1494SEN	01.03.03						37	SZ1992NWS	01.03.03	01.04.05						1
SZ1494SES	01.03.03						38	SZ1992NEN	01.03.03					1		
SZ1495SWN	01.03.03	1		1		1	39	SZ1992SWN	01.03.03	1	1	1	1	1		
Z1495SWN				1		1	40		01.03.03			1		1		-
	01.03.03			1		-		SZ1993NWS			-	-	-			-
SZ1592NWN	01.03.03						41	SZ1993NEN	01.03.03							-
SZ1592NWS	01.03.03	01.04.05	01.07.06				42	SZ1993NES	01.03.03							
SZ1592NEN	01.03.03	01.03.04	01.07.06	01.06.07			43	SZ1993SWN	01.03.03							1
Z1592NES	01.03.03	01.03.04	01.04.05	01.07.06	01.06.07		44	SZ1993SWS	01.03.03							
Z1592SWN	01.03.03					1	45	SZ1993SEN	01.03.03	-	1	1	1	1		<u> </u>
		01.07.00	<u> </u>									-	+	+	<u> </u>	-
Z1592SEN	01.03.03	01.07.06			<u> </u>		46	SZ1994NWS	01.03.03							-
Z1593NWN	01.03.03	01.07.06					47	SZ1994NES	01.03.03							-
Z1593NWS	01.03.03	01.04.05					48	SZ1994SWN	01.03.03							
SZ1593SWN	01.03.03	01.06.07					49	SZ1994SEN	01.03.03							
SZ1593SWS	01.03.03	01.06.07		1		1	50	SZ1994SES	01.06.06		1	1		1		
Z1593SEN	01.03.03	01.04.05	1		1		51	SZ2093NWN	01.03.03			1		1		-
			04.07.00		<u> </u>											-
SZ1593SES	01.03.03	01.04.05	01.07.06				52	SZ2093NWS	01.03.03					-	ļ	-
Z1594SWS	01.03.03						53	SZ2093NES	01.03.03							
Z1595SEN	01.03.03						54	SZ2093SWN	01.03.03	01.06.07						
Z1692NWN	01.03.03	01.06.07					55	SZ2093SWS	01.03.03							
Z1692NWS	01.03.03					1	56	SZ2093SEN	01.03.03			1		1		
Z1692NEN	01.03.03	01.04.05	01.07.06	1		1	57	SZ2093SES	01.03.03	-	1	1	1	1		-
		01.04.00	01.07.00		<u> </u>		57								 	-
Z1692NES	01.03.03				<u> </u>			SZ2094SWN	01.03.03							-
SZ1692SWN	01.03.03						59	SZ2094SWS	01.03.03							_
Z1693NWS	01.03.03						60	SZ2094SES	01.04.05	01.07.06						
SZ1693NES	01.03.03						61	SZ2193NWN	01.03.03	01.03.04						
Z1693SWN	01.03.03	01.07.06					62	SZ2193NWS	01.03.03	01.03.04						
Z1693SWS	01.03.03	01.03.04	01.07.06	1		1	63	SZ2193NEN	01.03.03	01.04.05	1	1	1	1		
Z1693SEN	01.03.03	01.00.04	01.07.00	1		1	64	SZ2193NES		01.04.05	01.07.06		1	1		-
		04.07.00	<u> </u>	1	<u> </u>	-			01.03.03	01.04.05	01.07.06	+		+		-
Z1693SES	01.03.03	01.07.06				-	65	SZ2193SWN	01.03.03			-		-	ļ ļ	-
Z1694NWN	01.03.03						66	SZ2193SWS	01.03.03							
Z1694NEN	01.03.03	01.07.06					67	SZ2193SEN	01.03.03							
Z1694SWN	01.03.03					1	68	SZ2194NWN	01.03.03			1		1		
Z1694SWS	01.03.03	1		1			69	SZ2194NWS	01.03.03	01.07.06	01.06.07	1		1		<u> </u>
			<u> </u>		<u> </u>						01.00.07					-
Z1694SEN	01.03.03						70	SZ2194NES	01.03.03	01.06.07				-	ļ	
SZ1695NWN	01.03.03						71	SZ2194SWN	01.03.03							
Z1695NWS	01.03.03	01.06.07					72	SZ2194SWS	01.04.05	01.07.06						
Z1695SWN	01.03.03	01.06.07					73	SZ2194SEN	01.03.03						İ	
Z1695SWS	01.03.03	01.06.07		1		1	73	SZ2293NWS	01.06.06				1	1		-
		01.00.07	<u> </u>		<u> </u>											-
74605050	01.03.03						75 76	SZ2294NWS	01.03.03							
Z1695SES Z1696SWS	01.03.03															

#### ACTIVE DATES OF EACH SIGNS SHEET **REVISION NUMBER**

THIS SIGNS SHEET REVISION NUMBER 4 THIS SIGNS SHEET ACTIVE FROM 01.06.07

\\xserva\shared\\ts\CADc\Word Files for conversion\Index of Sheet Plan vs Revision & Page No (01.04.07) (Signs).doc



No loading

No waiting

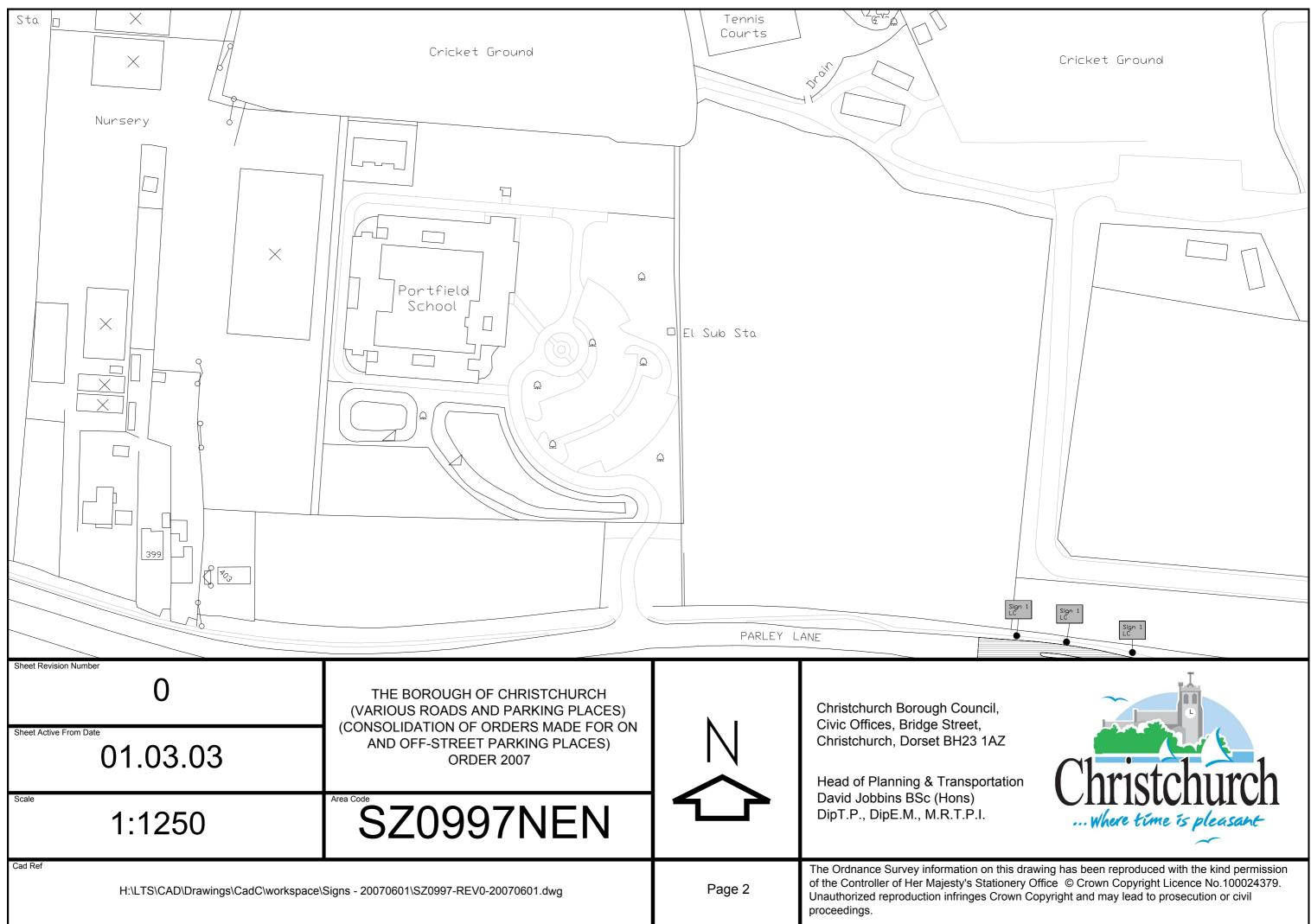
## Hackney carriage stand

Waiting limited

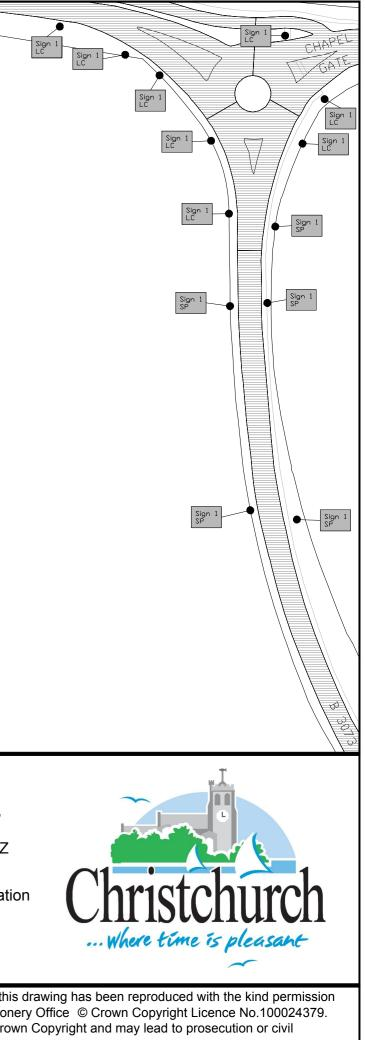
**Residents Only Parking** 

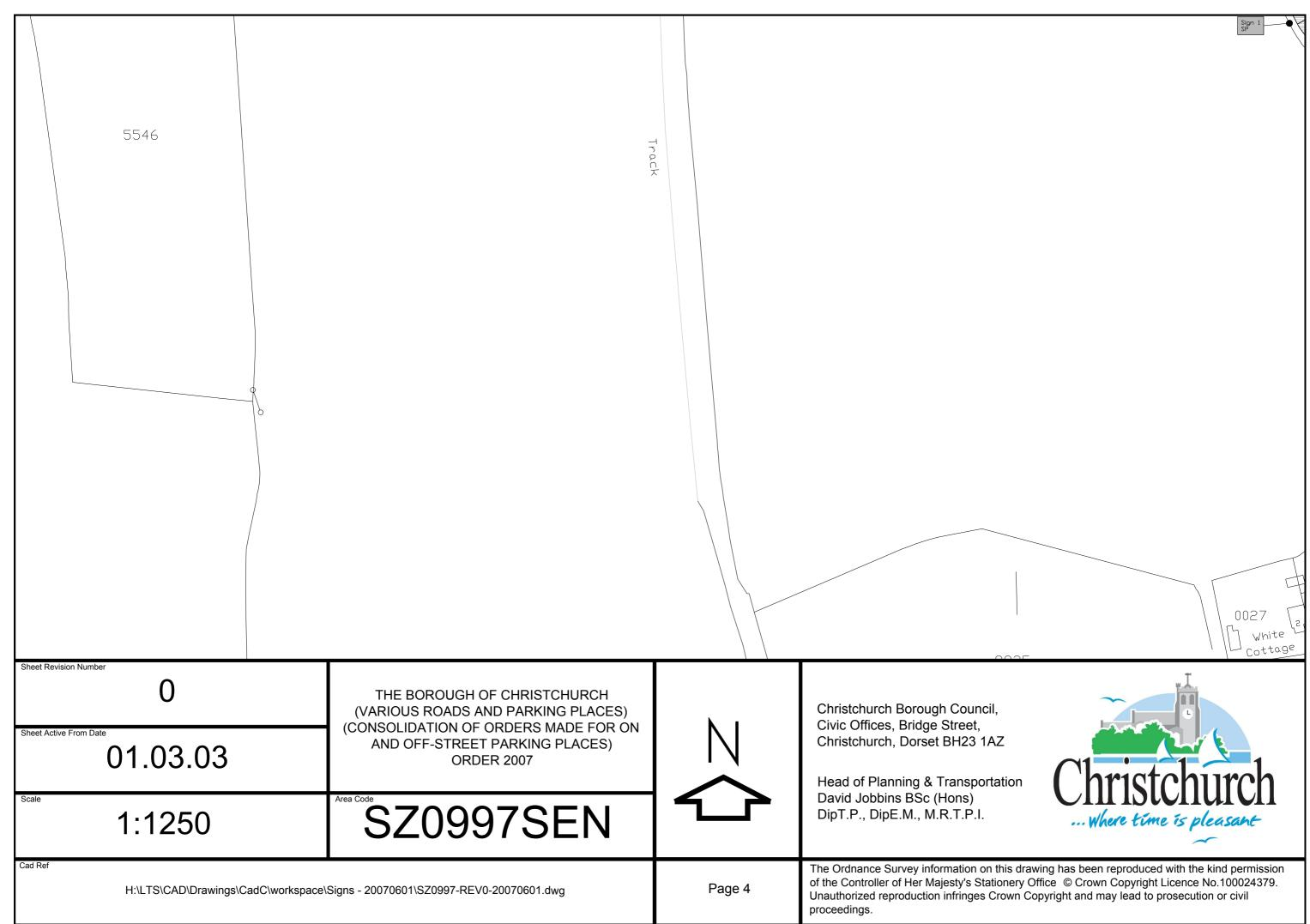


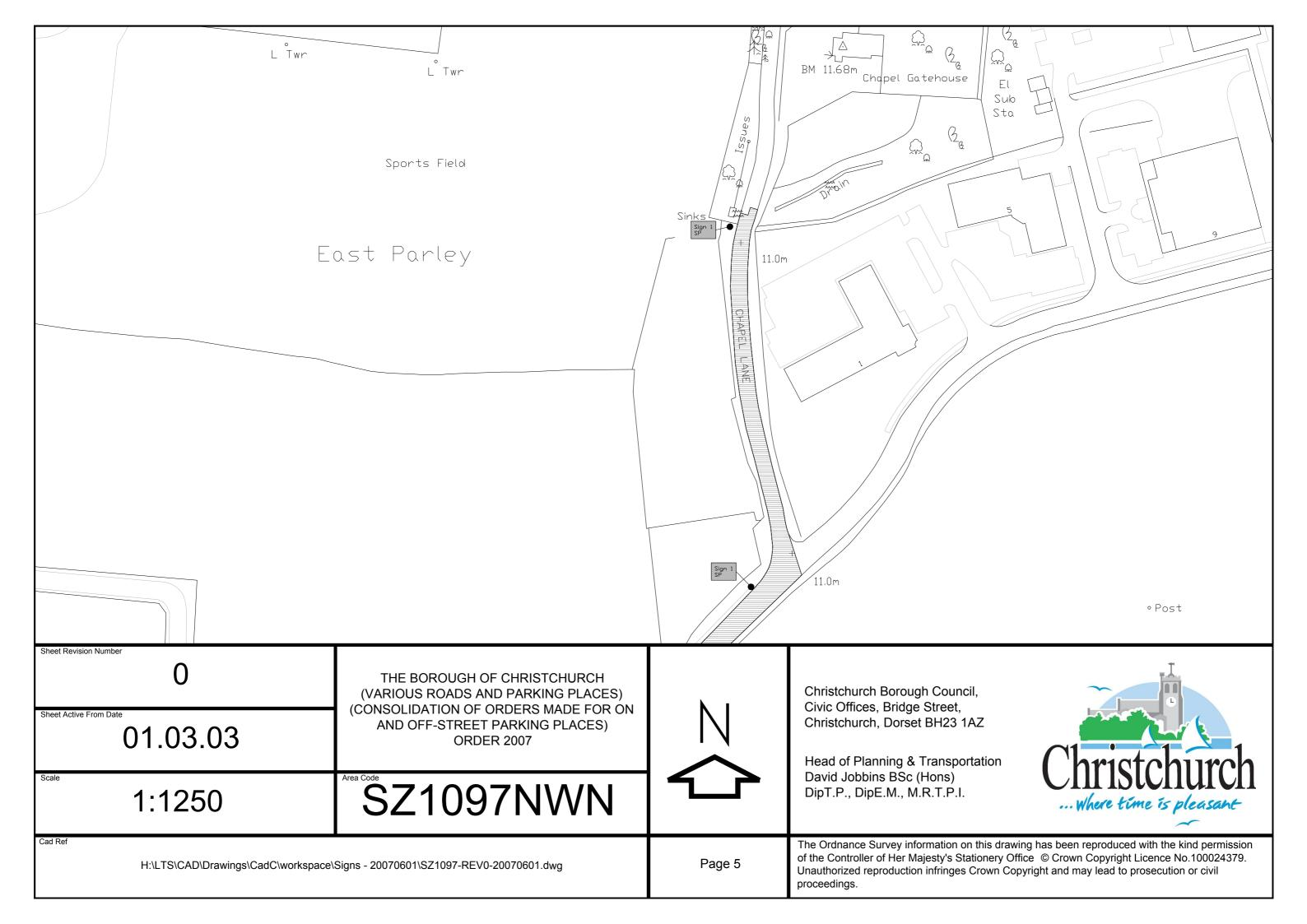
The Ordnance Survey information on this drawing has been reproduced with the kind permission of the Controller of Her Majesty's Stationery Office © Crown Copyright Licence No.100024379. Unauthorized reproduction infringes Crown Copyright and may lead to prosecution or civil

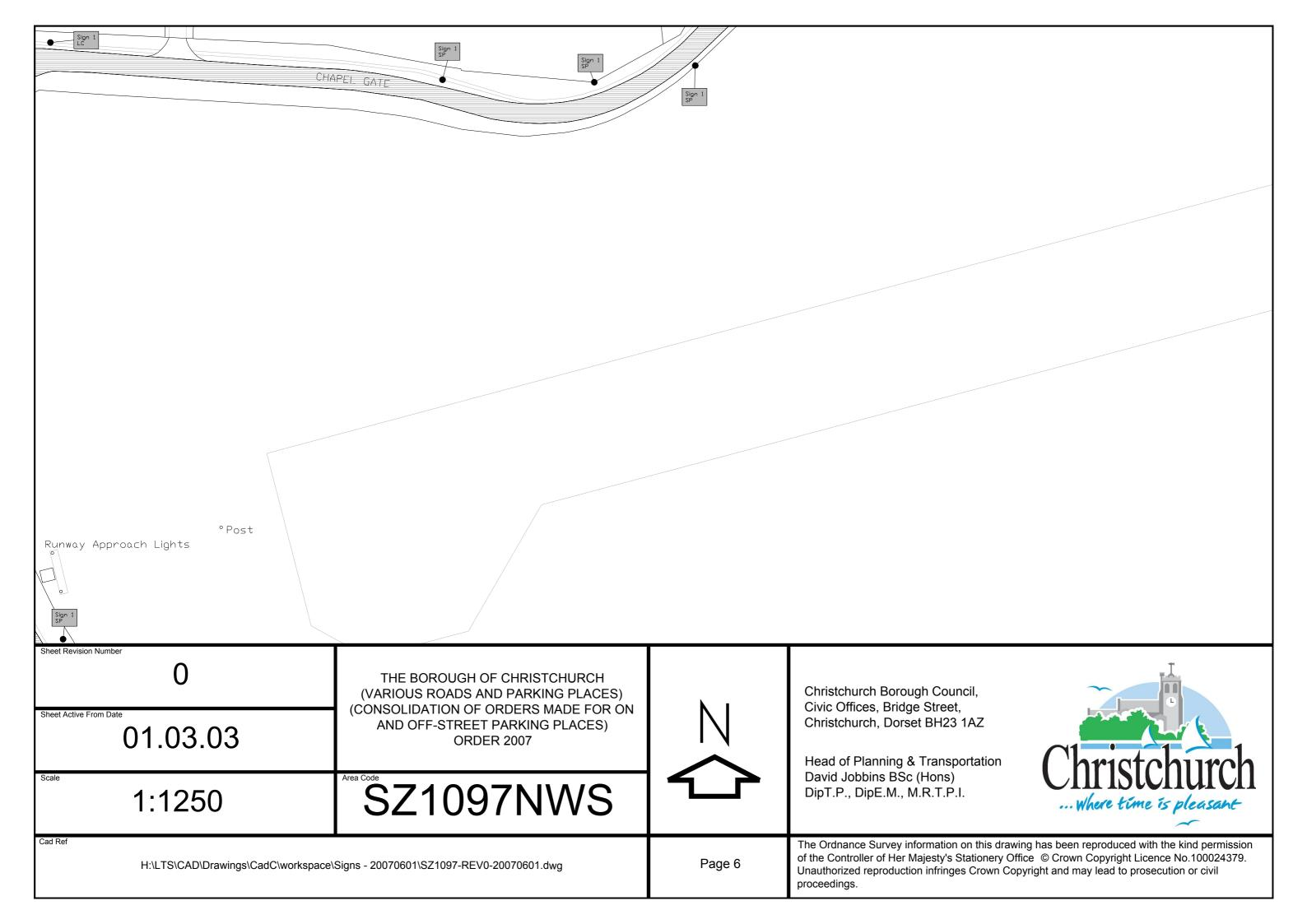


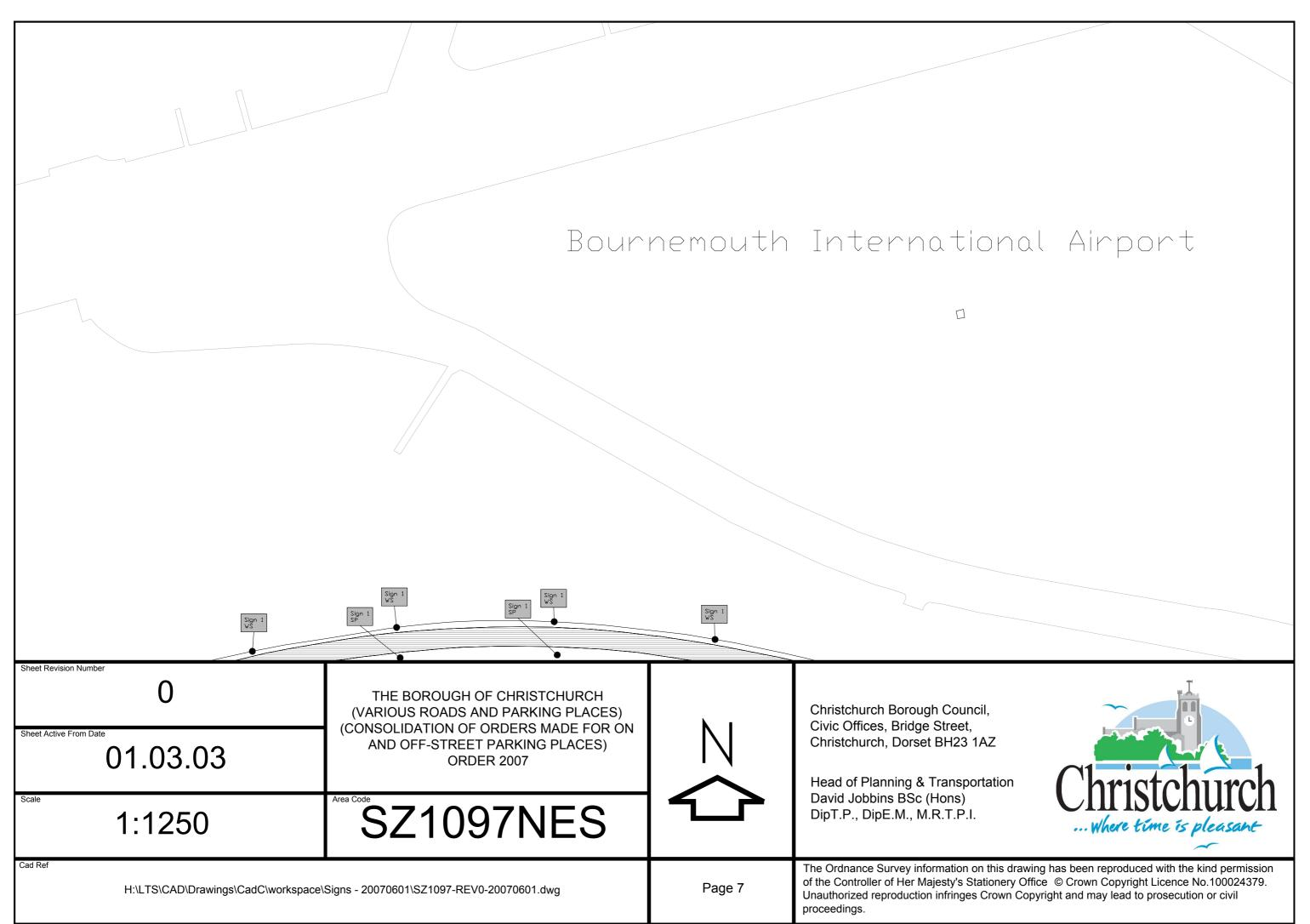
Sheet Revision Number	THE BOROUGH OF CHRISTCHURCH (VARIOUS ROADS AND PARKING PLACES) (CONSOLIDATION OF ORDERS MADE FOR ON		Christchurch Borough Council, Civic Offices, Bridge Street,
Sheet Active From Date 01.03.03	AND OFF-STREET PARKING PLACES) ORDER 2007		Christchurch, Dorset BH23 1AZ Head of Planning & Transportat
Scale 1:1250	Area Code SZ0997NES		David Jobbins BSc (Hons) DipT.P., DipE.M., M.R.T.P.I.
Cad Ref H:\LTS\CAD\Drawings\CadC\work	pace\Signs - 20070601\SZ0997-REV0-20070601.dwg	Page 3	The Ordnance Survey information on the of the Controller of Her Majesty's Station Unauthorized reproduction infringes Croproceedings.

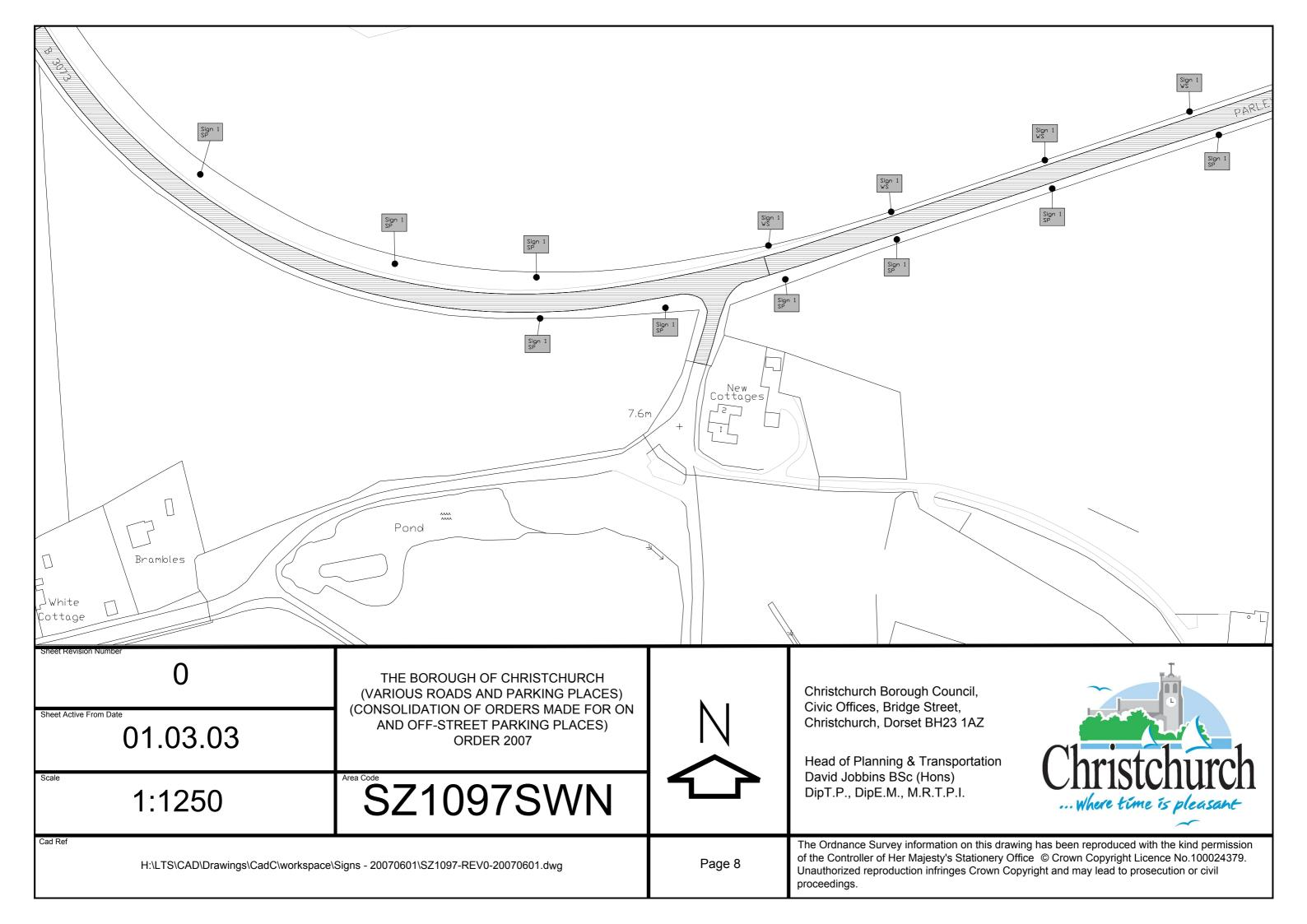




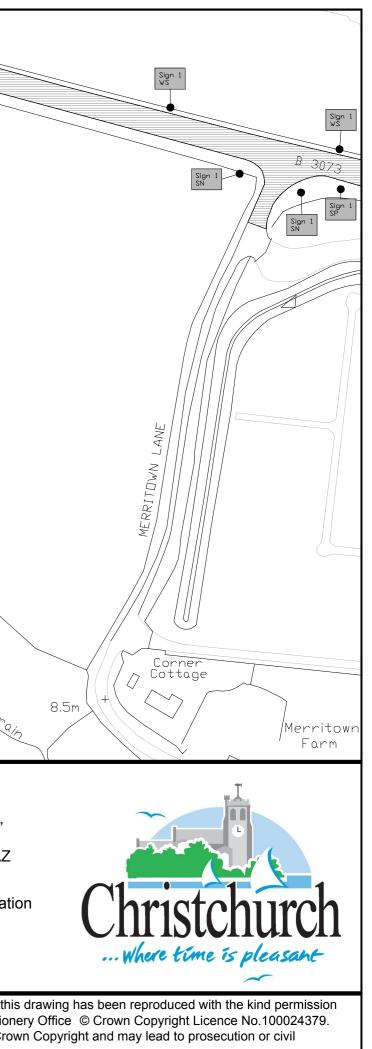


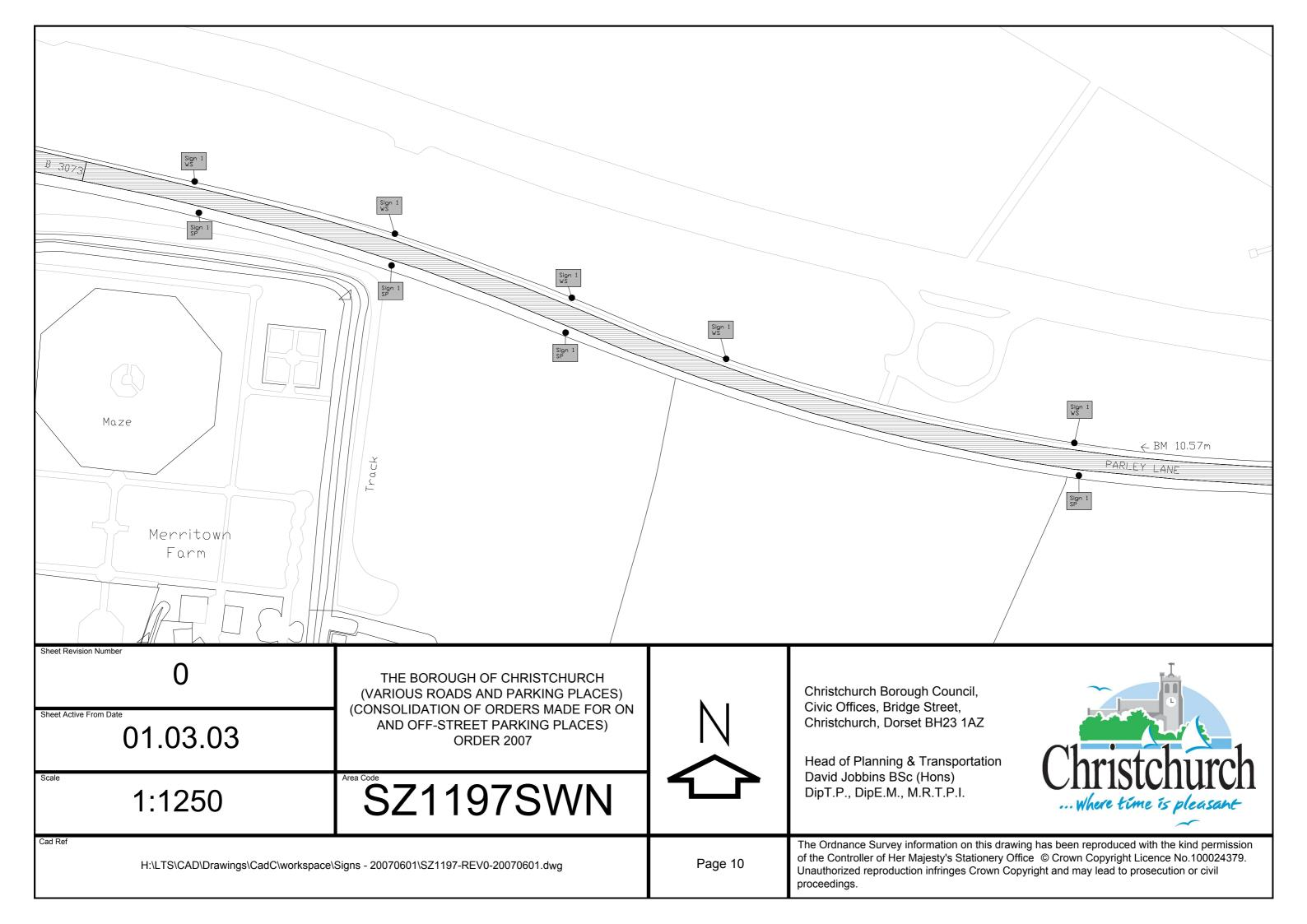


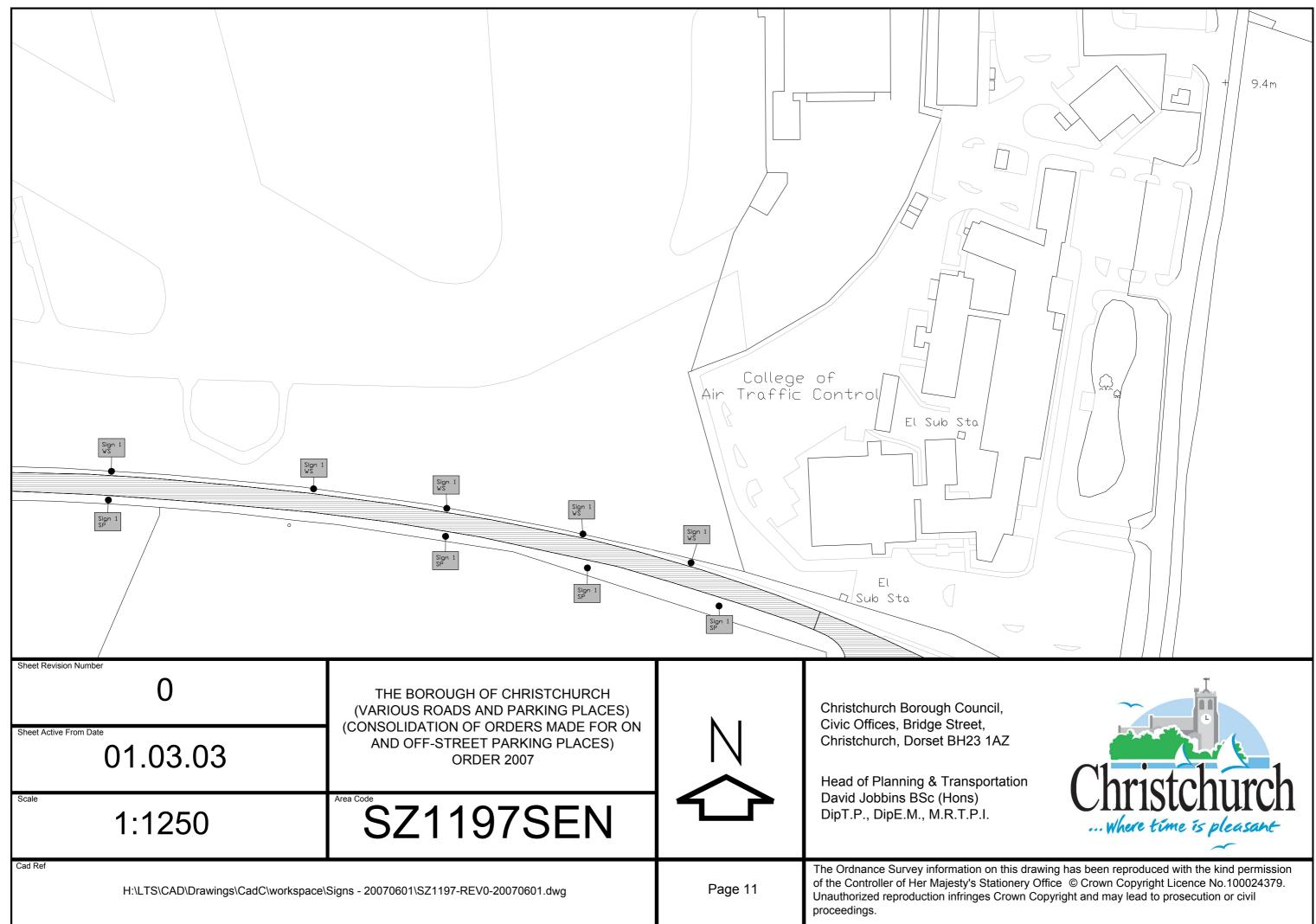


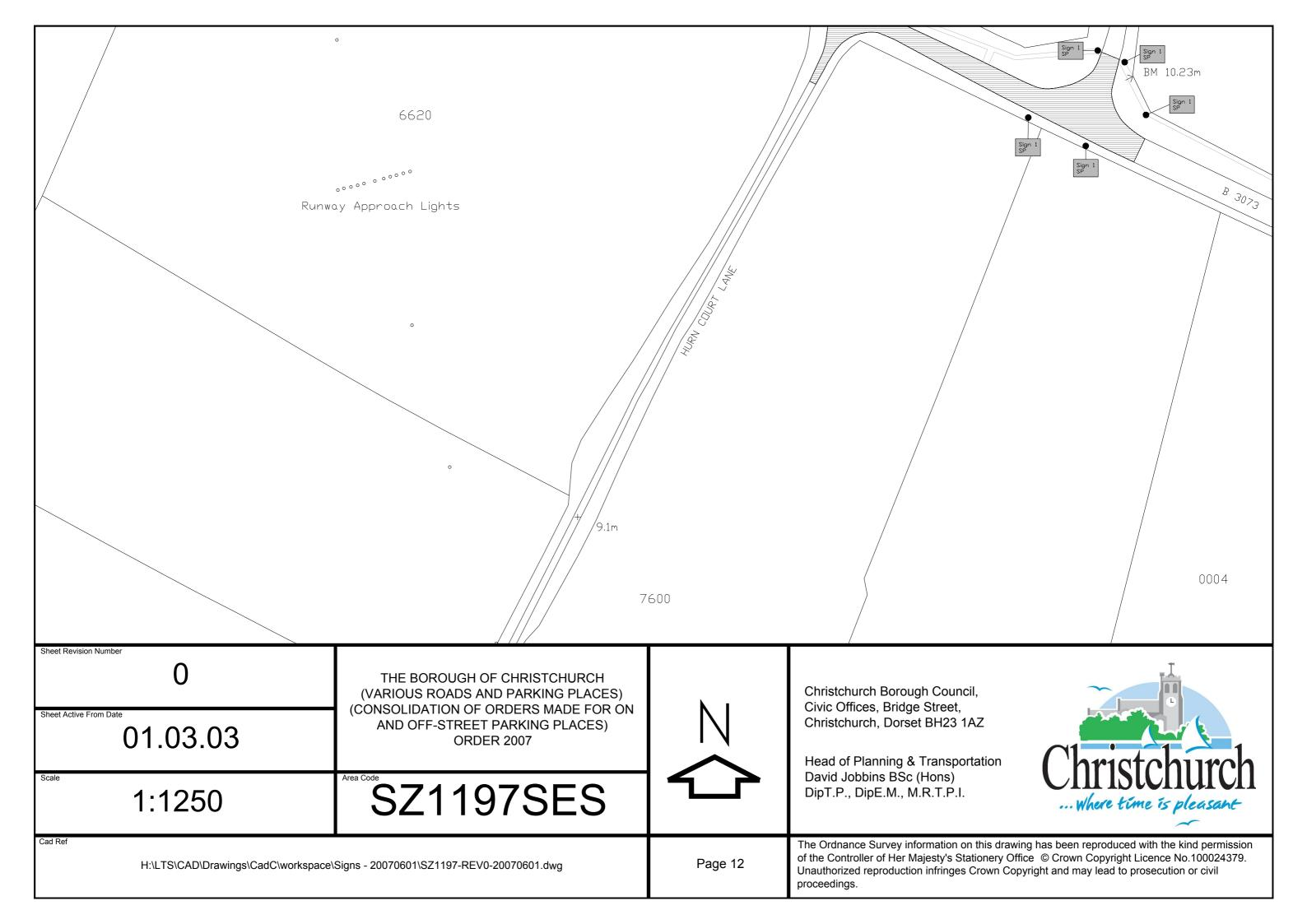


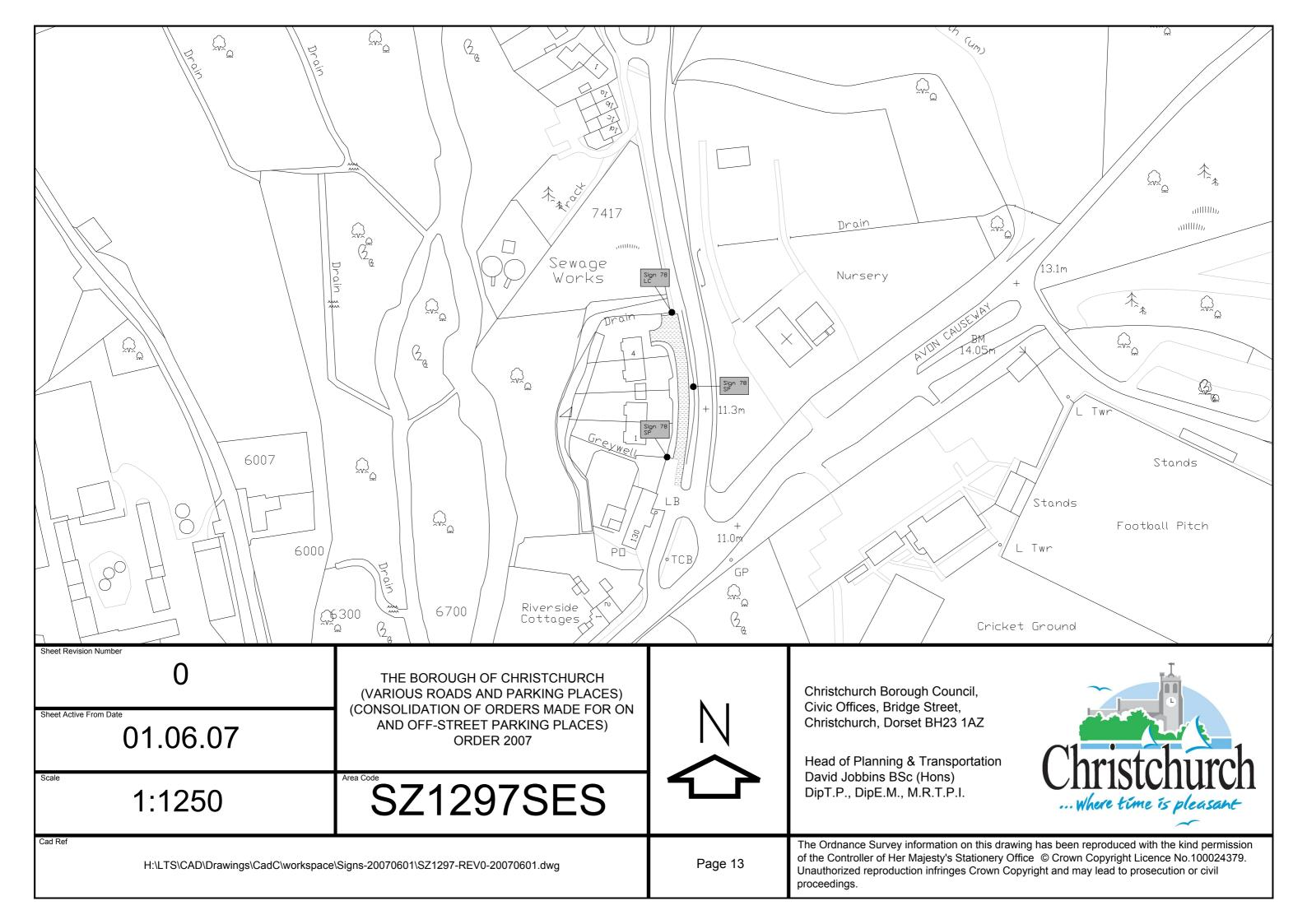
Sign 1 Sign 1 Sign 1 Sign 1		Sign 1 SP	Sign 1 Sign 1 SP
Golf Course			
Sheet Revision Number	THE BOROUGH OF CHRISTCHURCH (VARIOUS ROADS AND PARKING PLACES)		Christchurch Borough Council,
Sheet Active From Date 01.03.03	(CONSOLIDATION OF ORDERS MADE FOR ON AND OFF-STREET PARKING PLACES) ORDER 2007	$ $ $\bigwedge$	Civic Offices, Bridge Street, Christchurch, Dorset BH23 1A2 Head of Planning & Transporta
<sup>Scale</sup> 1:1250	Area Code SZ1097SEN		David Jobbins BSc (Hons) DipT.P., DipE.M., M.R.T.P.I.
Cad Ref H:\LTS\CAD\Drawings\CadC\worksp	- ace\Signs - 20070601\SZ1097-REV0-20070601.dwg	Page 9	The Ordnance Survey information on the of the Controller of Her Majesty's Static Unauthorized reproduction infringes Criproceedings.

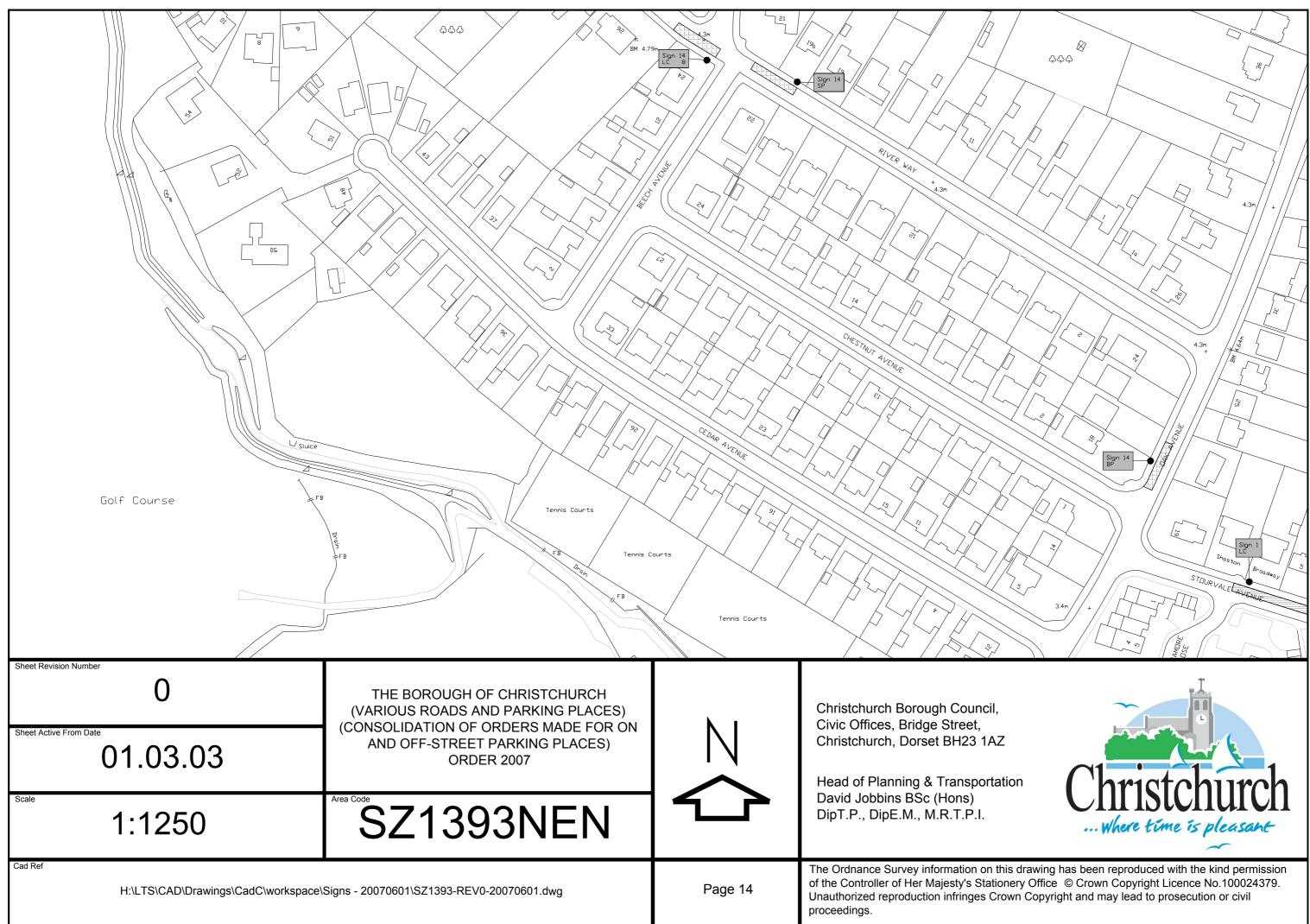


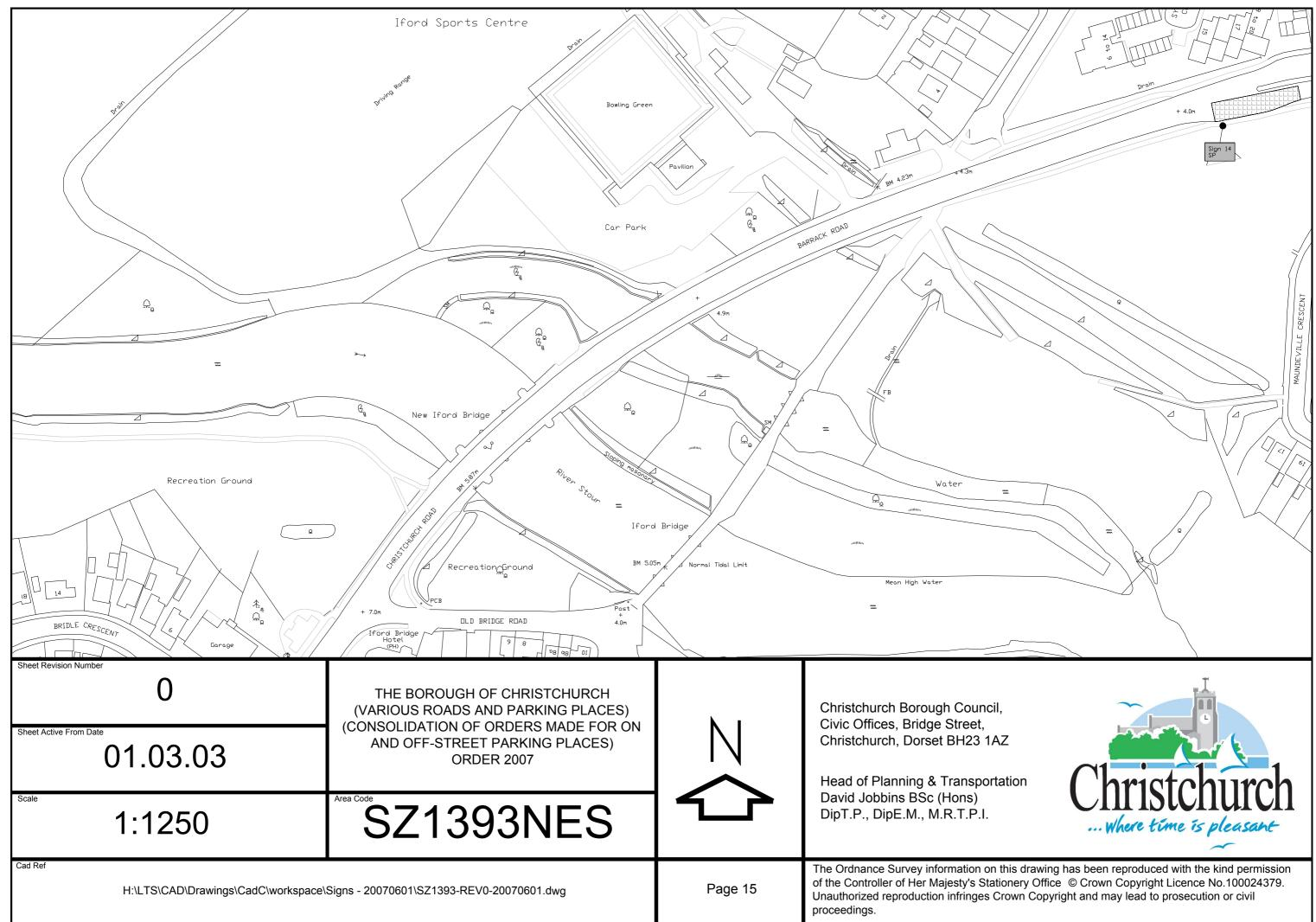




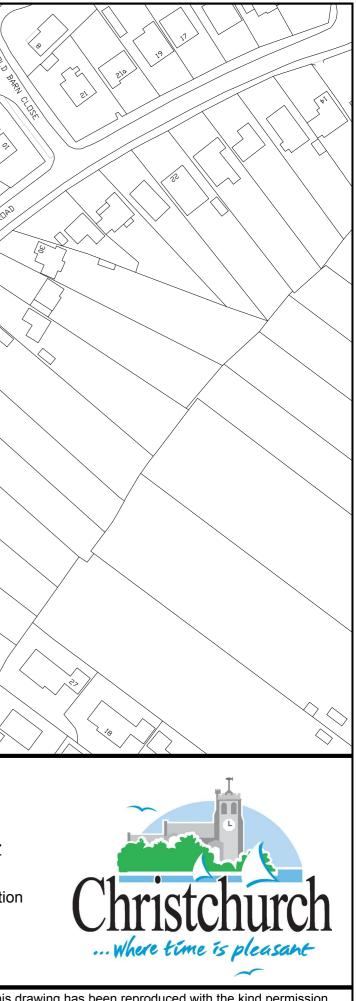




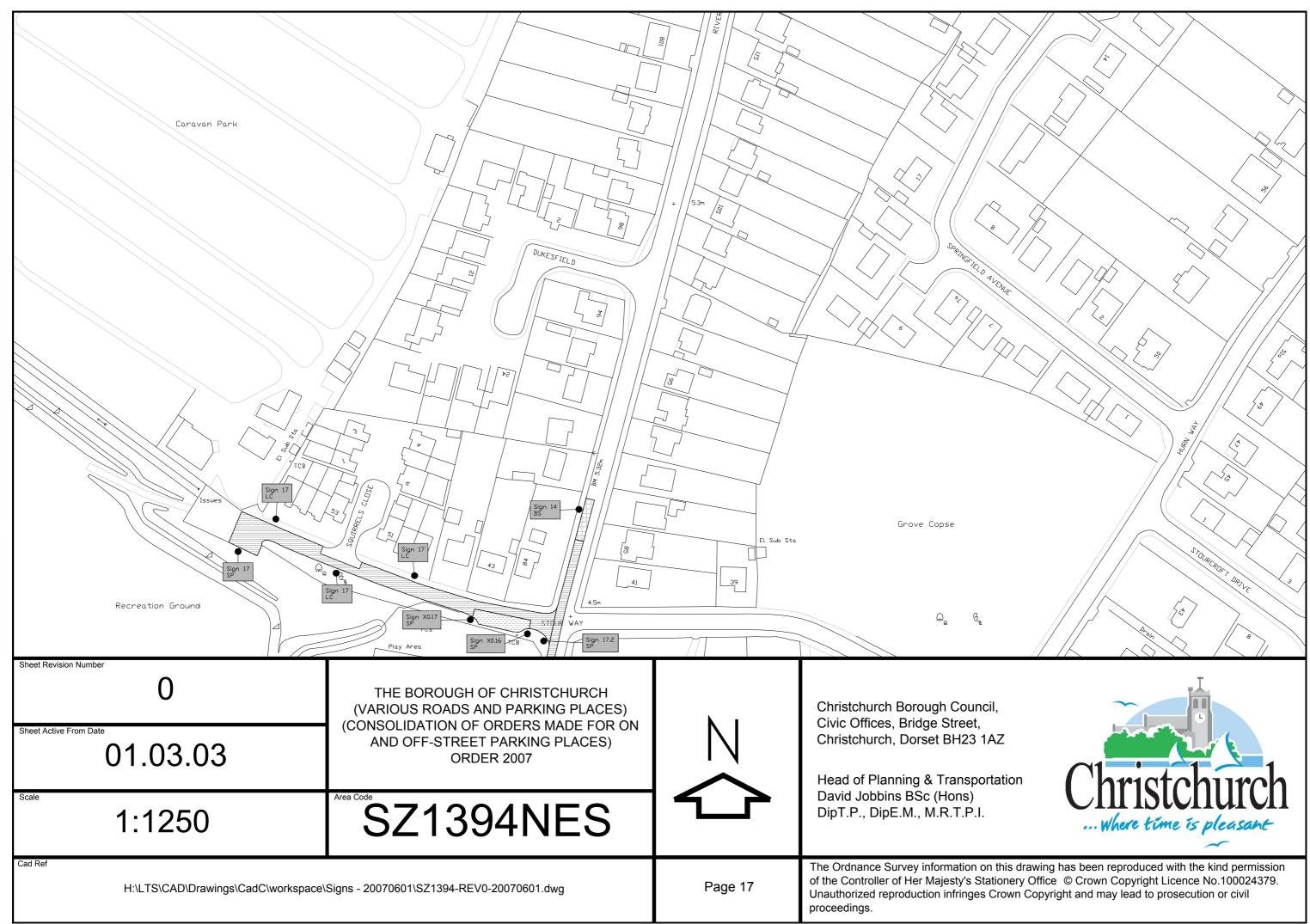


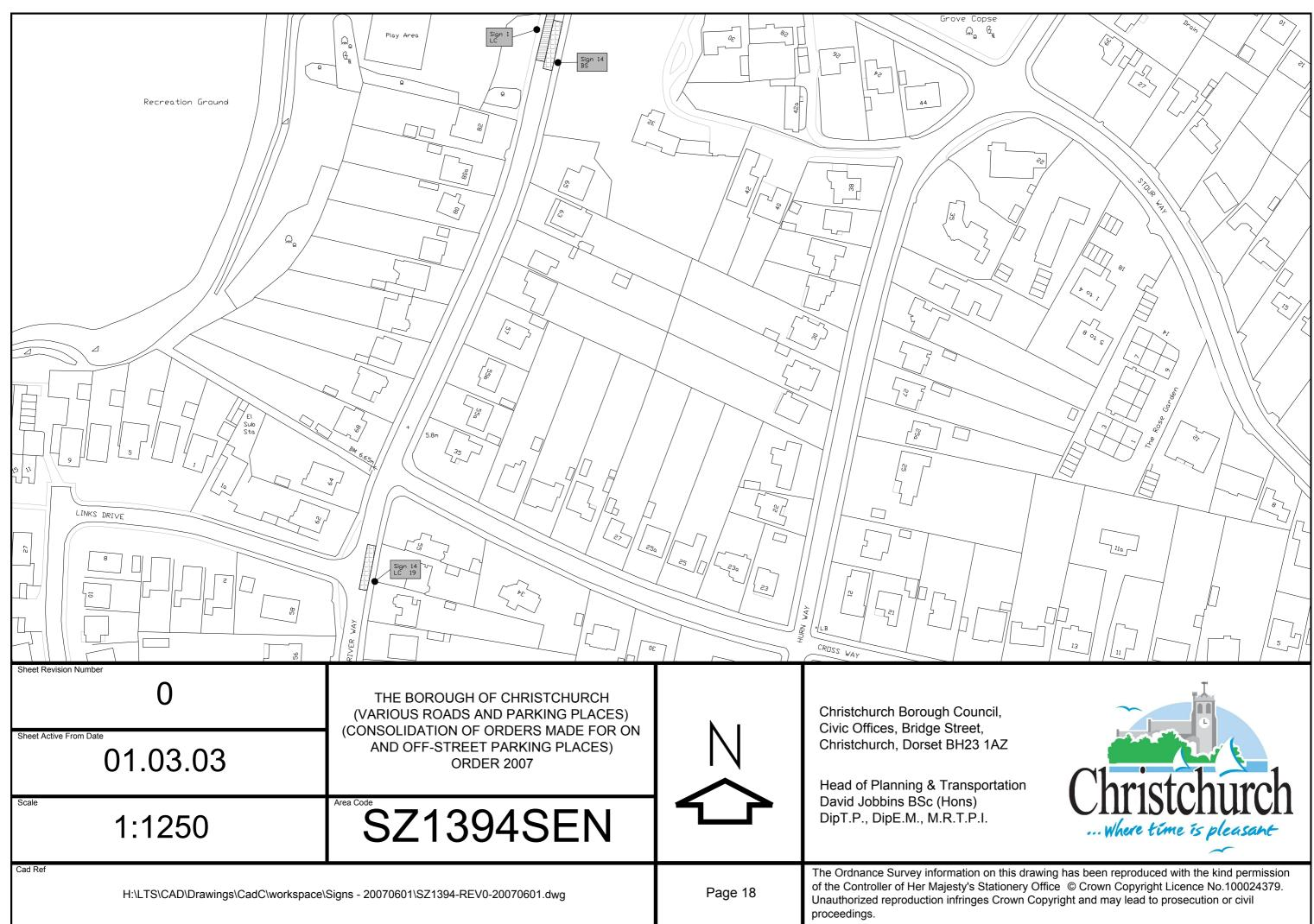


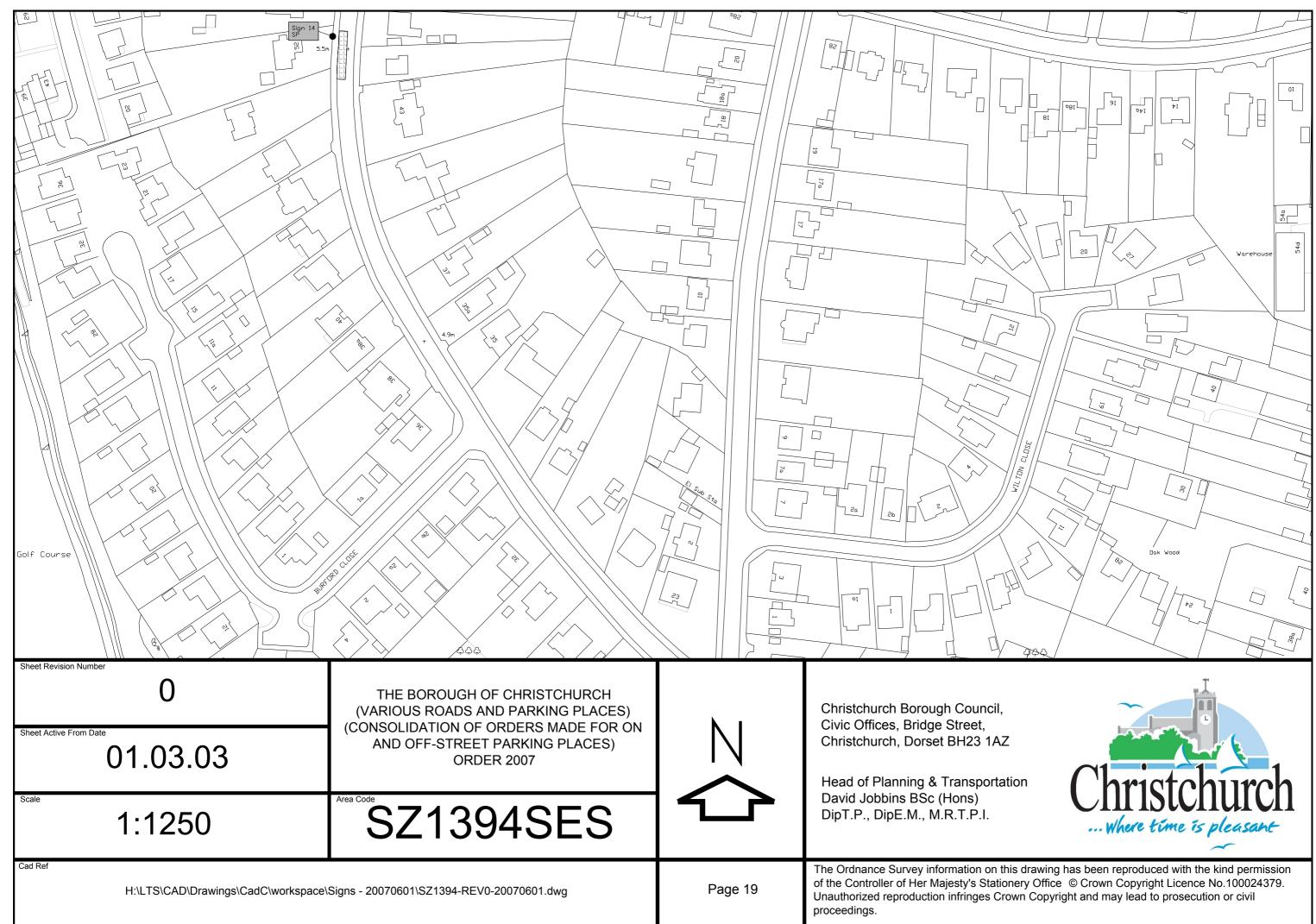
		MAX MAX	
Sheet Revision Number	THE BOROUGH OF CHRISTCHURCH (VARIOUS ROADS AND PARKING PLACES) (CONSOLIDATION OF ORDERS MADE FOR ON		Christchurch Borough Council, Civic Offices, Bridge Street,
Sheet Active From Date 01.03.03	AND OFF-STREET PARKING PLACES) ORDER 2007		Christchurch, Dorset BH23 1AZ Head of Planning & Transportation
Scale 1:1250	Area Code SZ1394NEN	$\checkmark \rightarrow$	David Jobbins BSc (Hons) DipT.P., DipE.M., M.R.T.P.I.
Cad Ref H:\LTS\CAD\Drawings\CadC\workspace	\Signs - 20070601\SZ1394-REV0-20070601.dwg	Page 16	The Ordnance Survey information on this of of the Controller of Her Majesty's Stationer Unauthorized reproduction infringes Crown proceedings.



is drawing has been reproduced with the kind permission nery Office © Crown Copyright Licence No.100024379. wwn Copyright and may lead to prosecution or civil







Sign 551 Sign 551 BH 6.97n Sign 551 Sign 551 Sign 551 Sign 551 Sign 551 Sign 551 Sign 551 Sign 551 Sign 551 Sign 57 6.4n	Ba Aa Aa Blackwater Firs		Be attilling attilli
Drain	Contraction of the second seco	JRELAND CLUSS	HILLSIDE DRIVE
Sheet Revision Number	THE BOROUGH OF CHRISTCHURCH (VARIOUS ROADS AND PARKING PLACES) (CONSOLIDATION OF ORDERS MADE FOR ON	K I	Christchurch Borough Council, Civic Offices, Bridge Street,
Sheet Active From Date 01.03.03	AND OFF-STREET PARKING PLACES) ORDER 2007		Christchurch, Dorset BH23 1AZ Head of Planning & Transportation
<sup>Scale</sup> 1:1250	Area Code SZ1395NEN		David Jobbins BSc (Hons) DipT.P., DipE.M., M.R.T.P.I.
Cad Ref H:\LTS\CAD\Drawings\CadC\workspace\	Signs - 20070601\SZ1395-REV0-20070601.dwg	Page 20	The Ordnance Survey information on this of the Controller of Her Majesty's Statione Unauthorized reproduction infringes Crow proceedings.

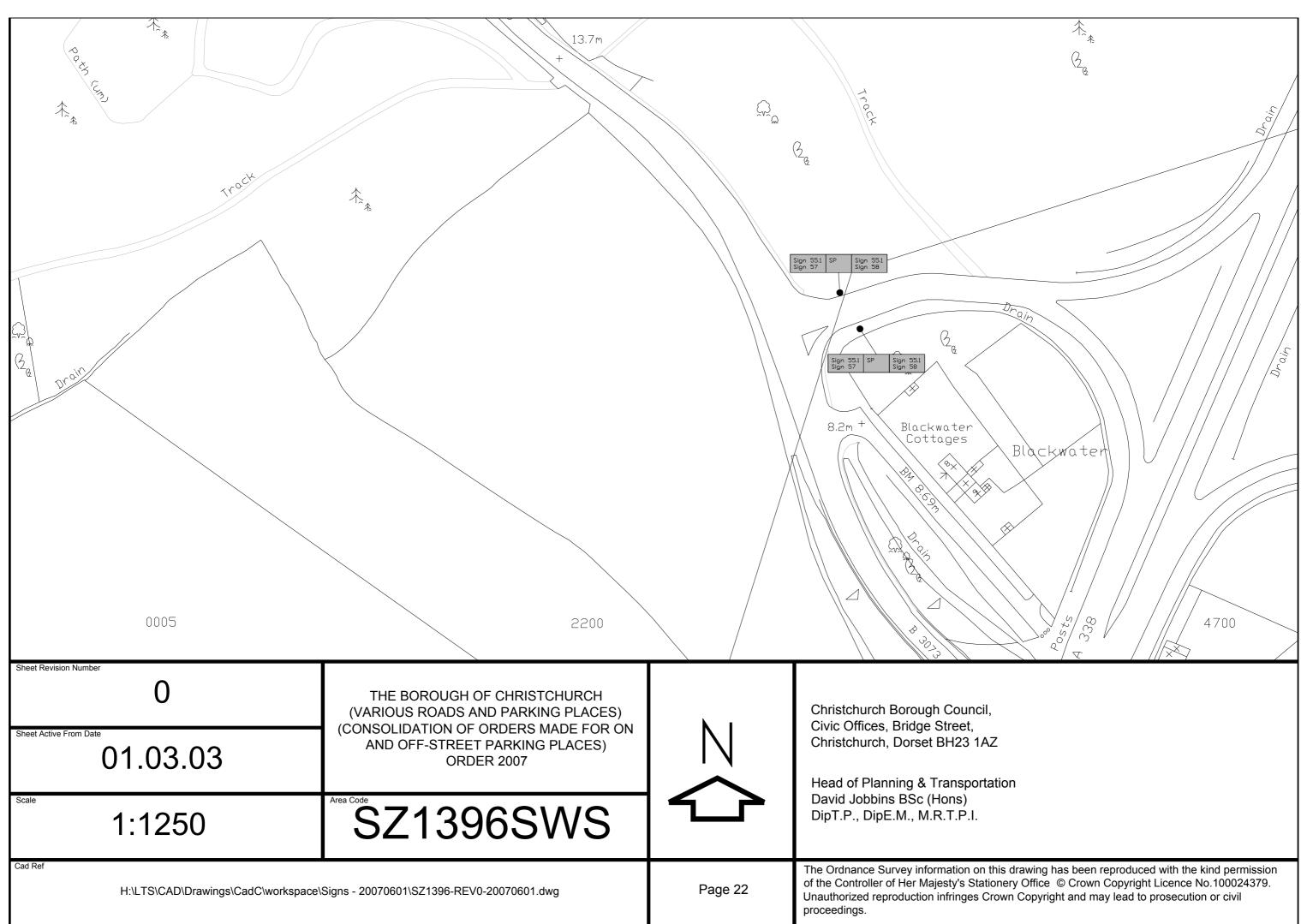


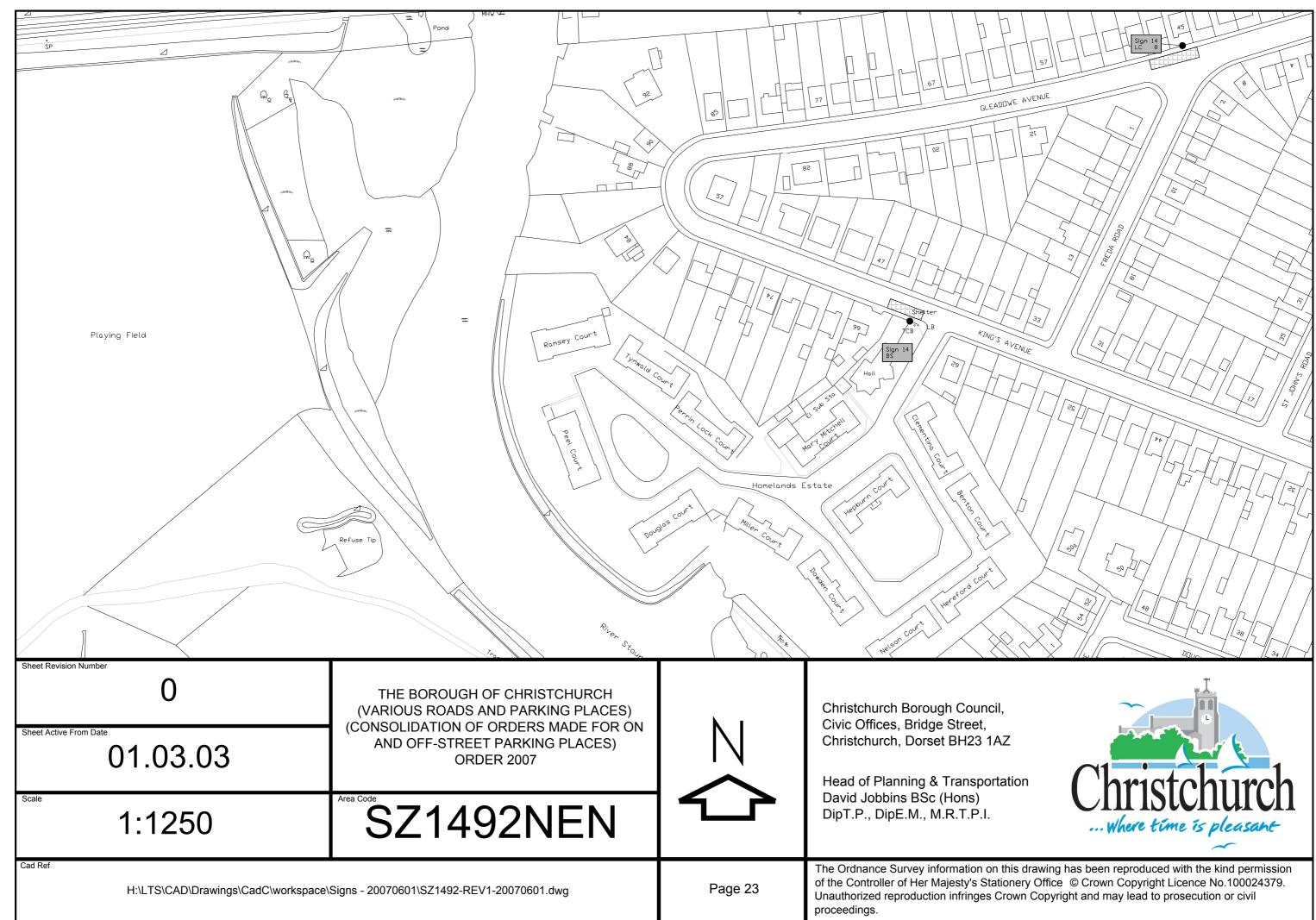
this drawing has been reproduced with the kind permission onery Office © Crown Copyright Licence No.100024379. rown Copyright and may lead to prosecution or civil

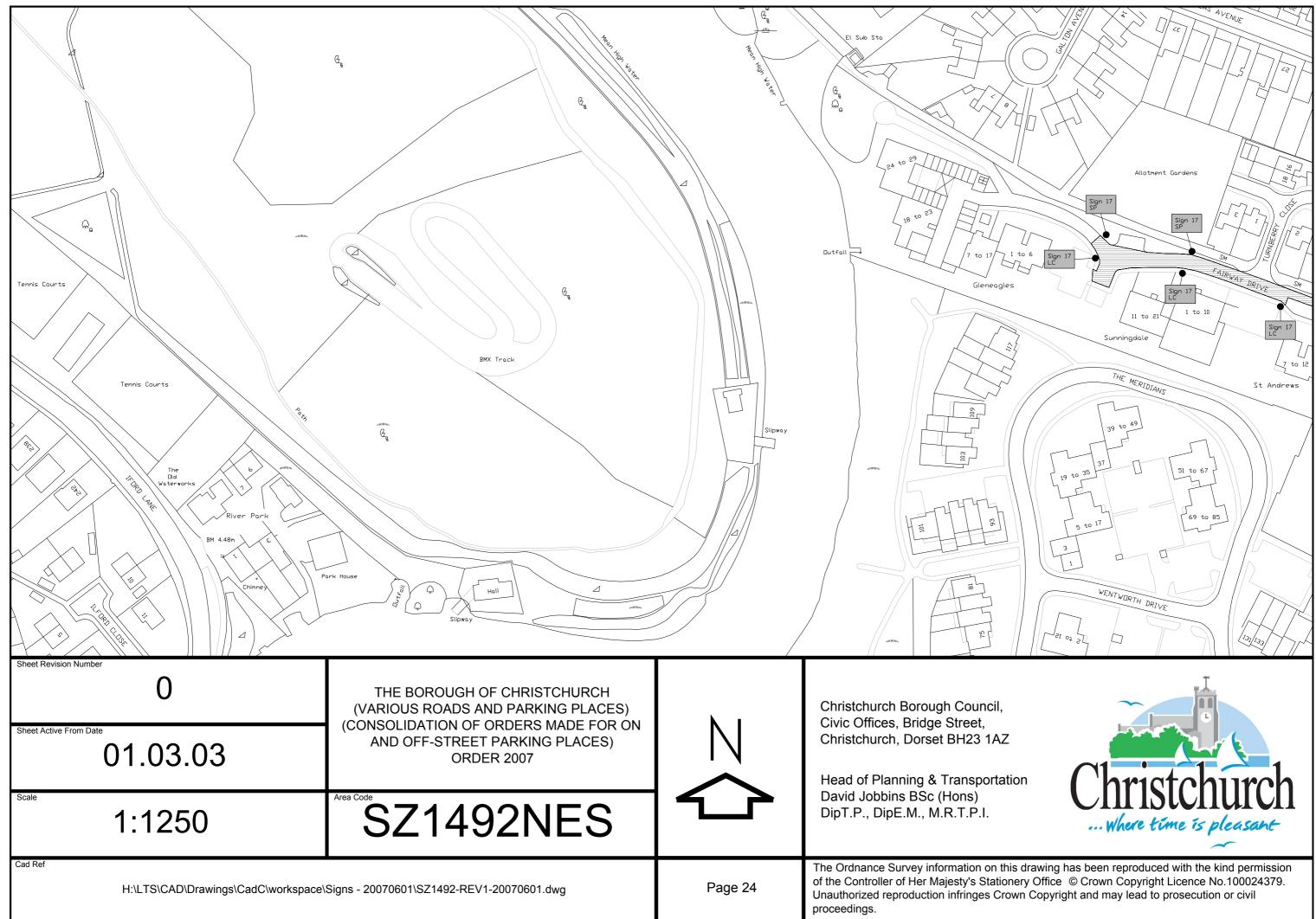
Colf Course			
Sheet Revision Number	THE BOROUGH OF CHRISTCHURCH (VARIOUS ROADS AND PARKING PLACES)		Christchurch Borough Council,
Sheet Active From Date 01.03.03	(CONSOLIDATION OF ORDERS MADE FOR ON AND OFF-STREET PARKING PLACES) ORDER 2007	N	Civic Offices, Bridge Street, Christchurch, Dorset BH23 1AZ Head of Planning & Transportat
<sup>Scale</sup> 1:1250	Area Code SZ1395SES		David Jobbins BSc (Hons) DipT.P., DipE.M., M.R.T.P.I.
Cad Ref H:\LTS\CAD\Drawings\CadC\workspace\	Signs - 20070601\SZ1395-REV0-20070601.dwg	Page 21	The Ordnance Survey information on th of the Controller of Her Majesty's Station Unauthorized reproduction infringes Cro proceedings.

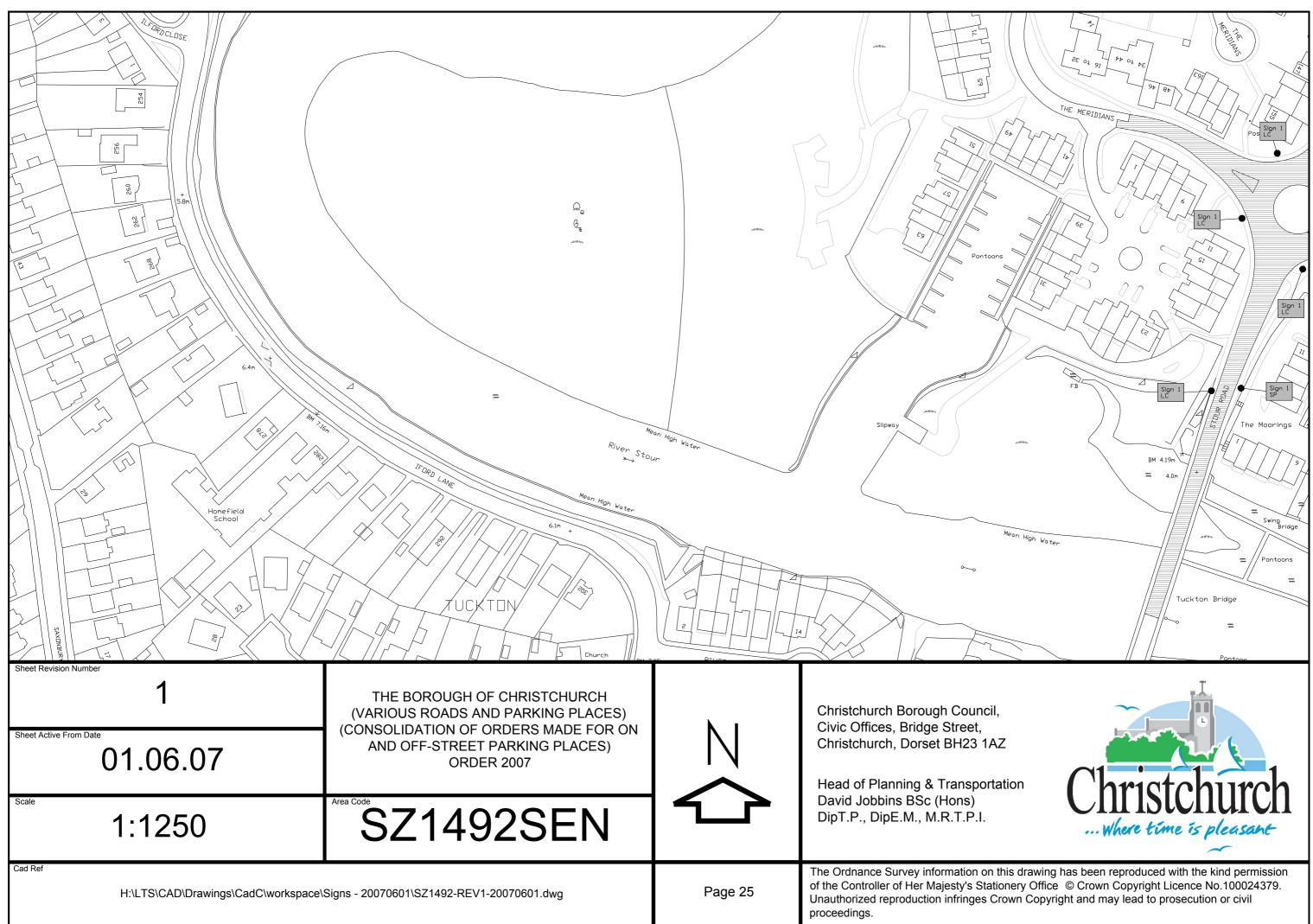


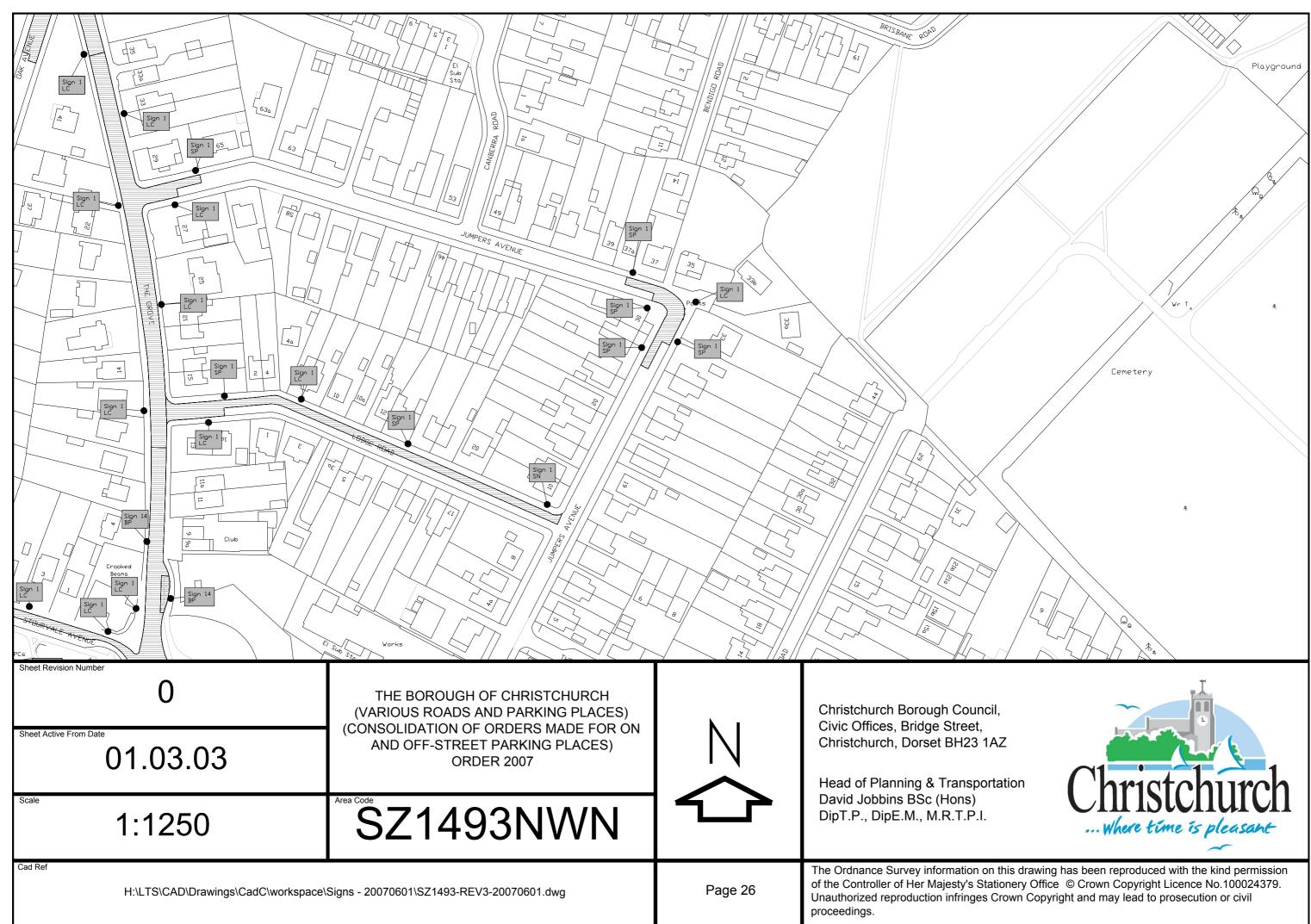
nis drawing has been reproduced with the kind permission onery Office © Crown Copyright Licence No.100024379. own Copyright and may lead to prosecution or civil

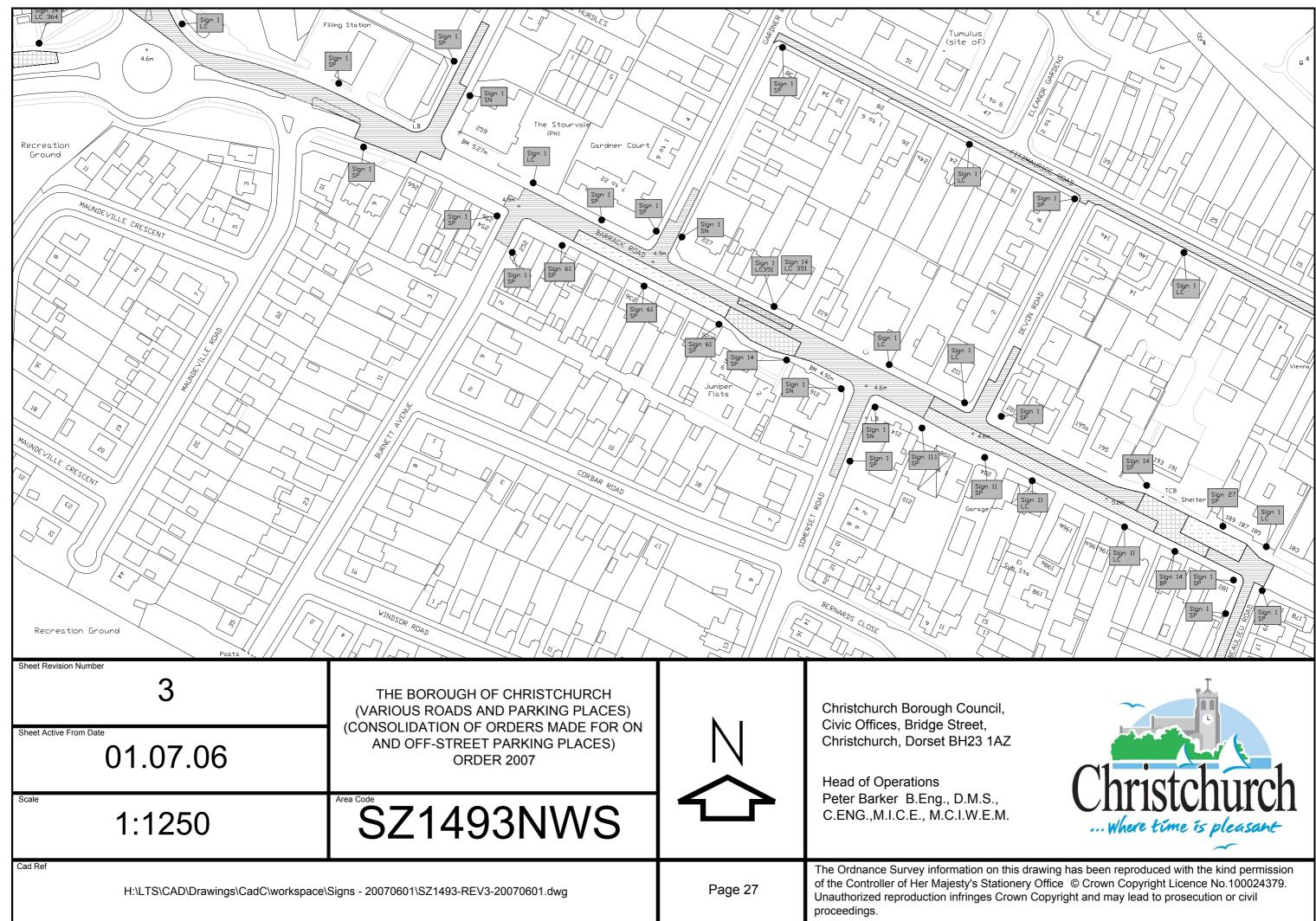


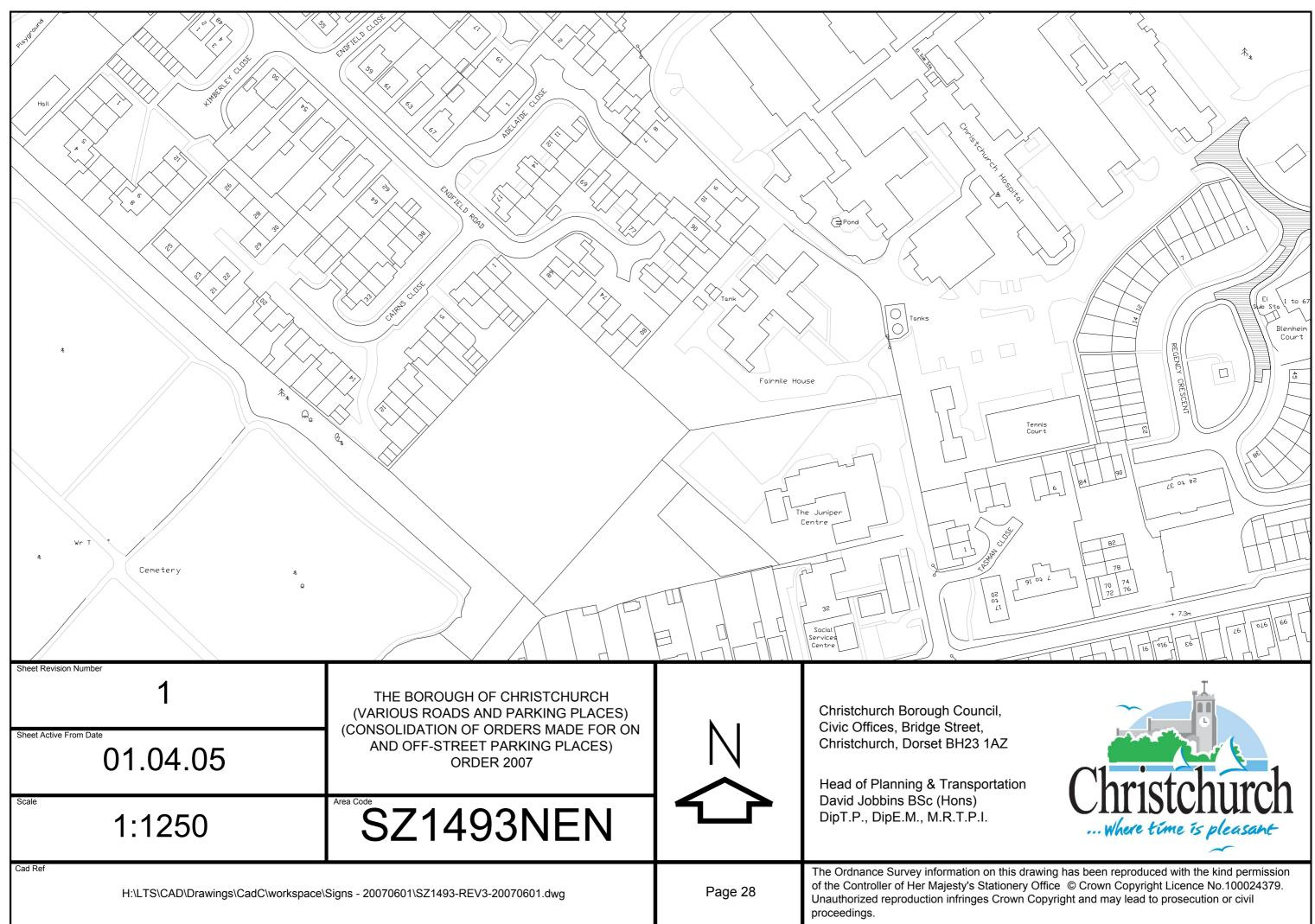








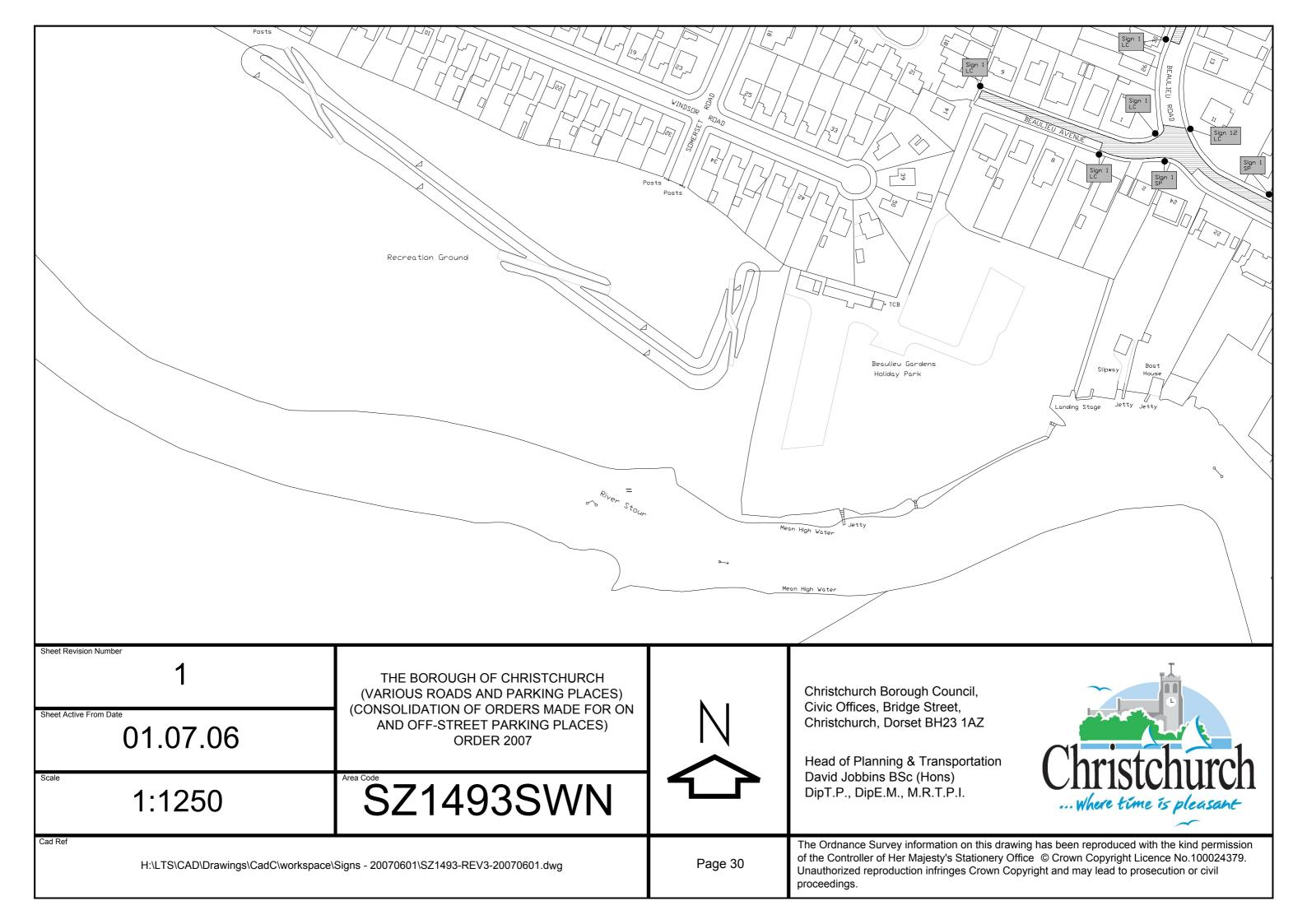


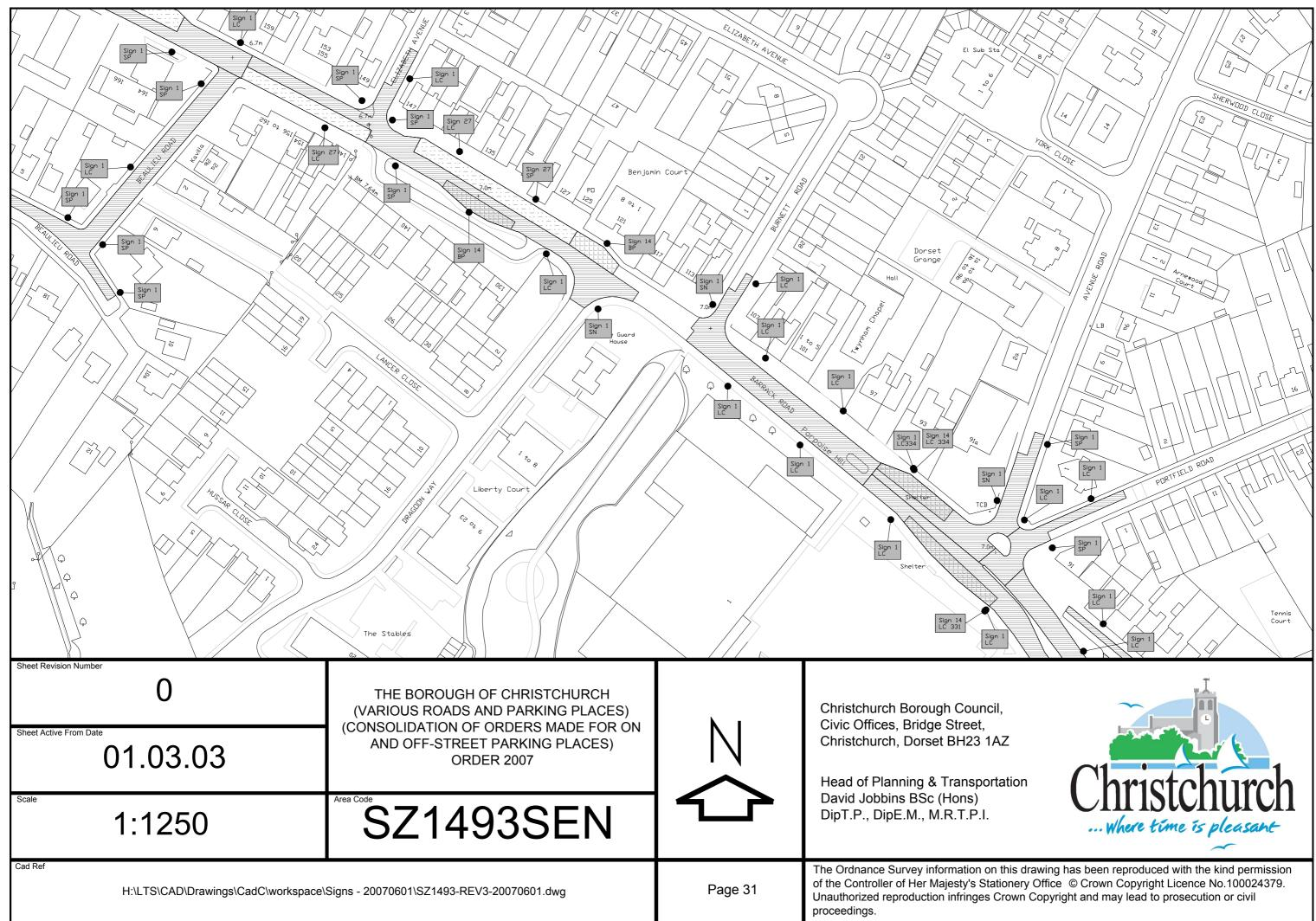


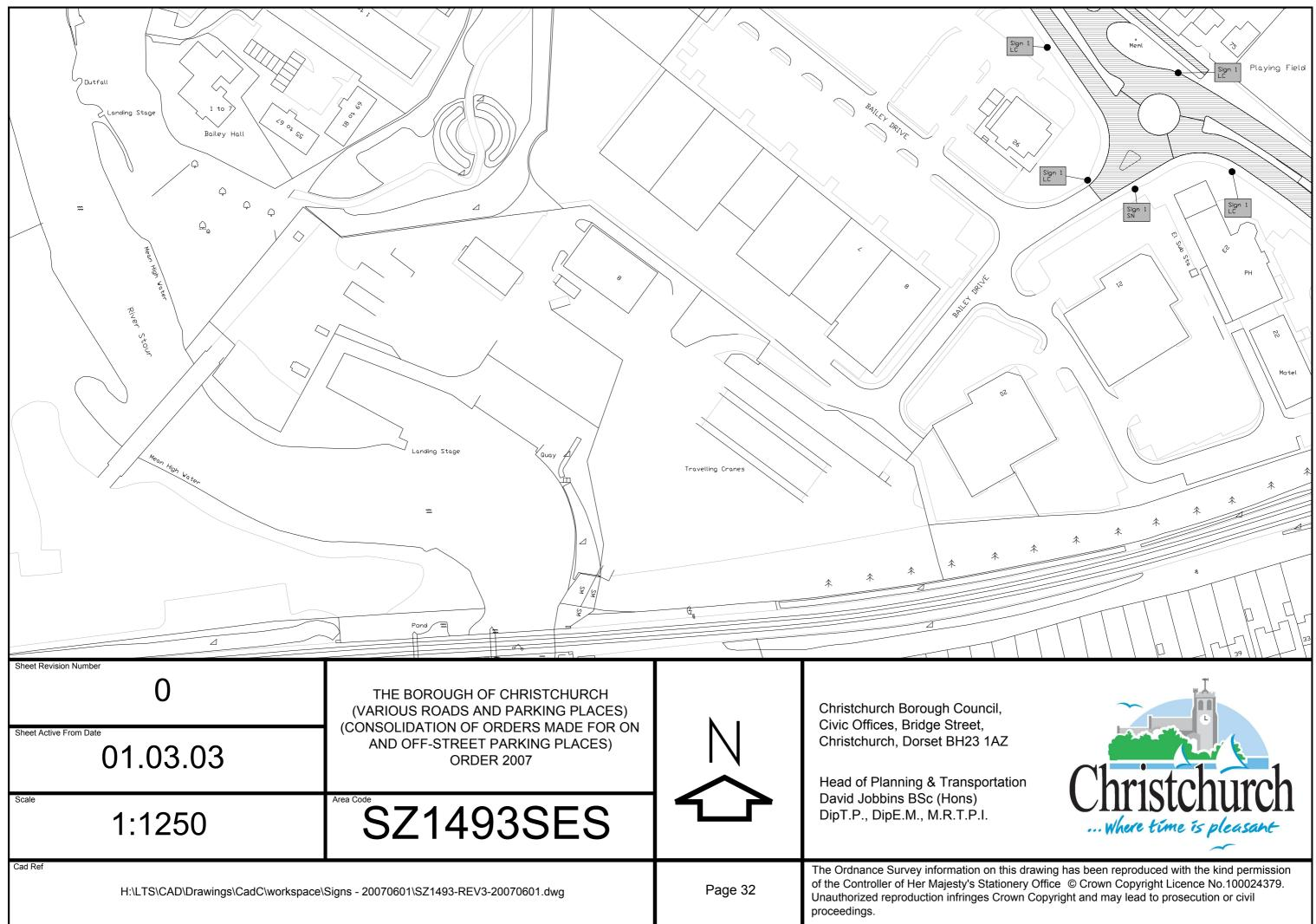
A Dapel A Da	Sign 1 Sign 1	1 to 4 22 JUMPERS RUAD 4 4 4 4 4 4 4 4 4 4 4 4 4	
Igr     Sign 1       70n     Igr       10n     Igr	LIZABETH AVENUE 30 12 30 12 50 10 12 50 10 10 10 10 10 10 10 10 10 1		
Sheet Revision Number	THE BOROUGH OF CHRISTCHURCH (VARIOUS ROADS AND PARKING PLACES) (CONSOLIDATION OF ORDERS MADE FOR ON		Christchurch Borough Council, Civic Offices, Bridge Street,
Sheet Active From Date 01.03.03	AND OFF-STREET PARKING PLACES) ORDER 2007		Christchurch, Dorset BH23 1AZ Head of Planning & Transportation
<sup>Scale</sup> 1:1250	Area Code SZ1493NES		David Jobbins BSc (Hons) DipT.P., DipE.M., M.R.T.P.I.
Cad Ref H:\LTS\CAD\Drawings\CadC\workspace\	Signs - 20070601\SZ1493-REV3-20070601.dwg	Page 29	The Ordnance Survey information on this of the Controller of Her Majesty's Statione Unauthorized reproduction infringes Crow proceedings.



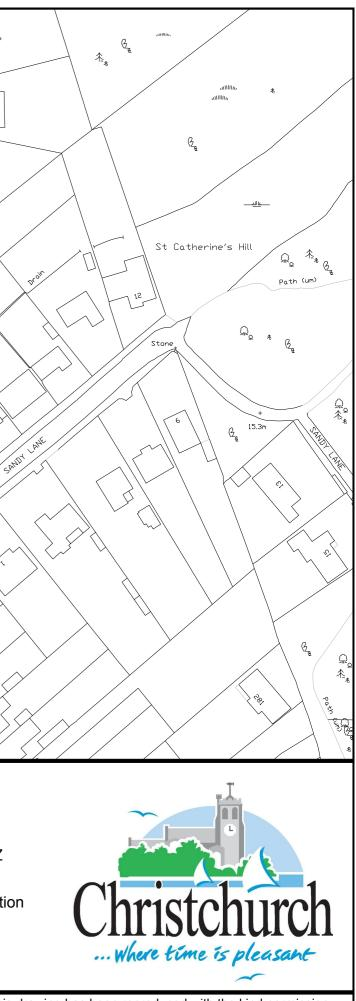
this drawing has been reproduced with the kind permission onery Office © Crown Copyright Licence No.100024379. rown Copyright and may lead to prosecution or civil



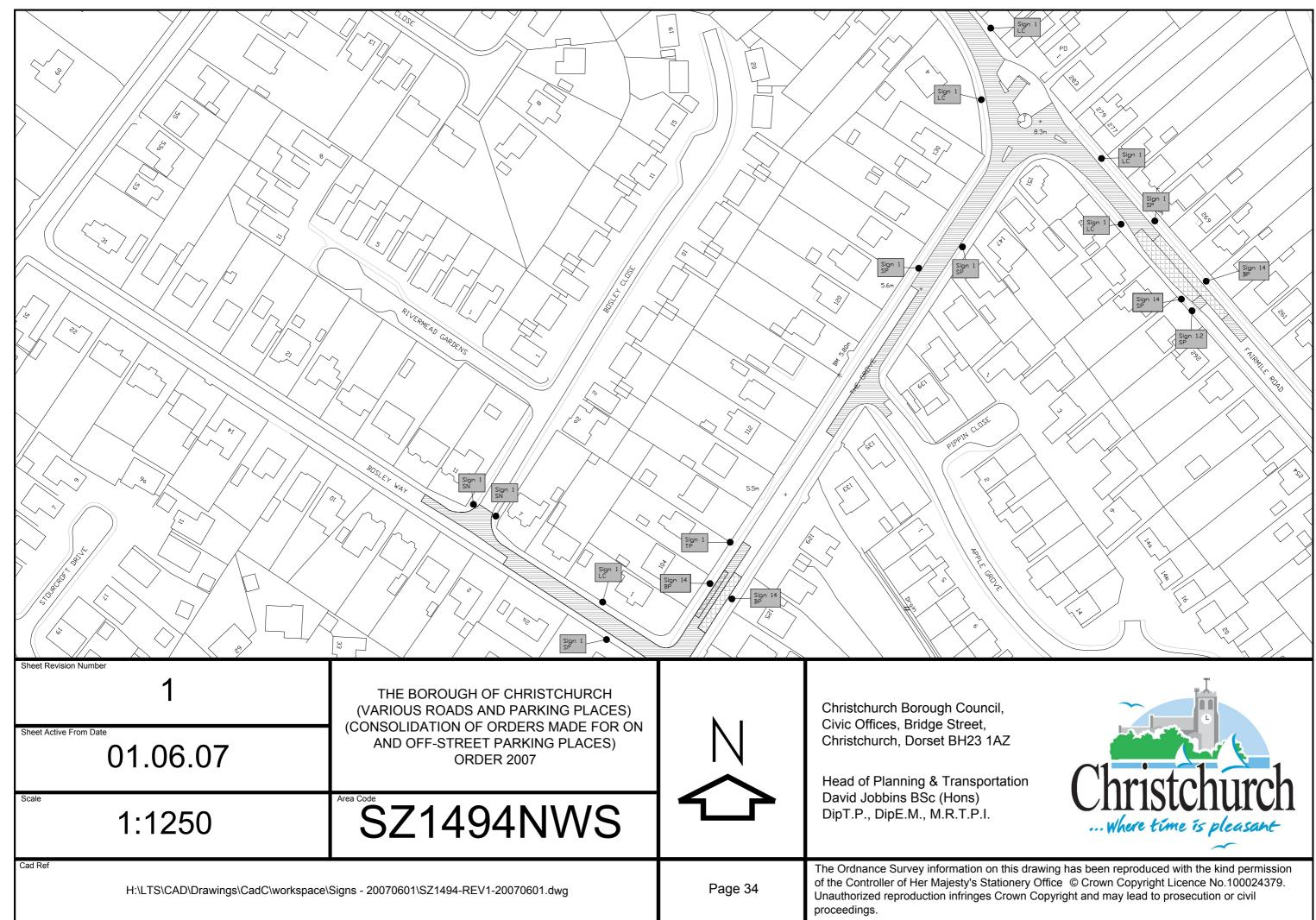


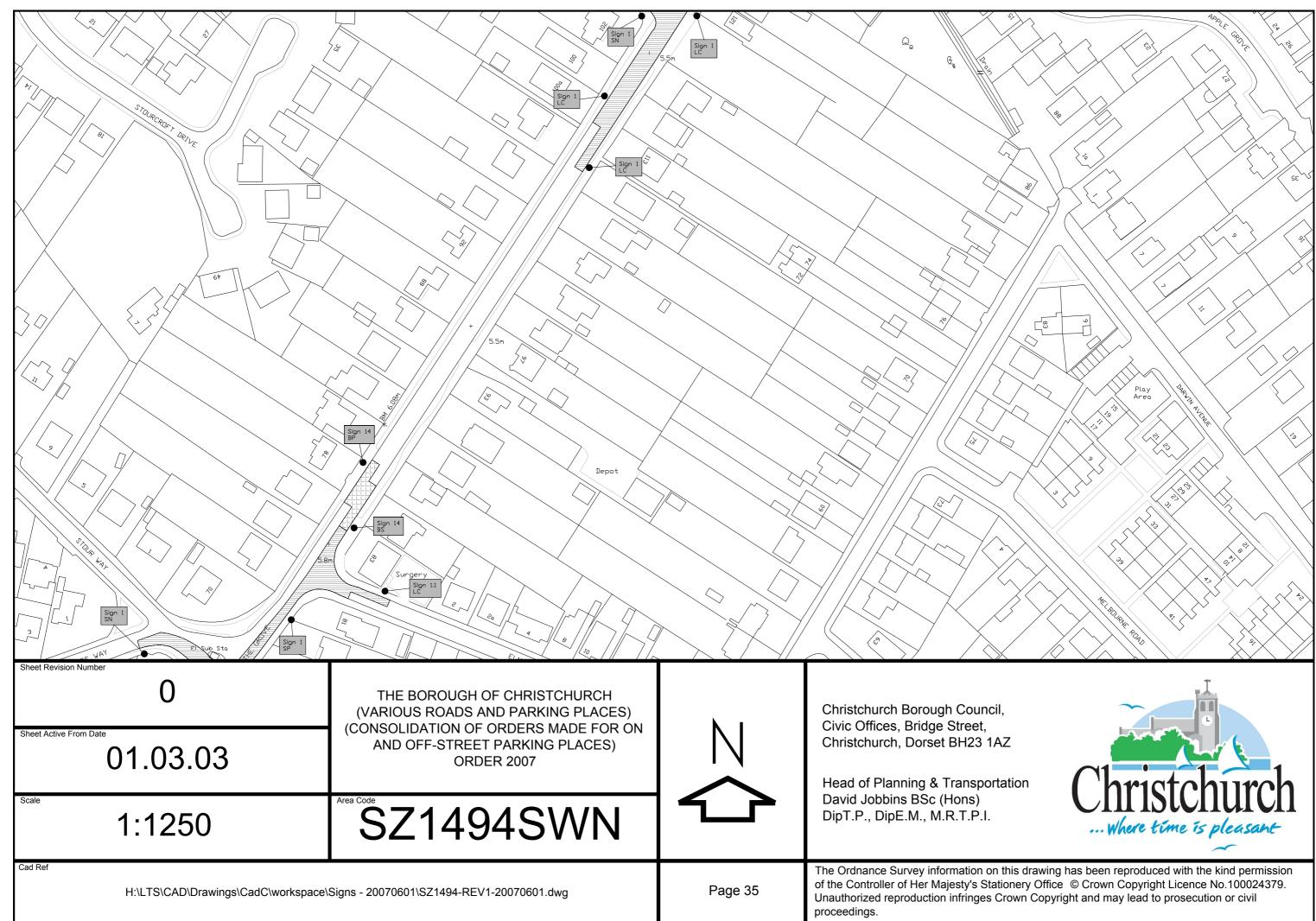


OLD BARN RD	92 + + 7.3n 22 8 8 92		
			HUSDE BRUE
	Sign 14		
		BM 6.89m	Sign 1 Sign 1 Si
Sheet Revision Number			Sign 1
0	THE BOROUGH OF CHRISTCHURCH (VARIOUS ROADS AND PARKING PLACES) (CONSOLIDATION OF ORDERS MADE FOR ON		Christchurch Borough Council, Civic Offices, Bridge Street,
Sheet Active From Date 01.03.03	AND OFF-STREET PARKING PLACES) ORDER 2007		Christchurch, Dorset BH23 1AZ Head of Planning & Transportation
Scale 1:1250	Area Code SZ1494NWN		David Jobbins BSc (Hons) DipT.P., DipE.M., M.R.T.P.I.
Cad Ref H:\LTS\CAD\Drawings\CadC\workspace\	Signs - 20070601\SZ1494-REV1-20070601.dwg	Page 33	The Ordnance Survey information on this of of the Controller of Her Majesty's Stationer Unauthorized reproduction infringes Crown proceedings.



nis drawing has been reproduced with the kind permission onery Office © Crown Copyright Licence No.100024379. own Copyright and may lead to prosecution or civil

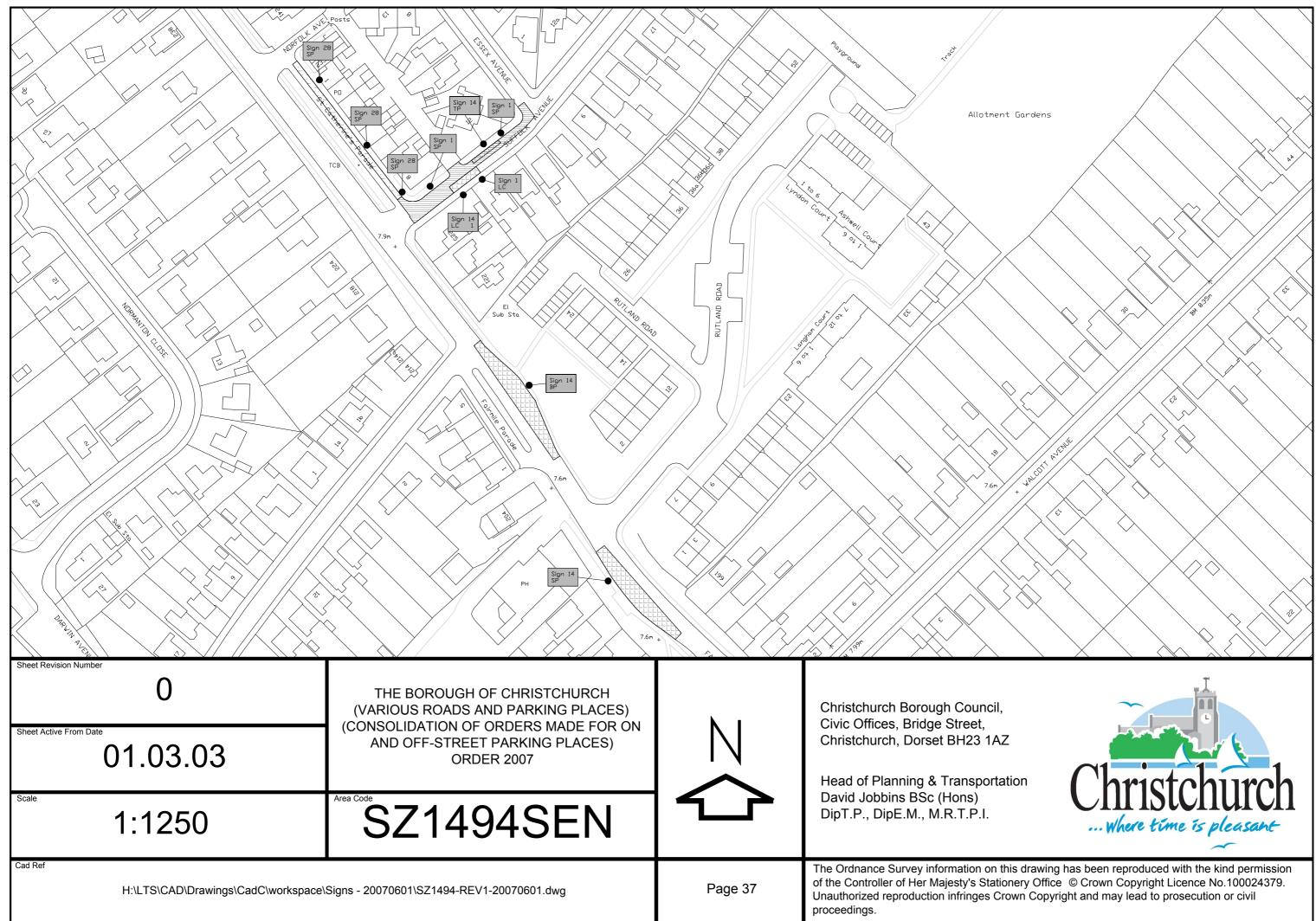




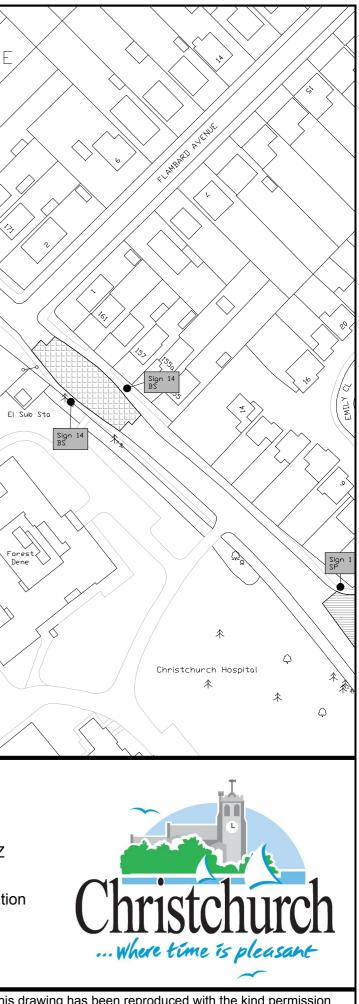
Sheet Revision Number			
0 Sheet Active From Date 01.03.03	THE BOROUGH OF CHRISTCHURCH (VARIOUS ROADS AND PARKING PLACES) (CONSOLIDATION OF ORDERS MADE FOR ON AND OFF-STREET PARKING PLACES) ORDER 2007	Ν	Christchurch Borough Council, Civic Offices, Bridge Street, Christchurch, Dorset BH23 1AZ
	Area Code SZ1494SWS		Head of Planning & Transportatio David Jobbins BSc (Hons) DipT.P., DipE.M., M.R.T.P.I.
Cad Ref H:\LTS\CAD\Drawings\CadC\workspace\	Signs - 20070601\SZ1494-REV1-20070601.dwg	Page 36	The Ordnance Survey information on this of the Controller of Her Majesty's Statione Unauthorized reproduction infringes Crown proceedings.



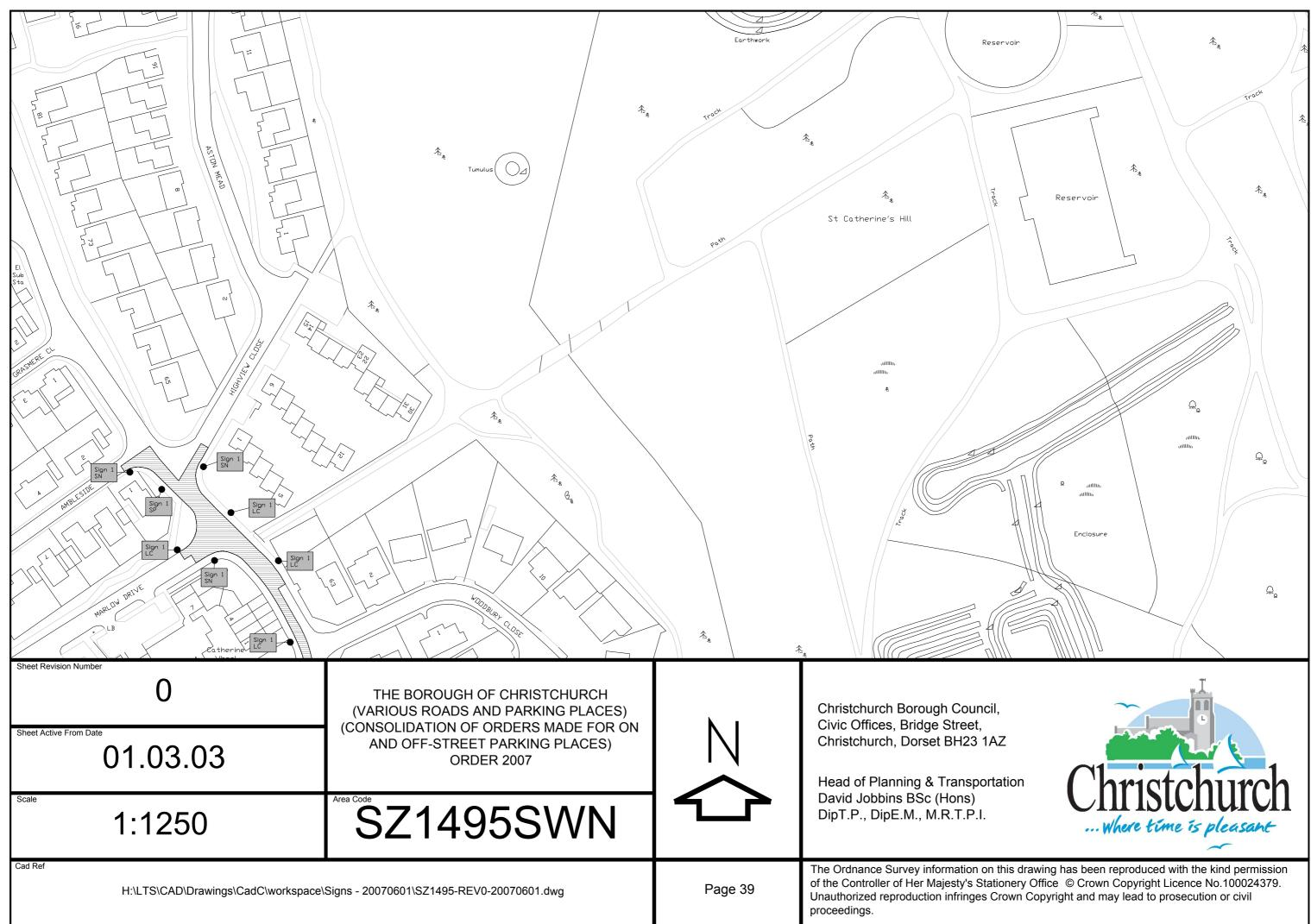
nis drawing has been reproduced with the kind permission onery Office © Crown Copyright Licence No.100024379. own Copyright and may lead to prosecution or civil



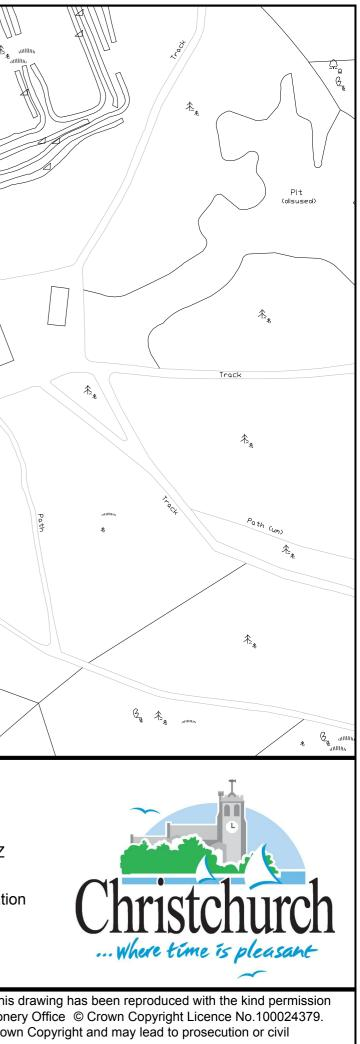
		"Hulle Adaption of the second	LB FAIRMILE
			637 7.3n +
			The Howard Social Centre
Playground			
Sheet Revision Number O Sheet Active From Date	THE BOROUGH OF CHRISTCHURCH (VARIOUS ROADS AND PARKING PLACES) (CONSOLIDATION OF ORDERS MADE FOR ON	N I	Christchurch Borough Council, Civic Offices, Bridge Street,
01.03.03	AND OFF-STREET PARKING PLACES) ORDER 2007		Christchurch, Dorset BH23 1AZ Head of Planning & Transportatio
Scale 1:1250	Area Code SZ1494SES		David Jobbins BSc (Hons) DipT.P., DipE.M., M.R.T.P.I.
Cad Ref H:\LTS\CAD\Drawings\CadC\workspace\S	Signs - 20070601\SZ1494-REV1-20070601.dwg	Page 38	The Ordnance Survey information on this of the Controller of Her Majesty's Statione Unauthorized reproduction infringes Crow proceedings.

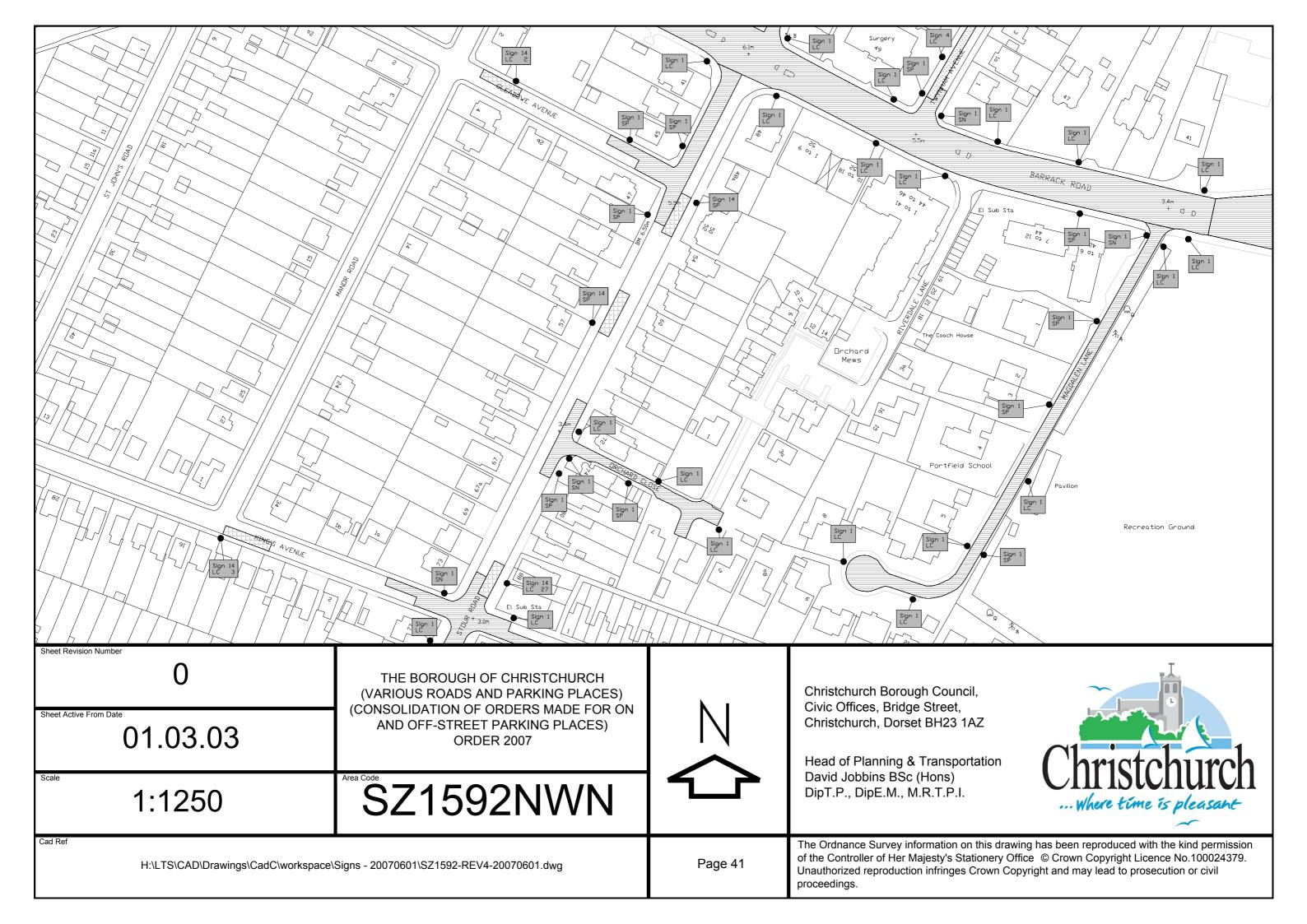


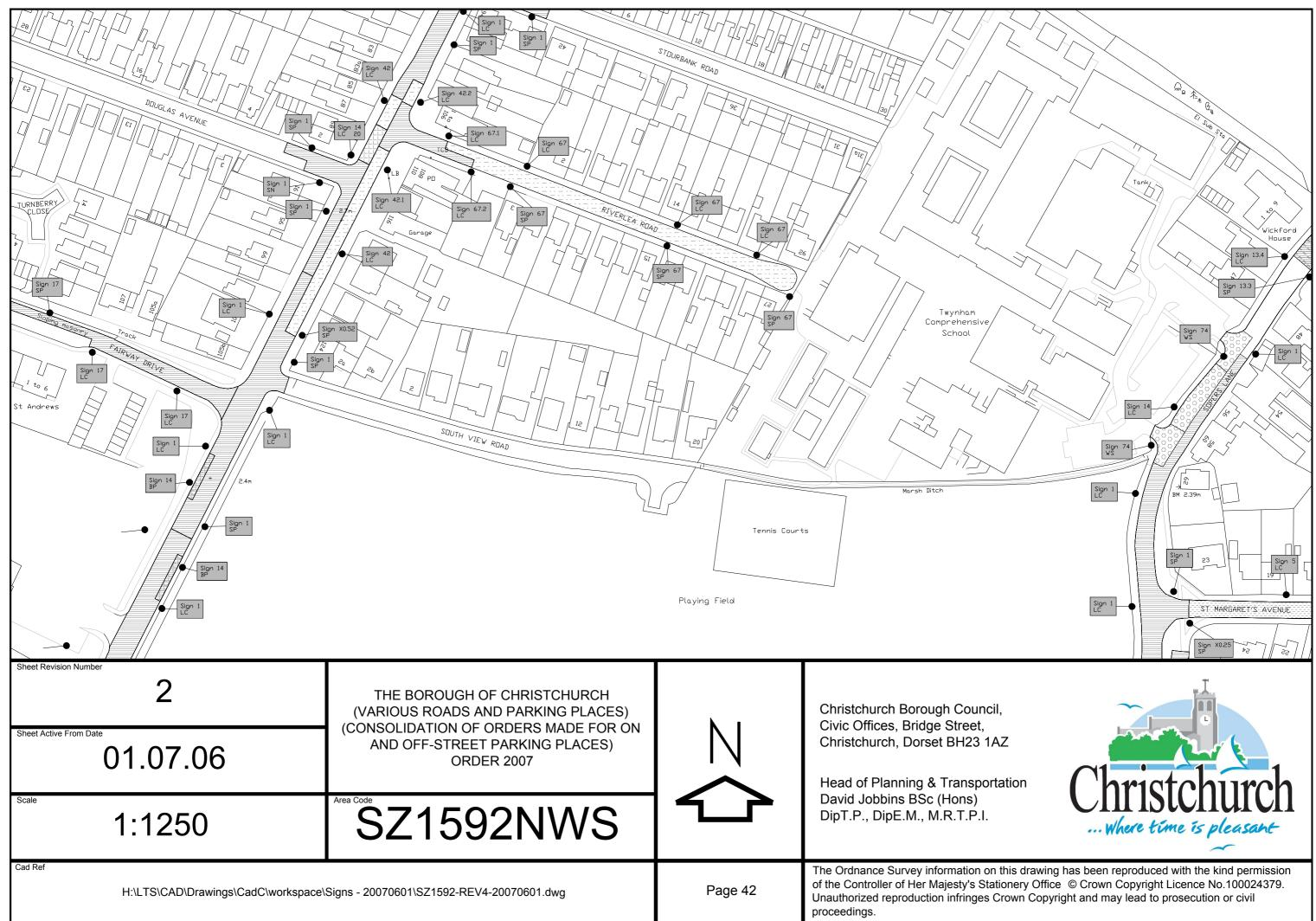
his drawing has been reproduced with the kind permission onery Office © Crown Copyright Licence No.100024379. rown Copyright and may lead to prosecution or civil

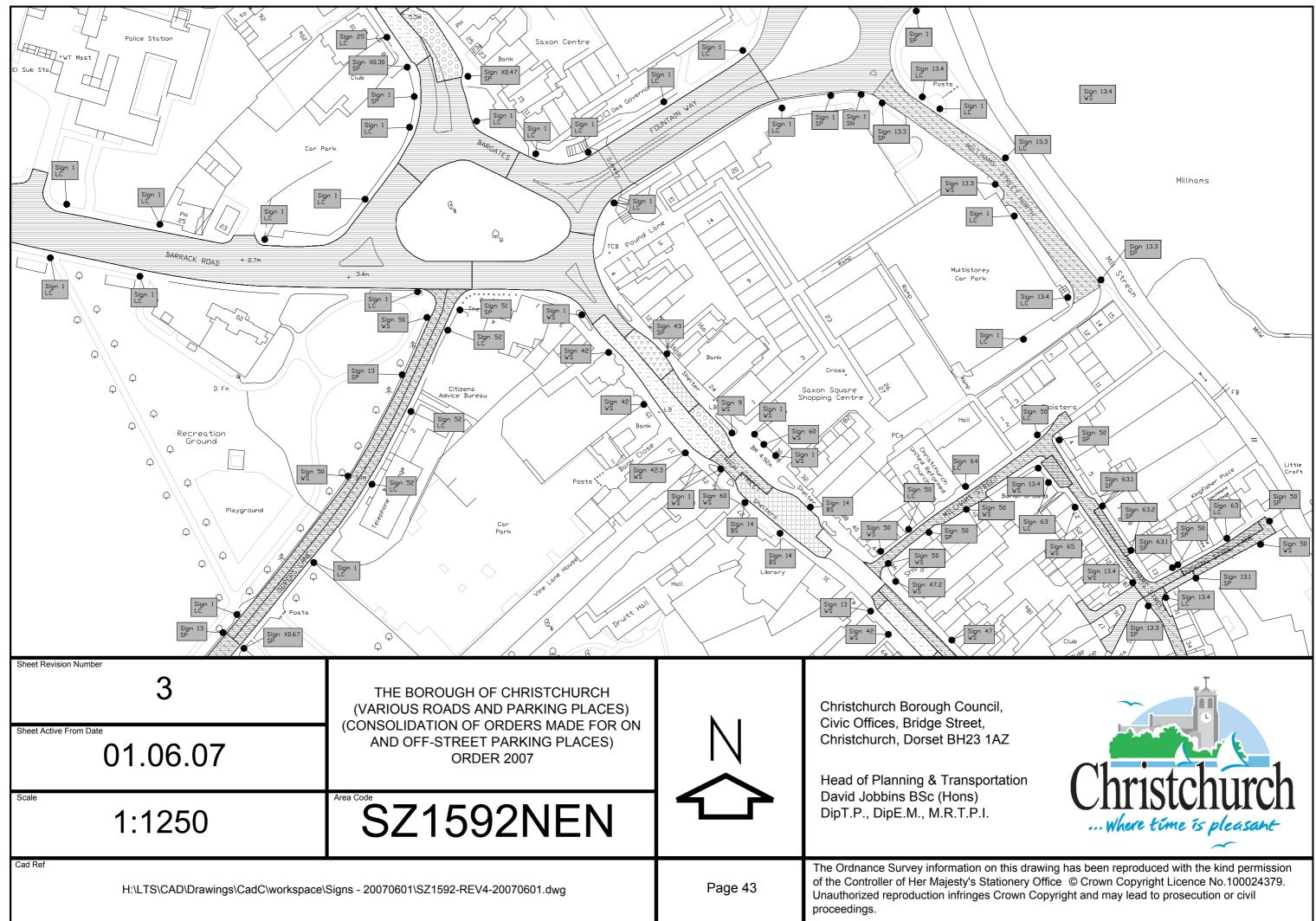


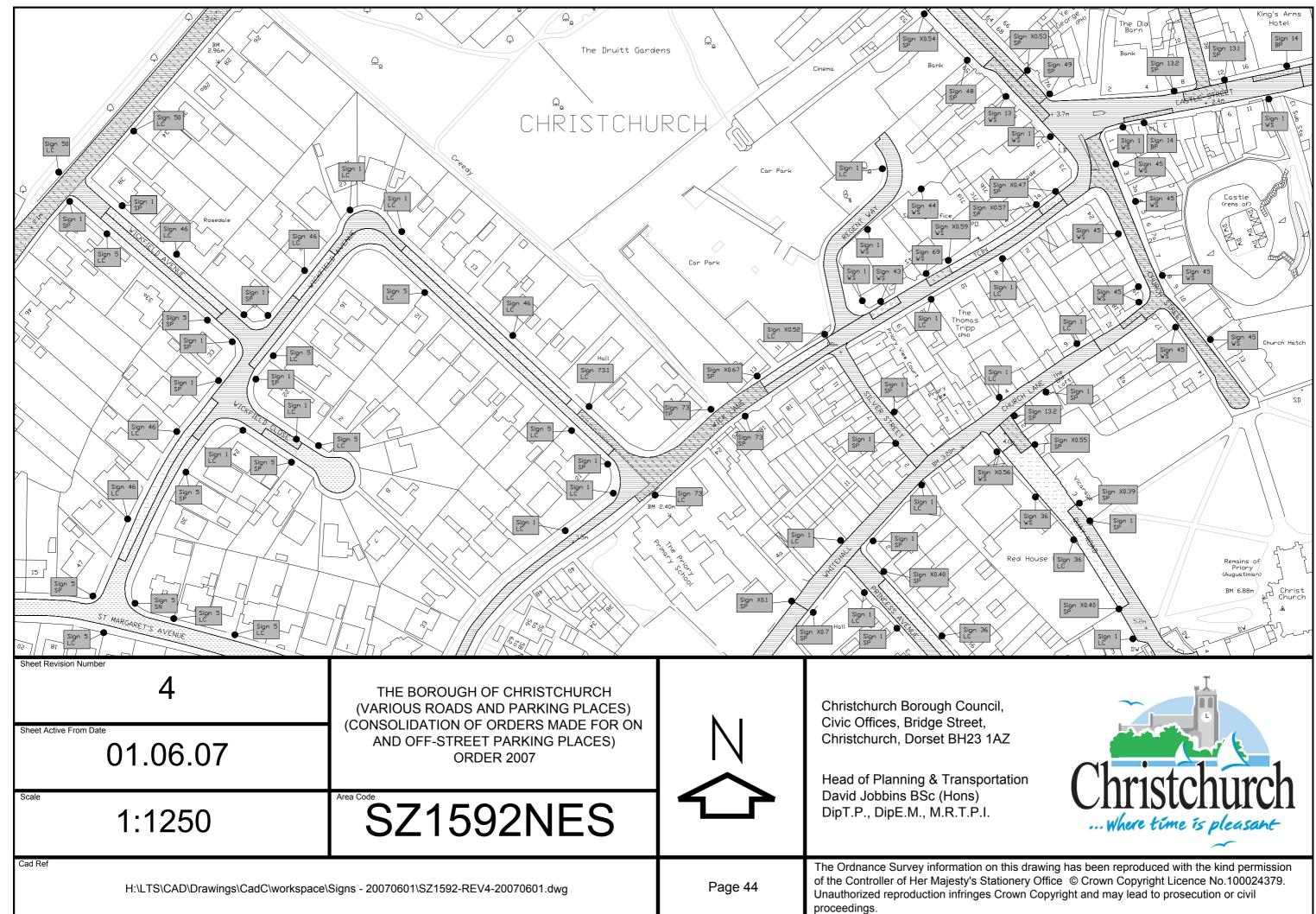
3     1       1     0       1     0       2     3       3     0       1     0       2     3       3     0       1     0       2     3       3     0       1     0       2     3       3     0       1     0       2     3       3     0       3     0       1     0       2     3       3     0       3     0       4     0       4     0       5     0       5     0       5     0       5     0       5     0       5     0       6     0       7     0       6     0       7     0       6     0       7     0       7     0       7     0       8     0       8     0       9     0       9     0       9     0       9     0       9     0       9 <th></th> <th></th>		
Sub Sta Sub Sta Spr 14 Spr 14		Autility Turnulus Turnul
HILLSTIPE DRIVE		

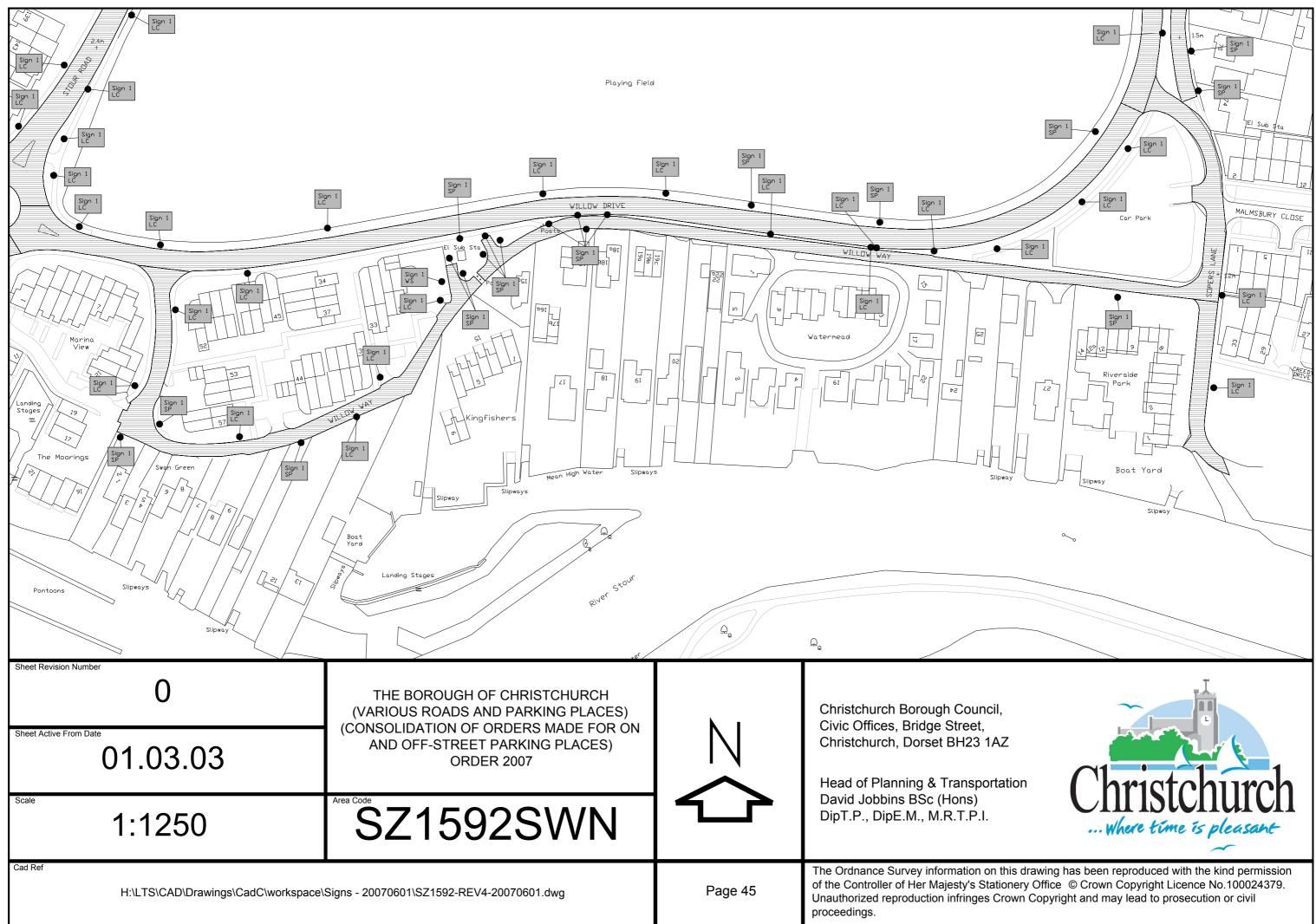


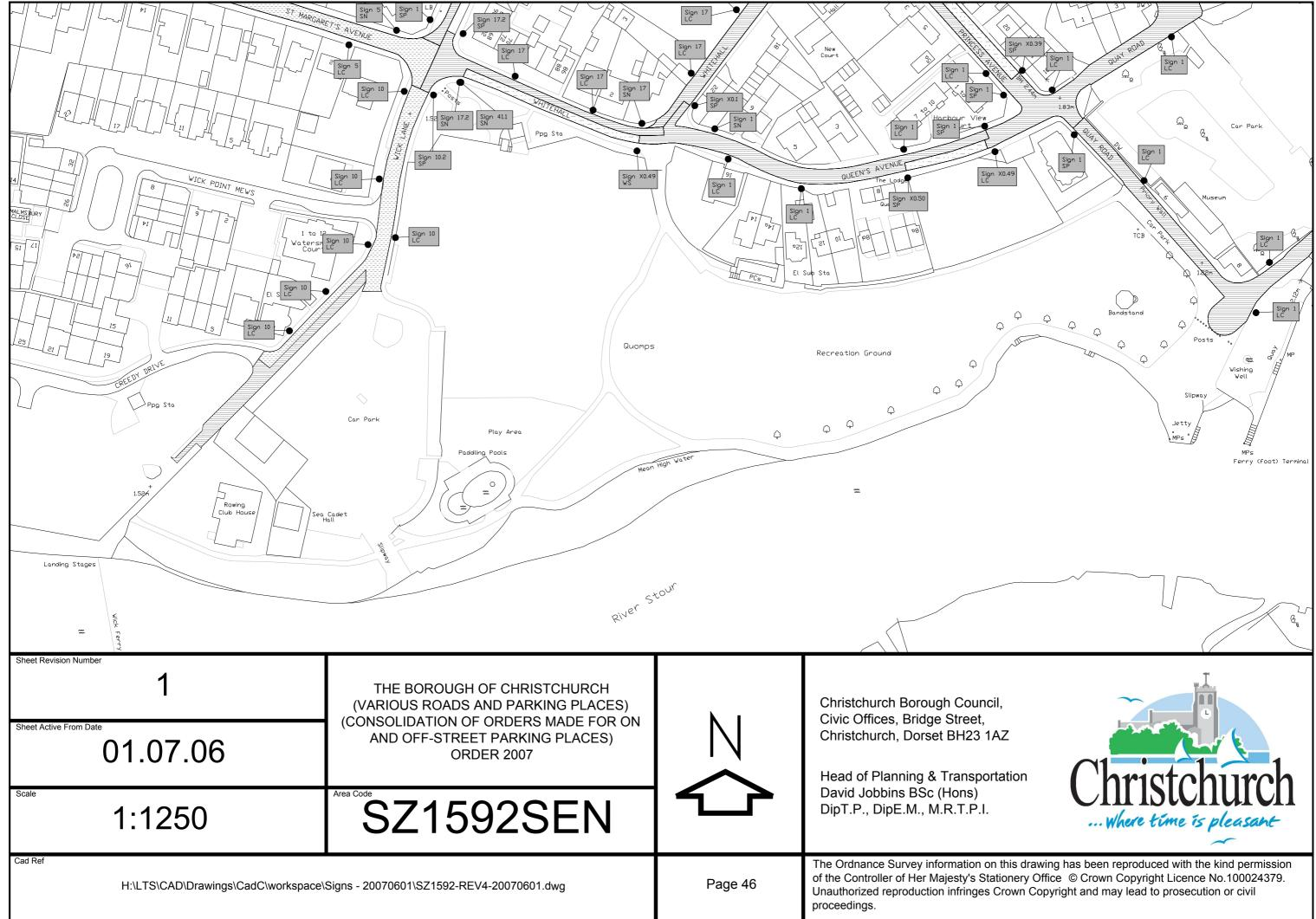


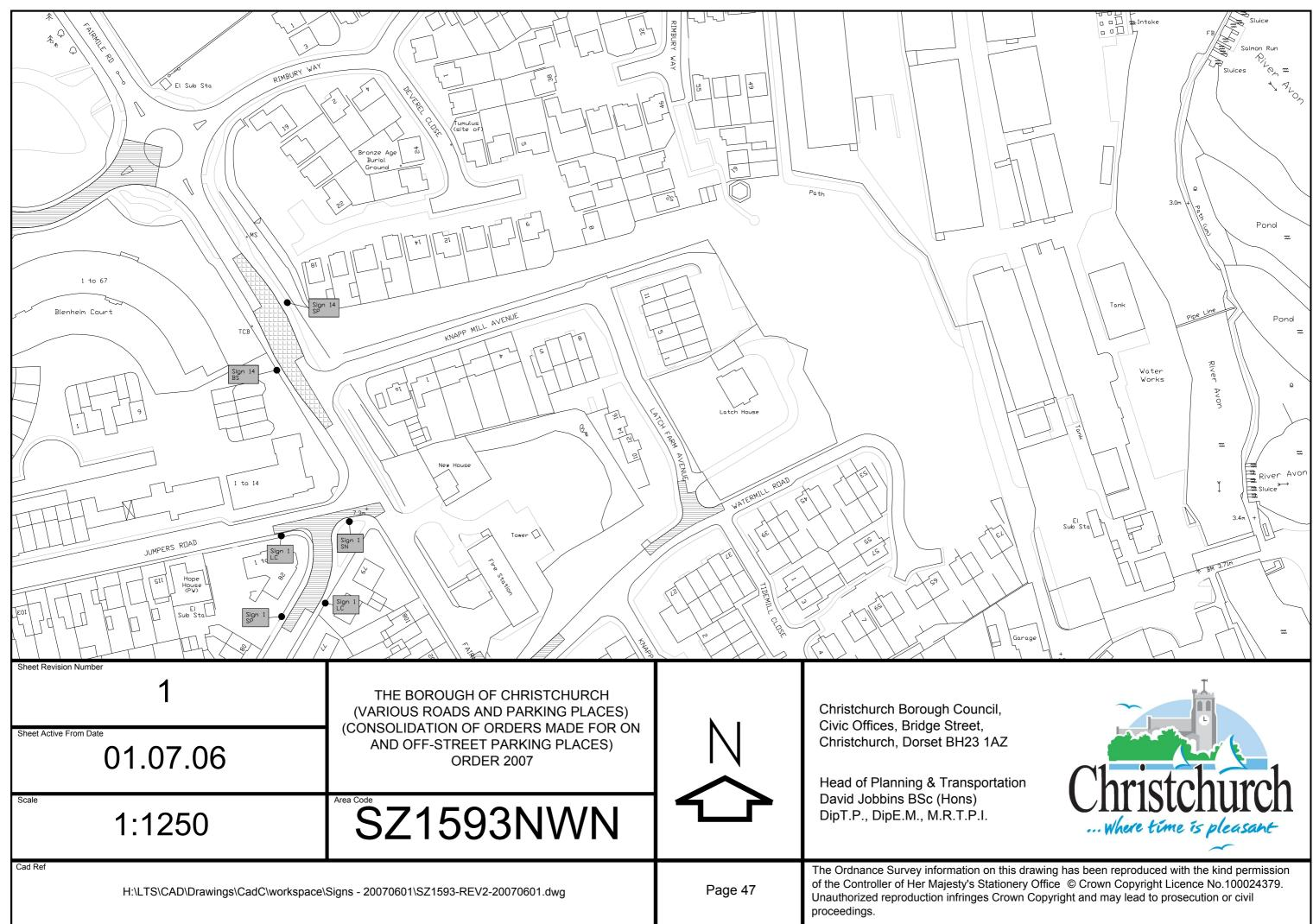


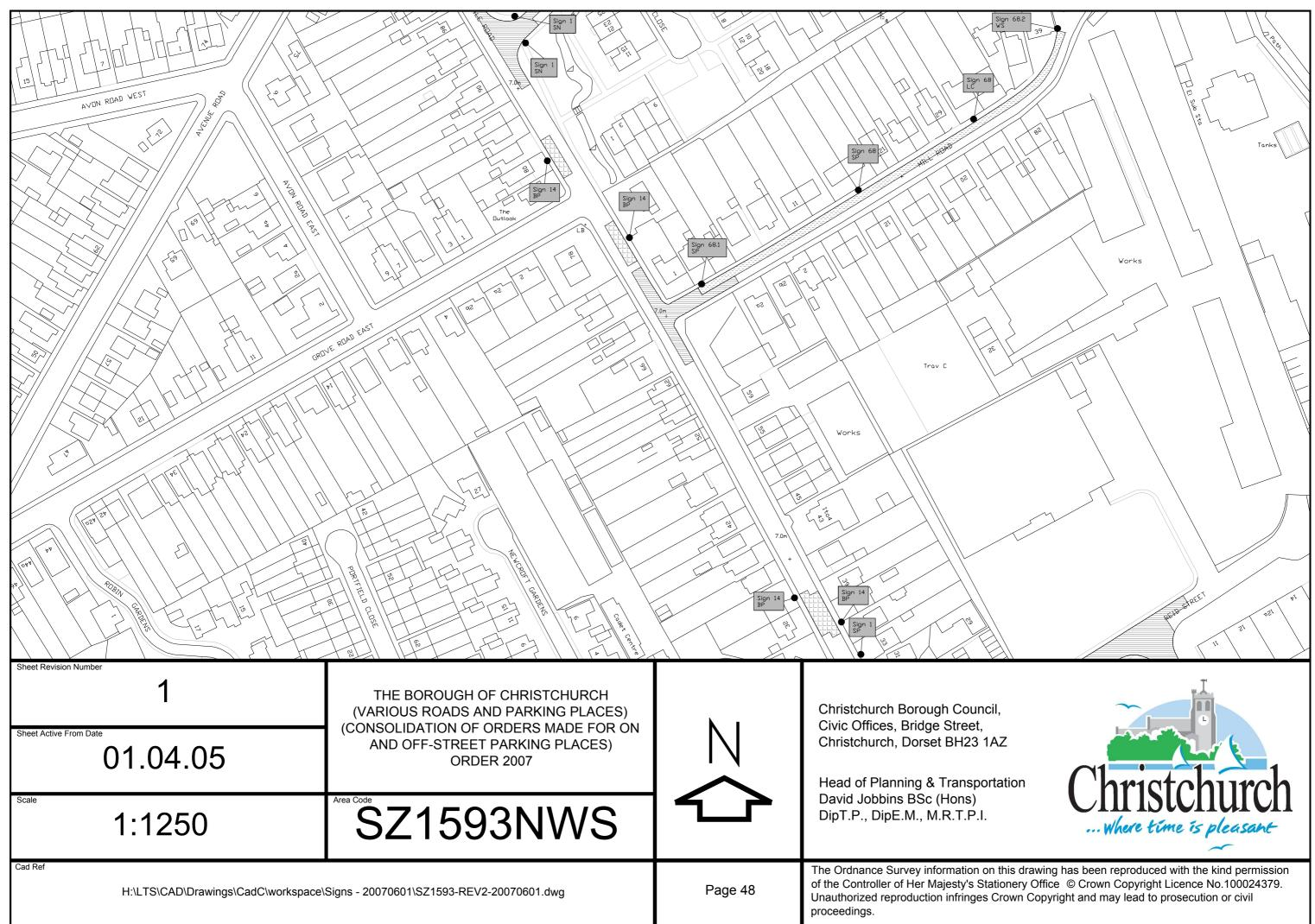


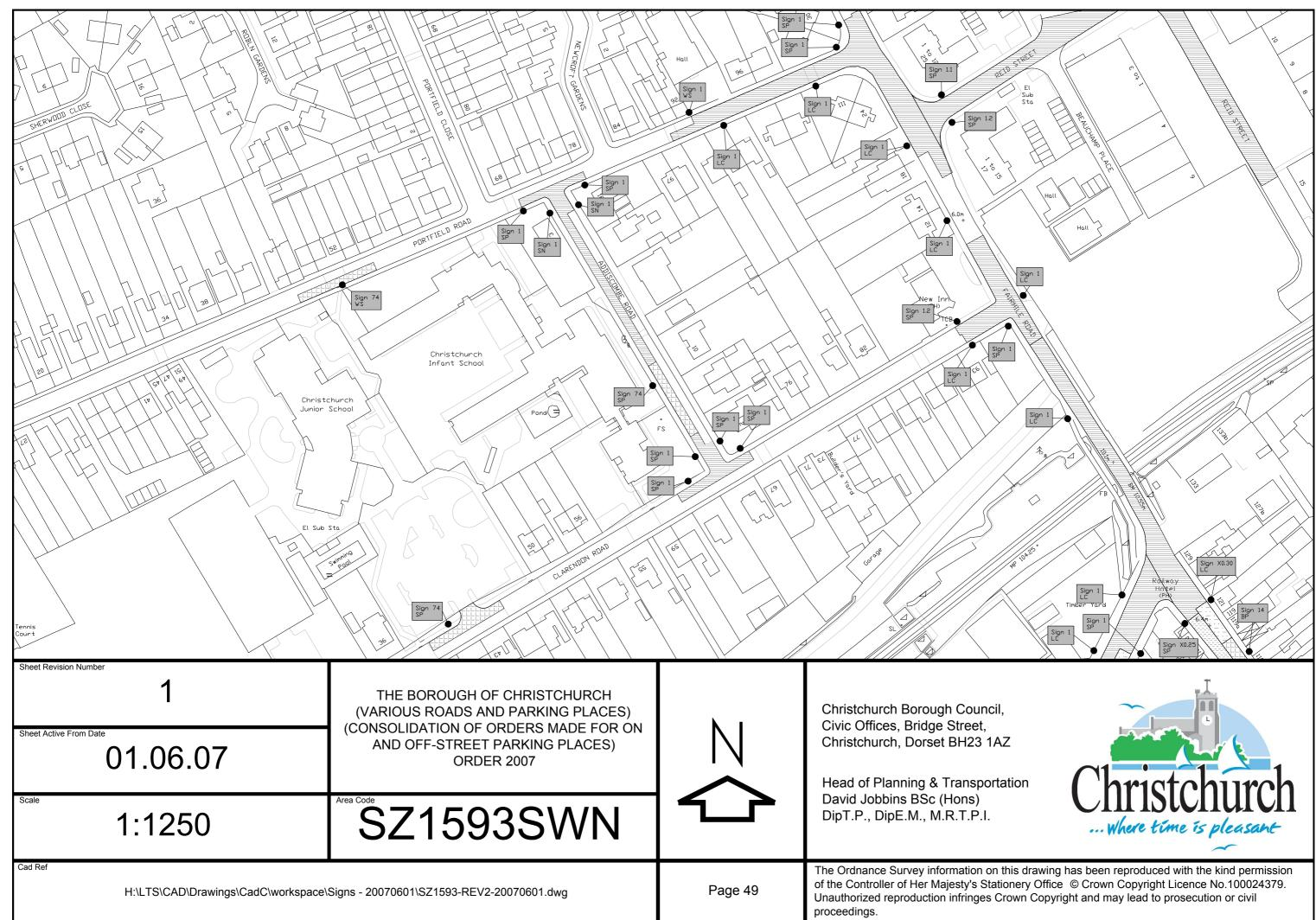


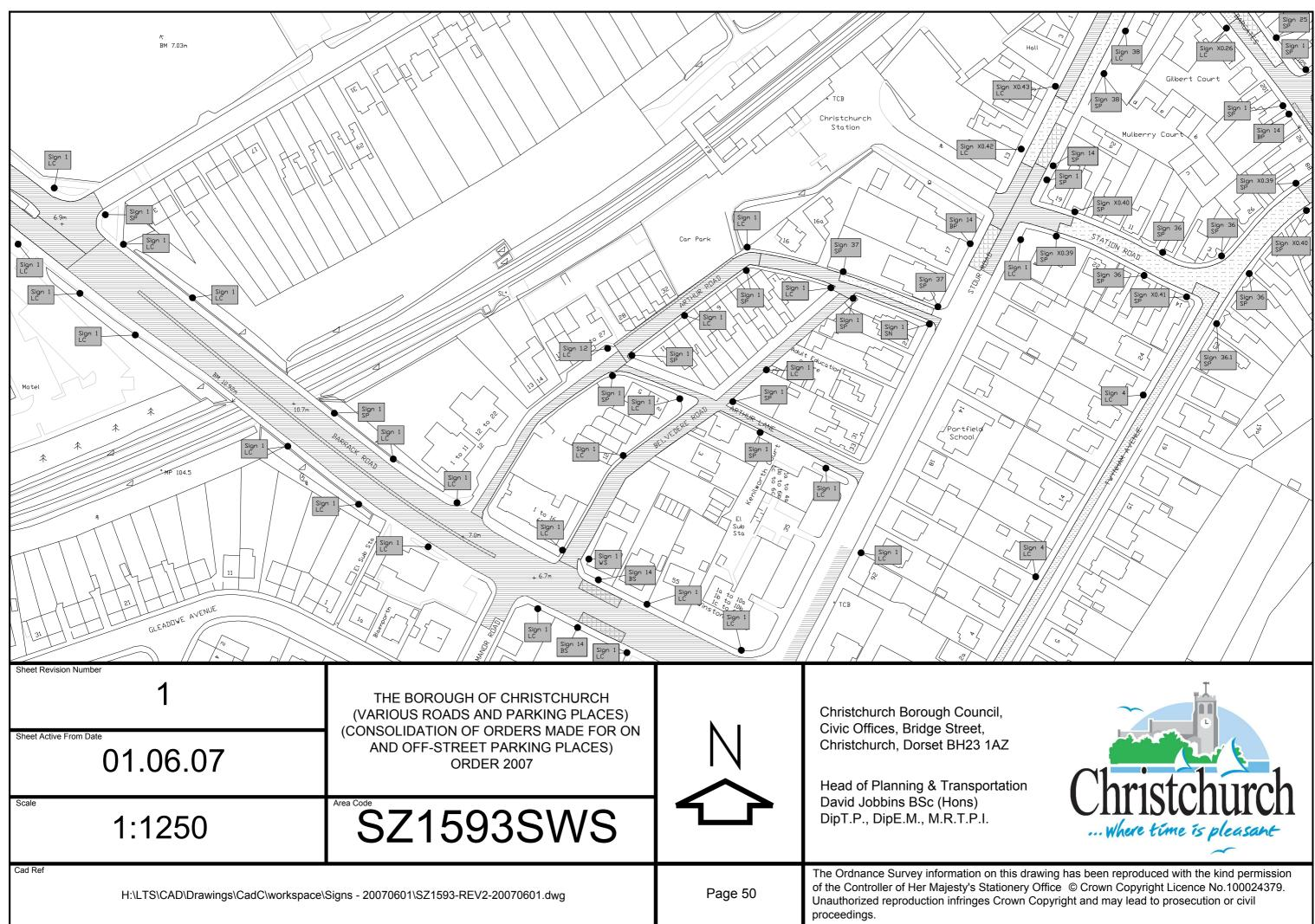


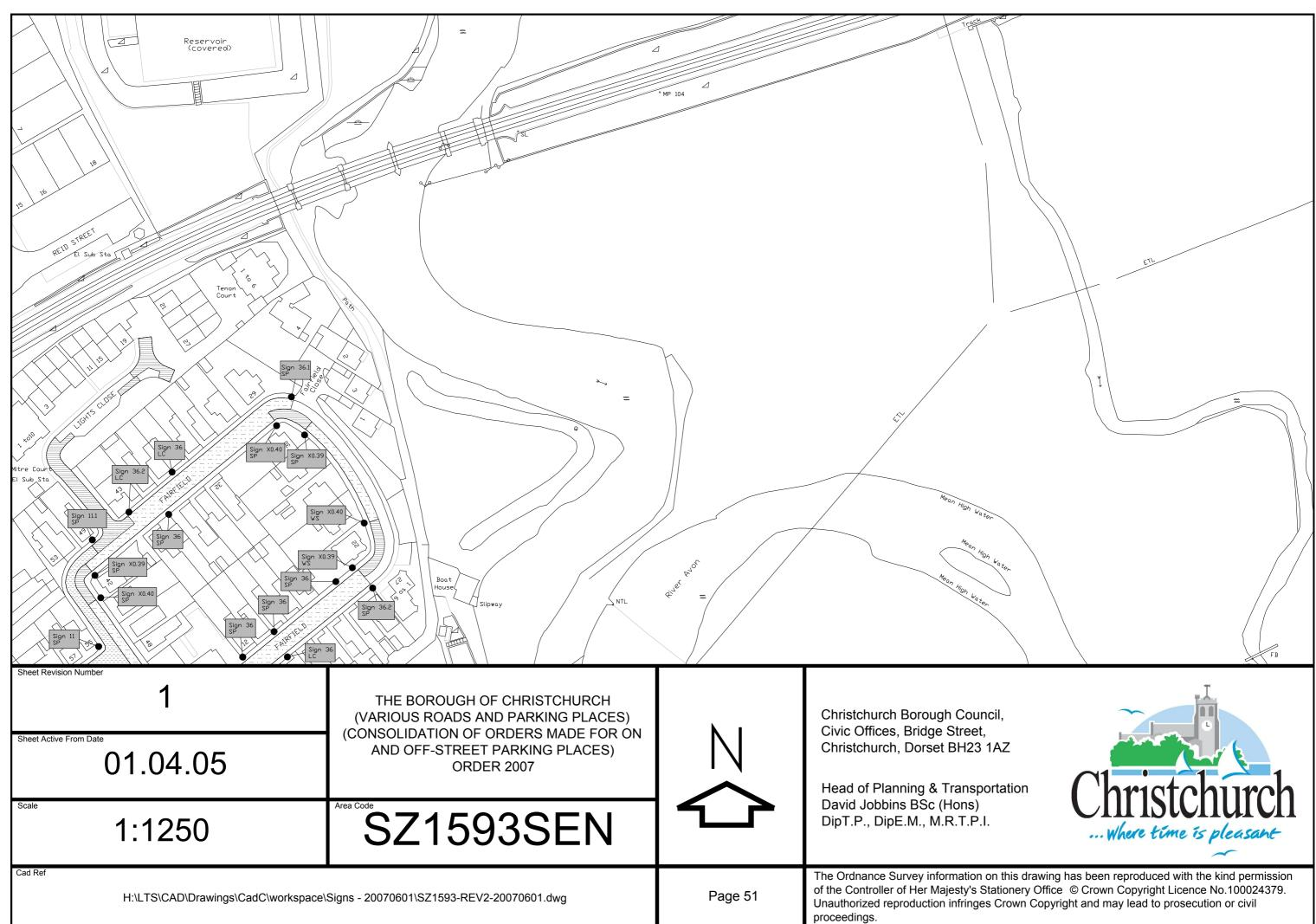


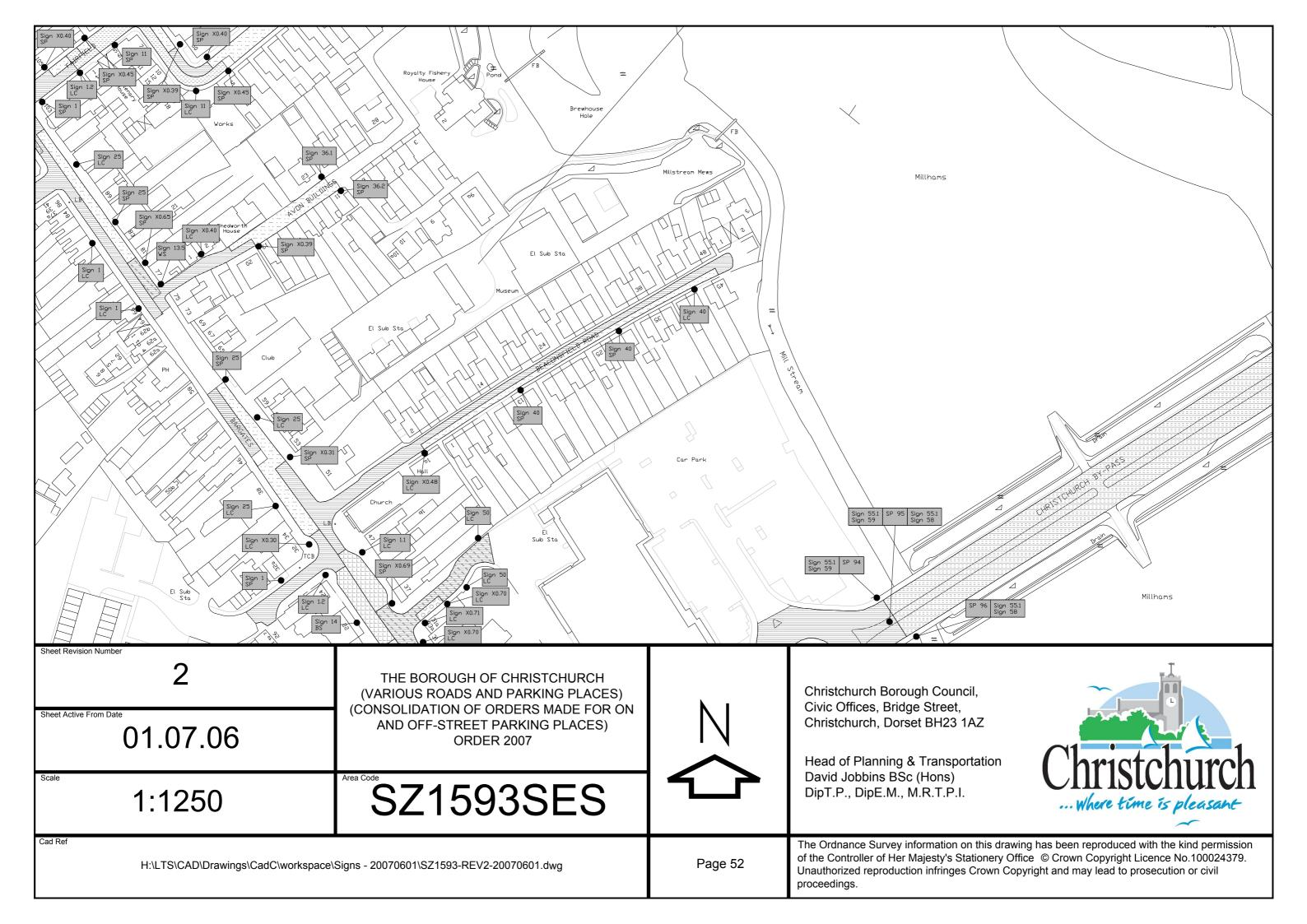


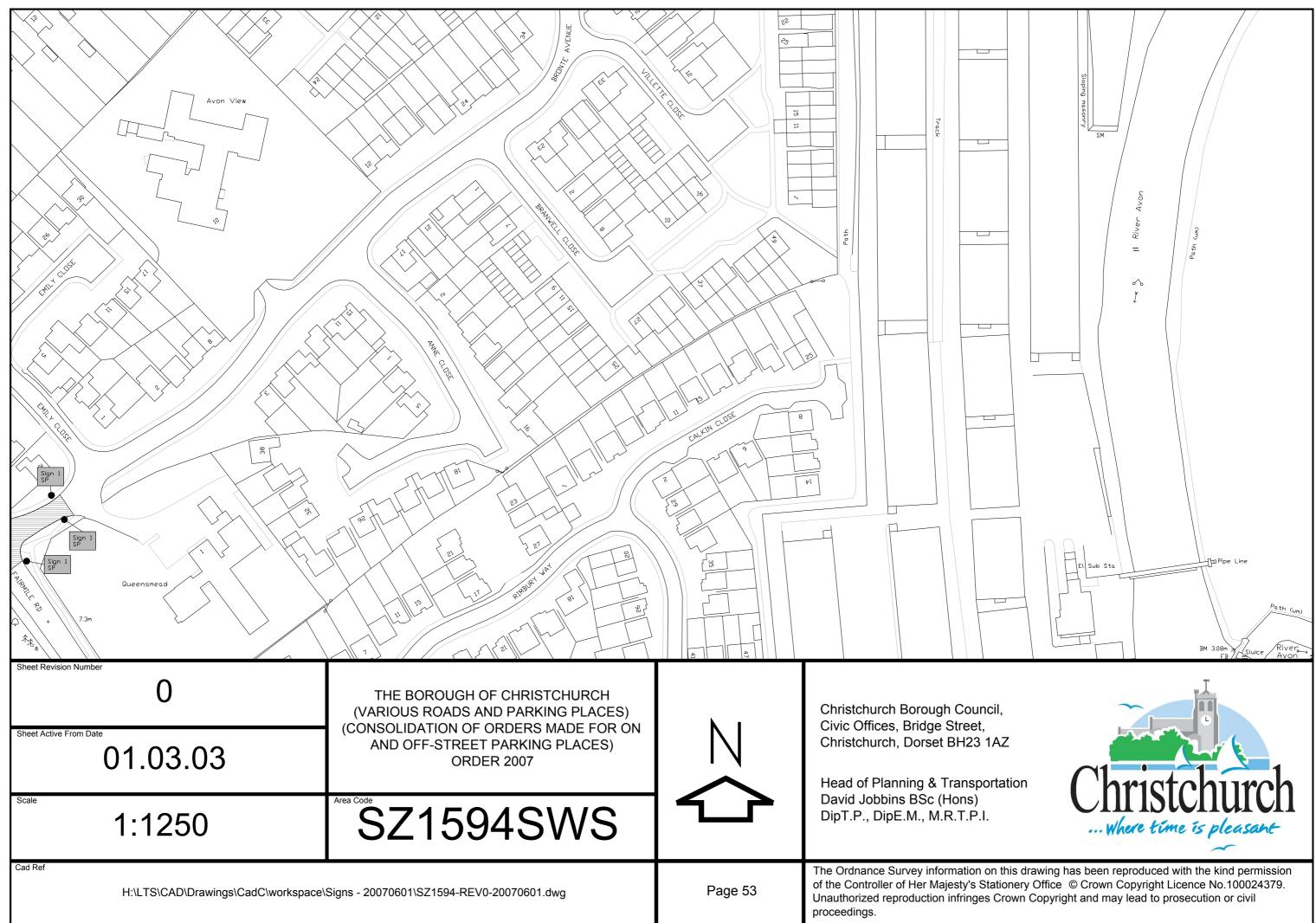


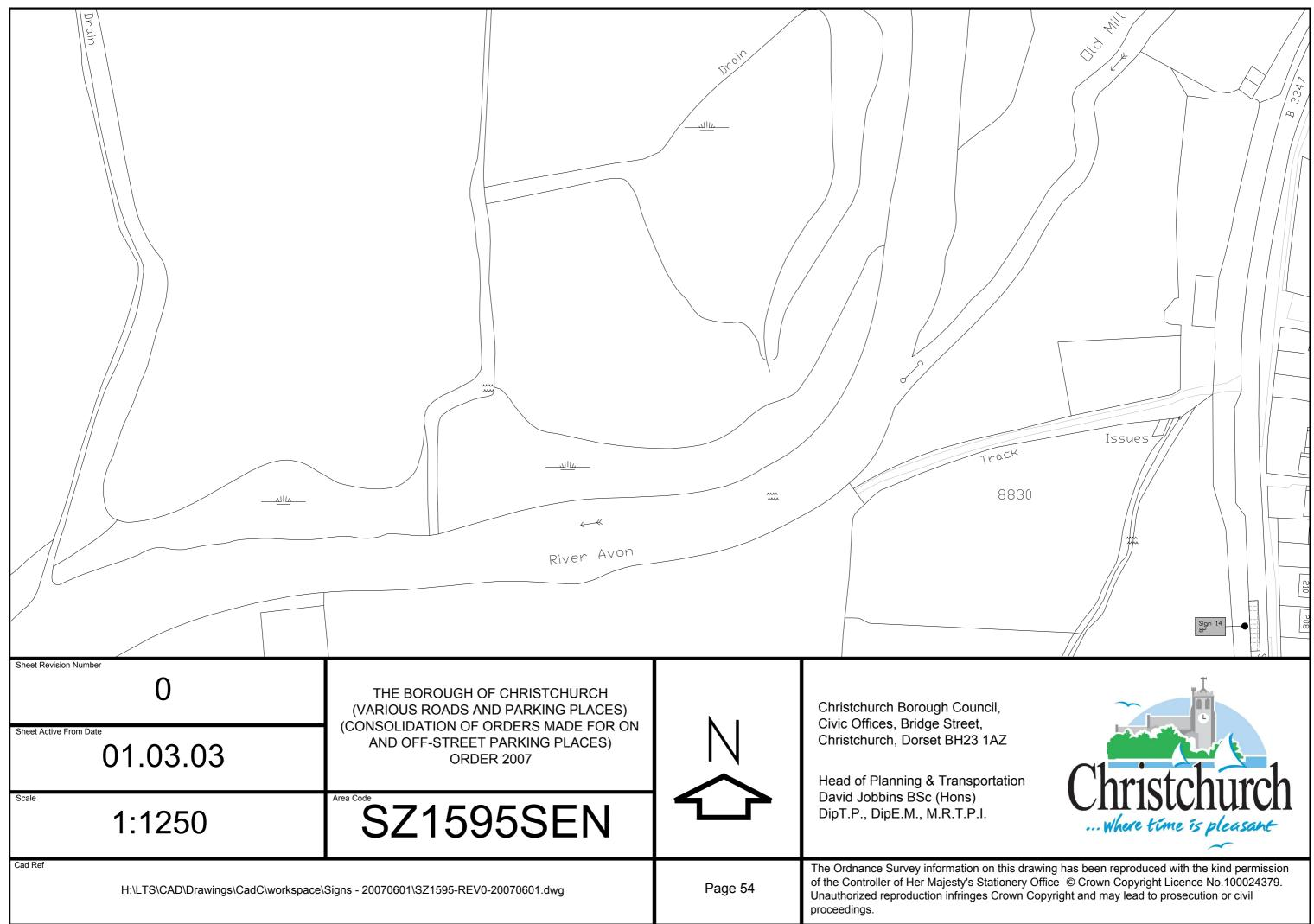


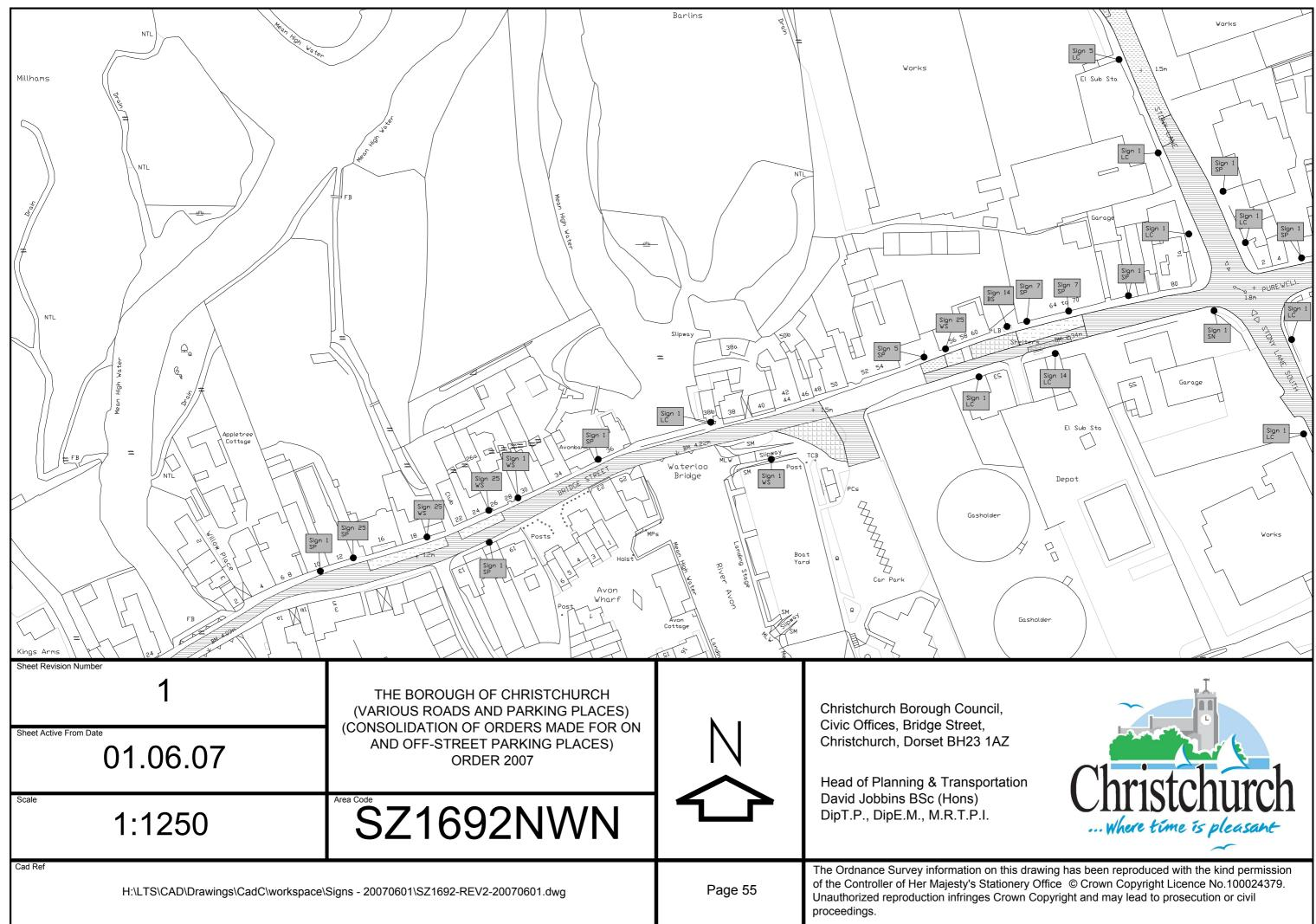


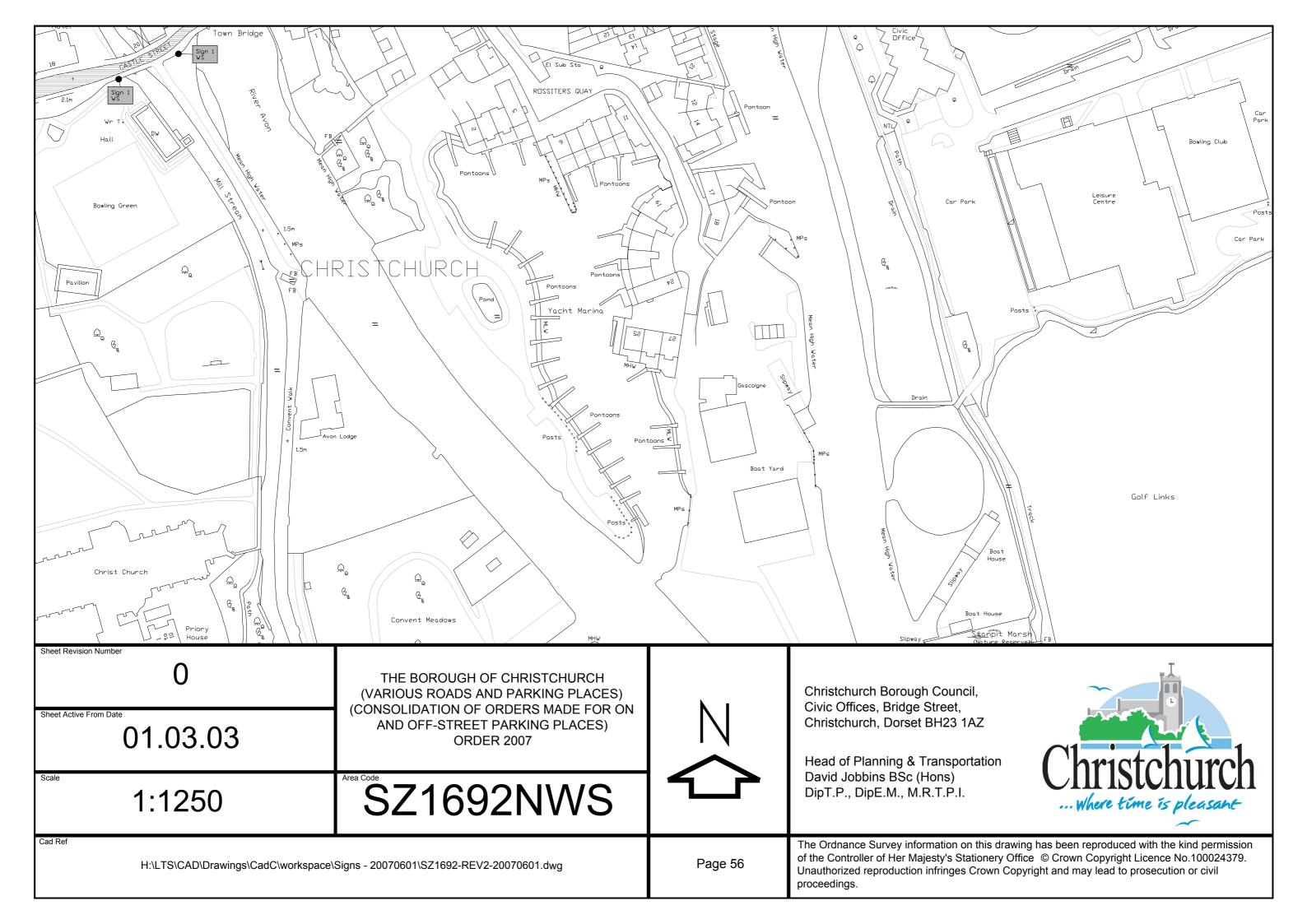


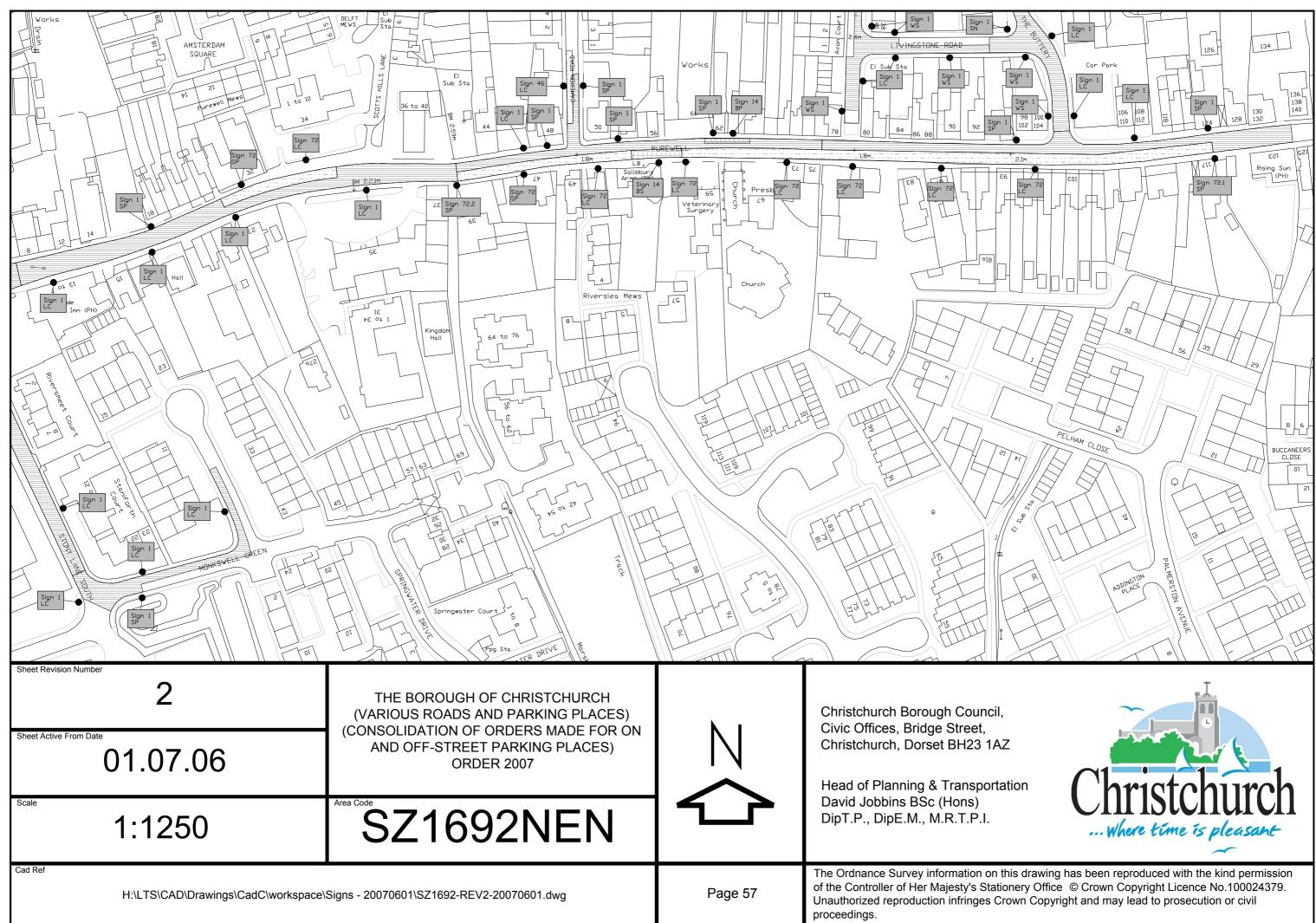


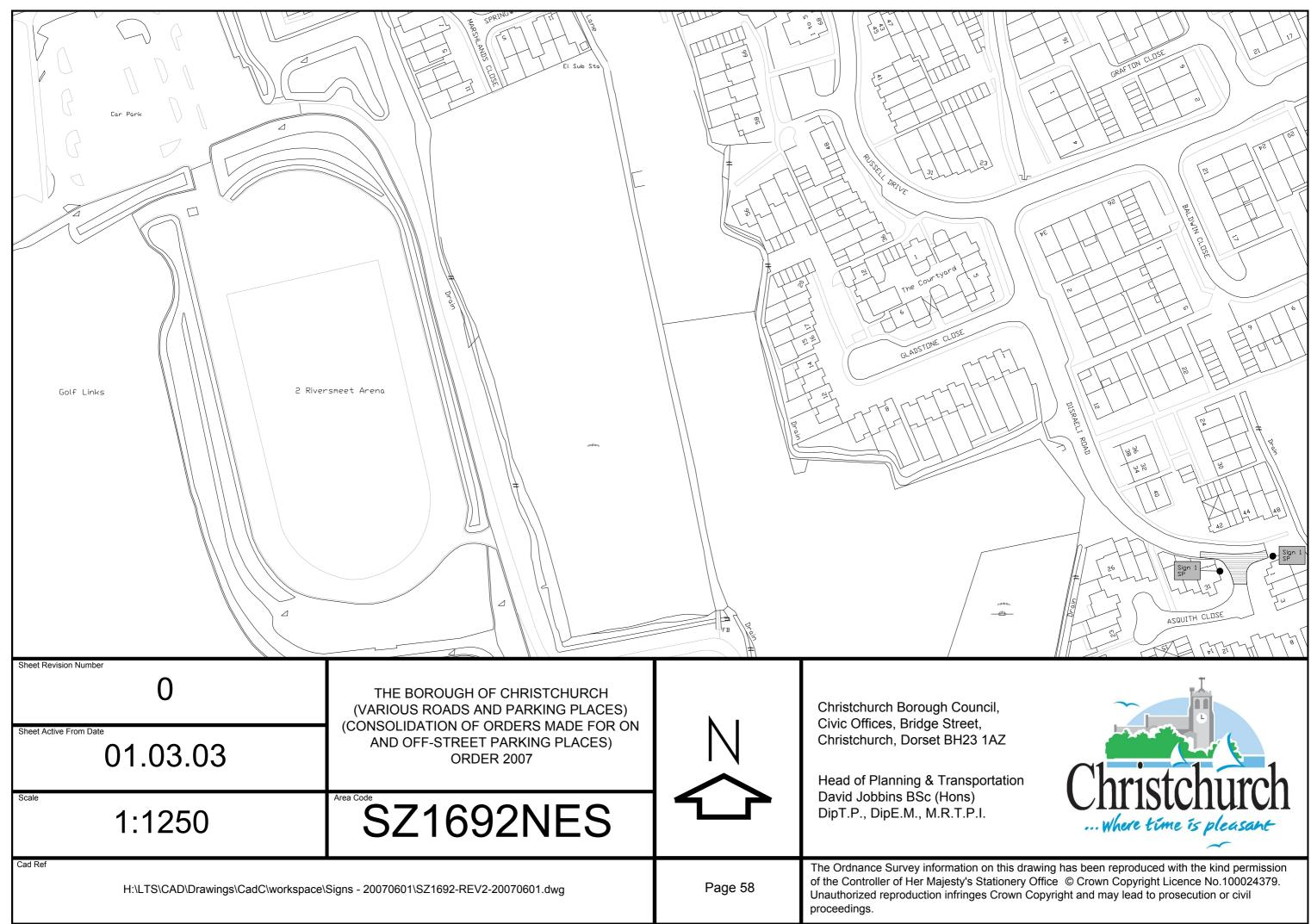


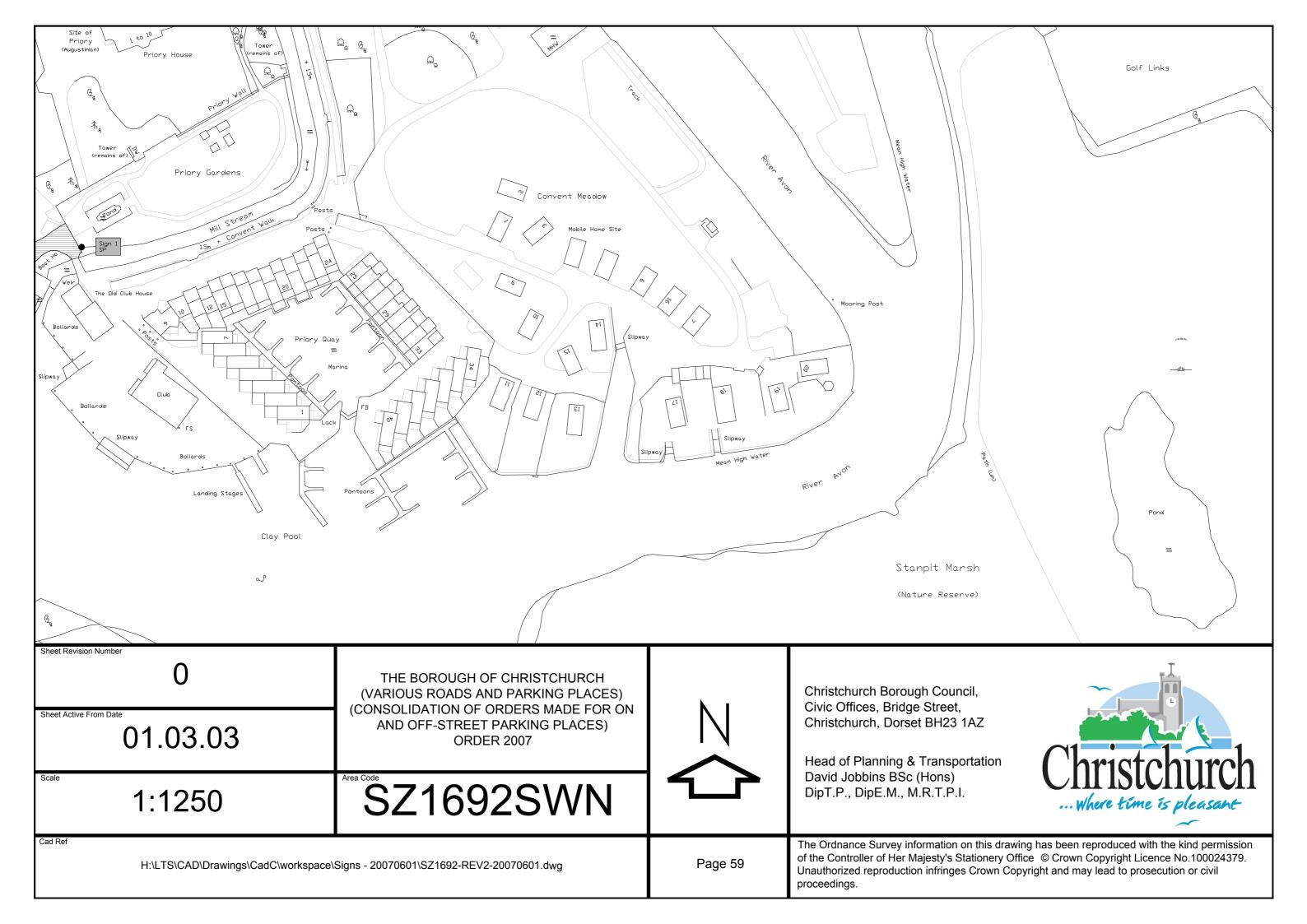




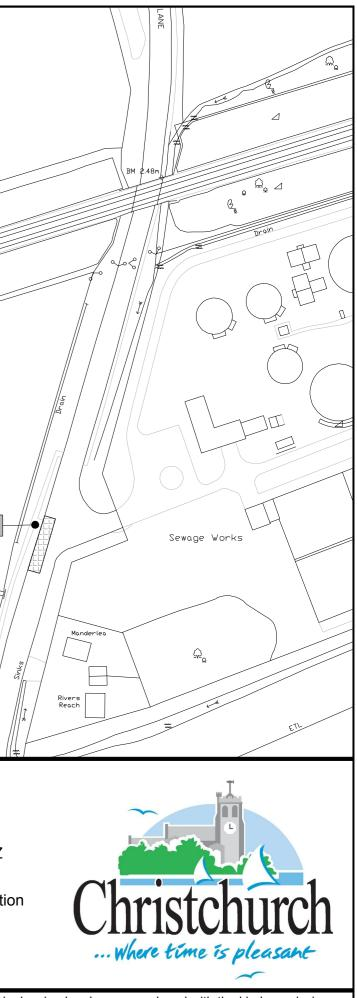




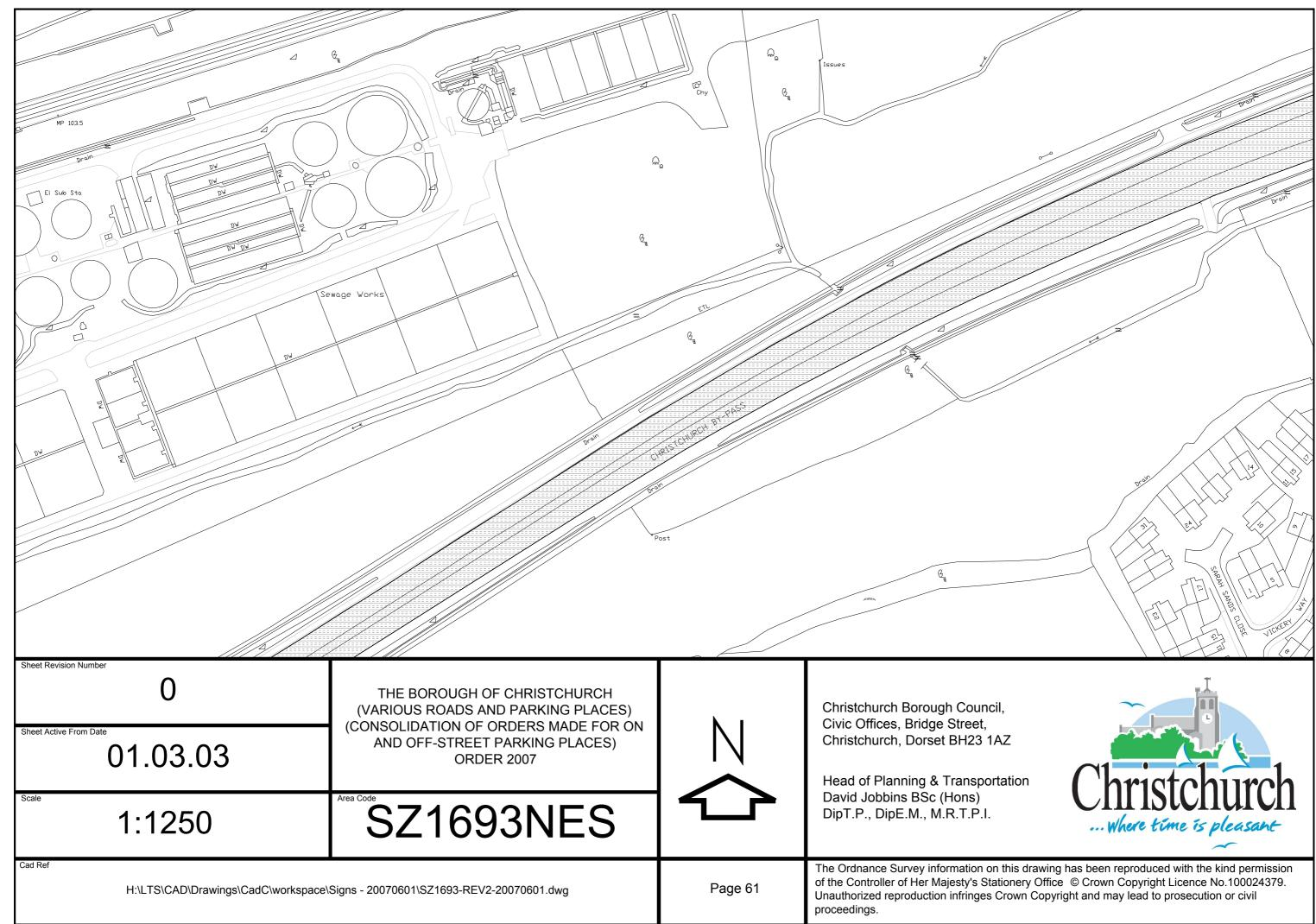


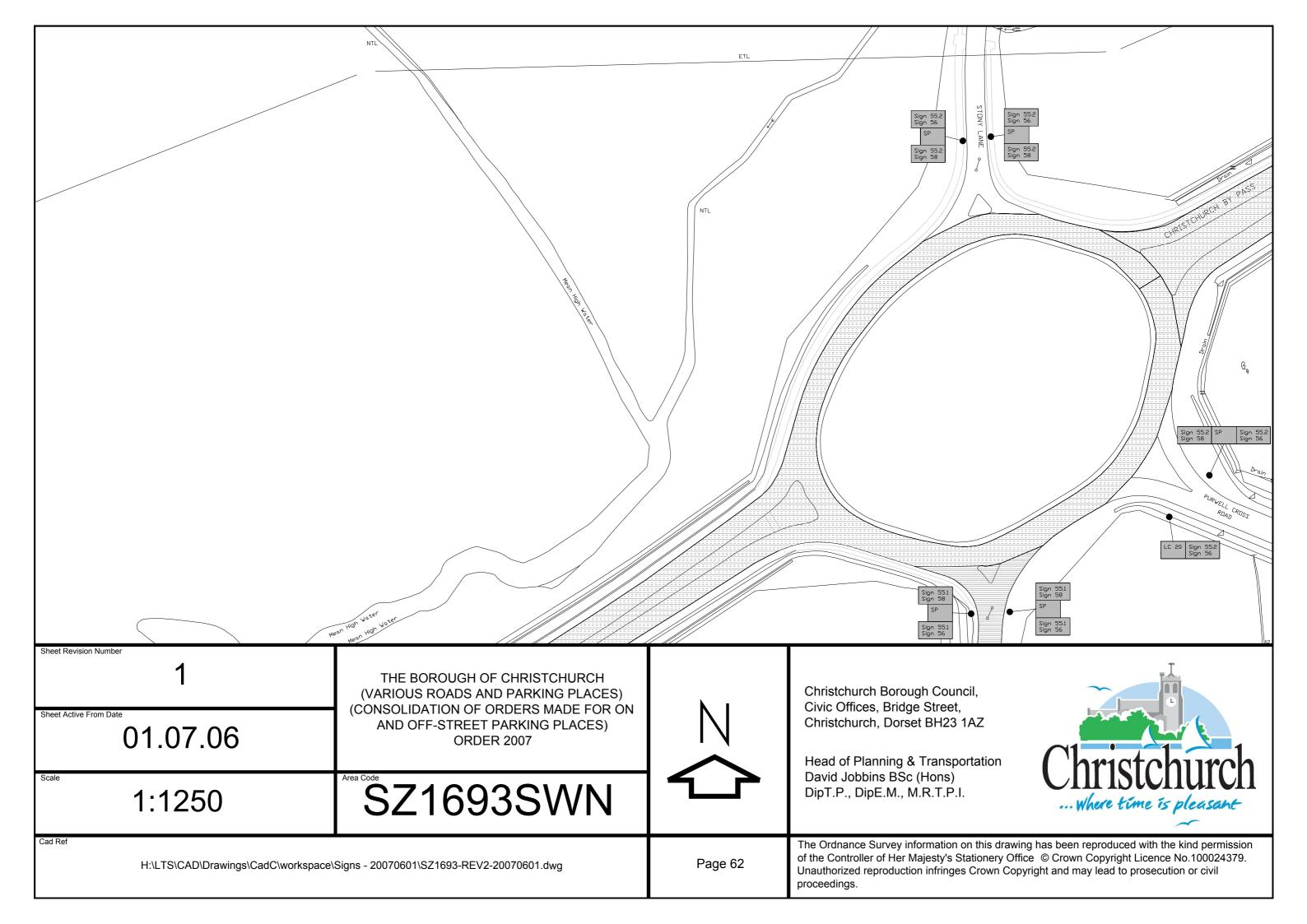


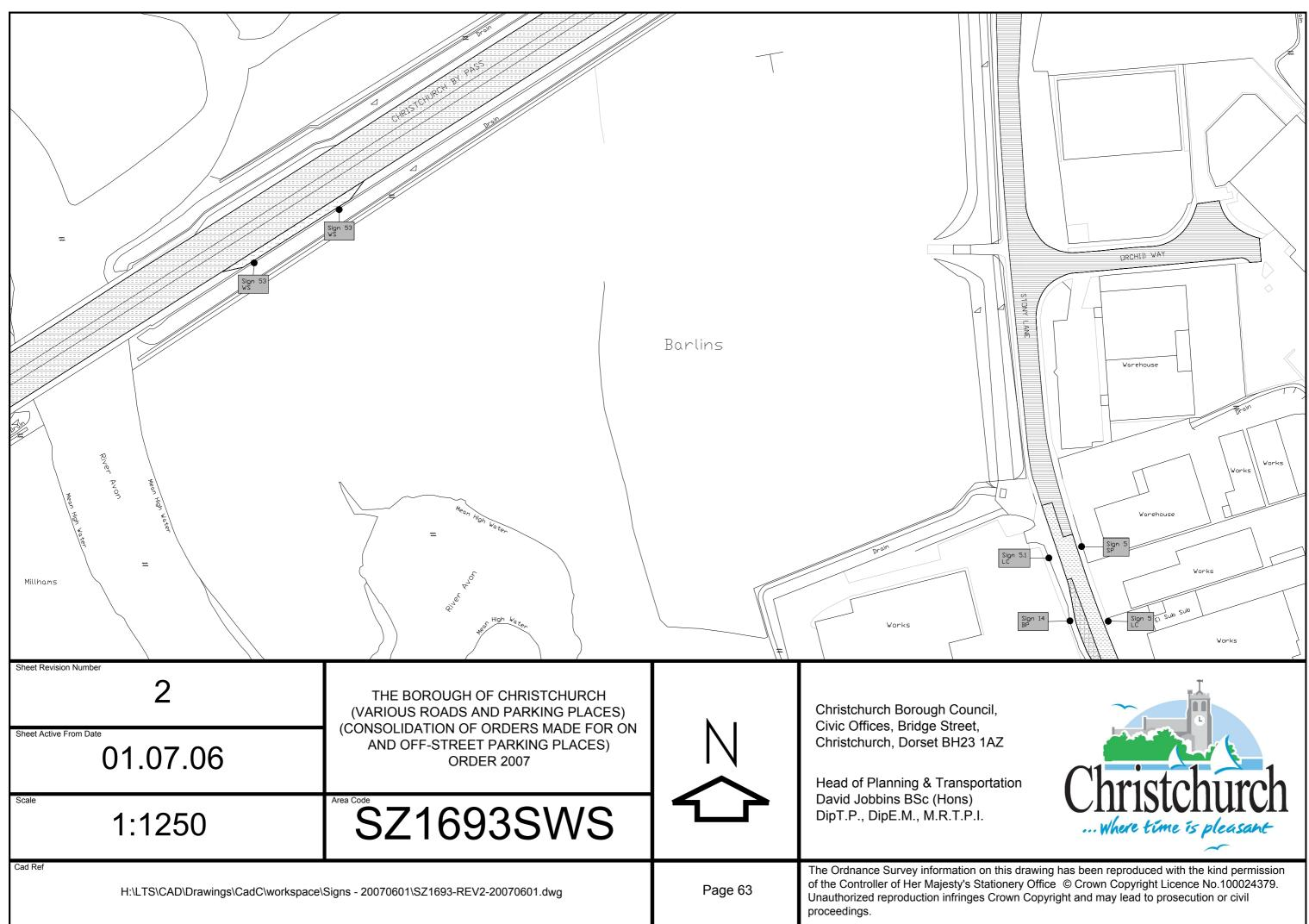
Sheet Revision Number	THE BOROUGH OF CHRISTCHURCH (VARIOUS ROADS AND PARKING PLACES)		Christchurch Borough Council,
Sheet Active From Date 01.03.03	(CONSOLIDATION OF ORDERS MADE FOR ON AND OFF-STREET PARKING PLACES) ORDER 2007		Civic Offices, Bridge Street, Christchurch, Dorset BH23 1AZ Head of Planning & Transportat
<sup>Scale</sup> 1:1250	Area Code SZ1693NWS		David Jobbins BSc (Hons) DipT.P., DipE.M., M.R.T.P.I.
Cad Ref H:\LTS\CAD\Drawings\CadC\works	space\Signs - 20070601\SZ1693-REV2-20070601.dwg	Page 60	The Ordnance Survey information on th of the Controller of Her Majesty's Station Unauthorized reproduction infringes Cro proceedings.

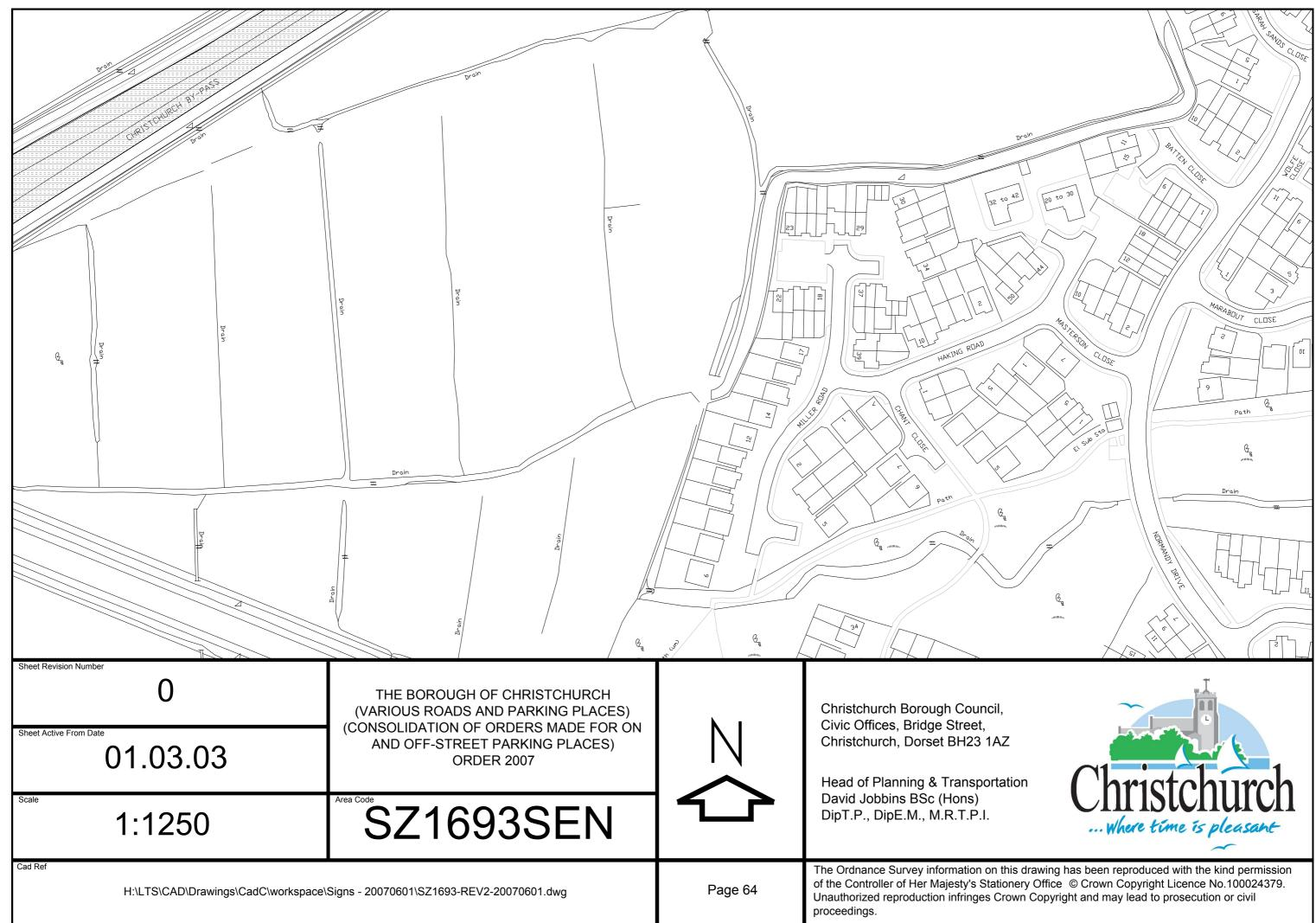


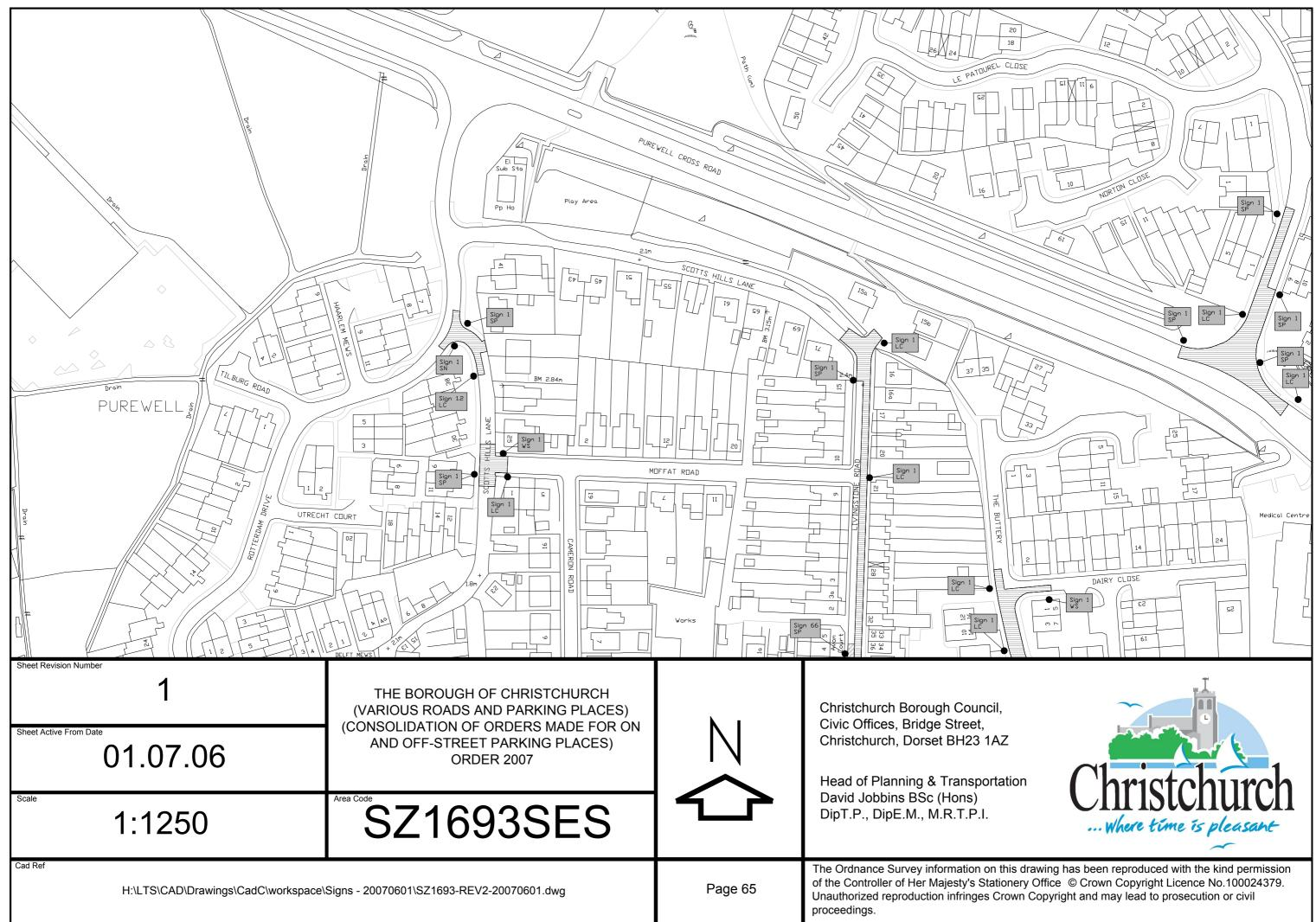
nis drawing has been reproduced with the kind permission onery Office © Crown Copyright Licence No.100024379. own Copyright and may lead to prosecution or civil

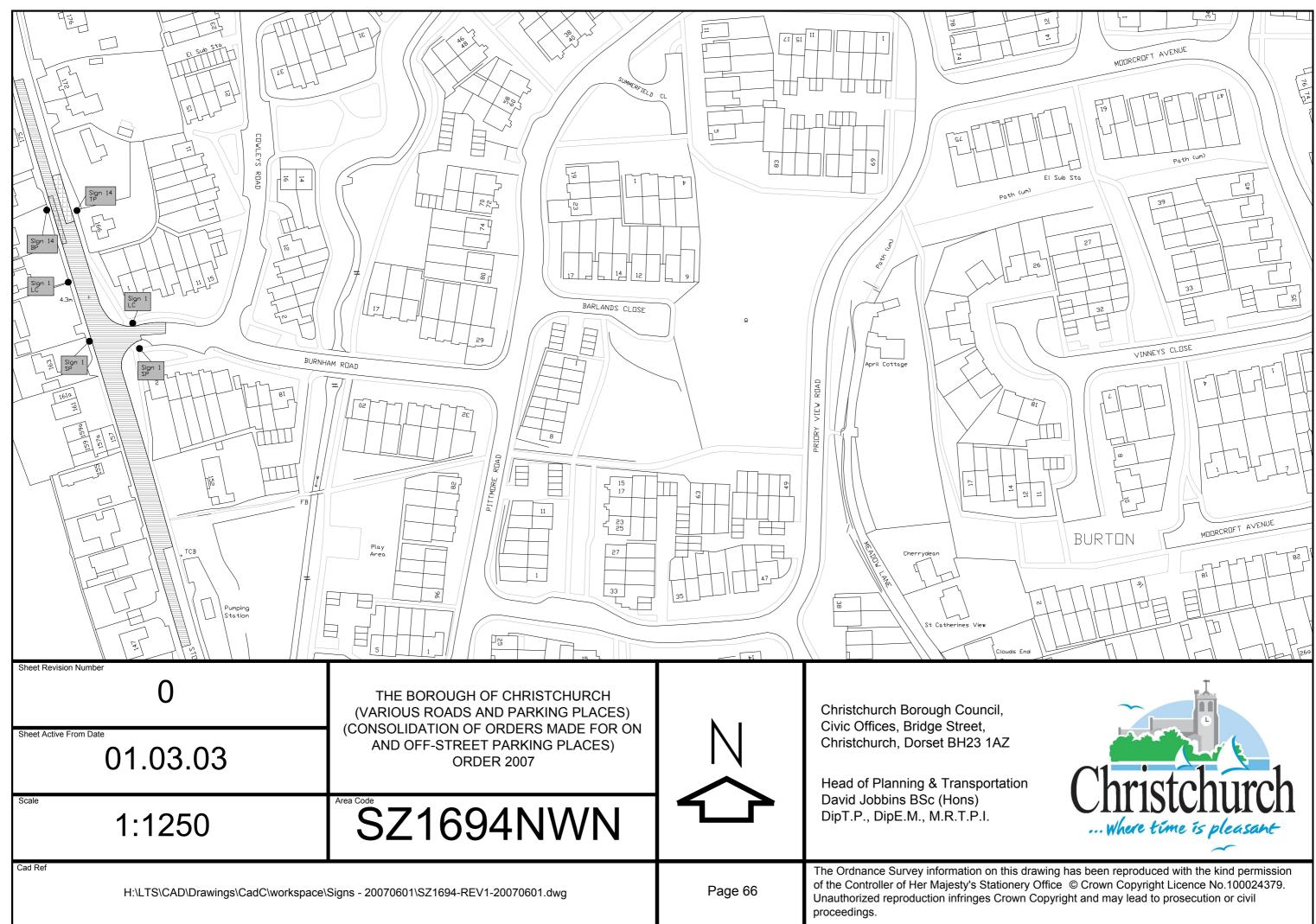


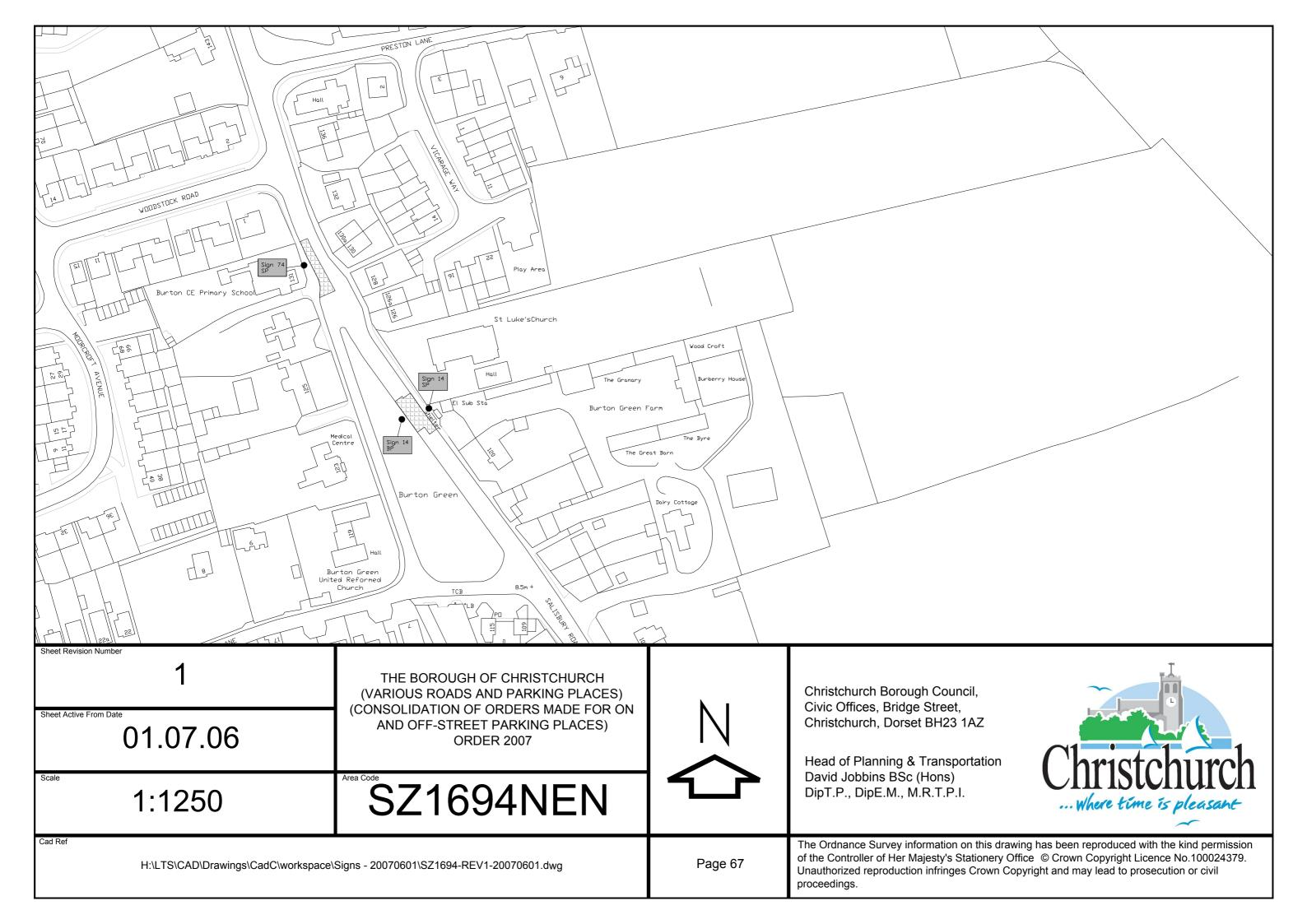




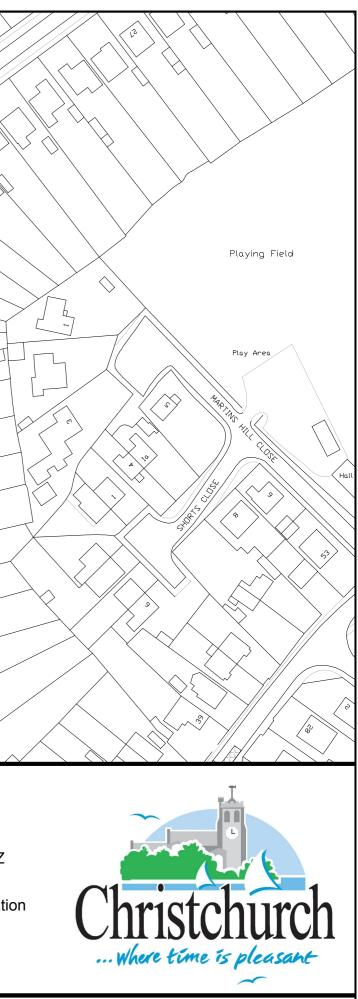




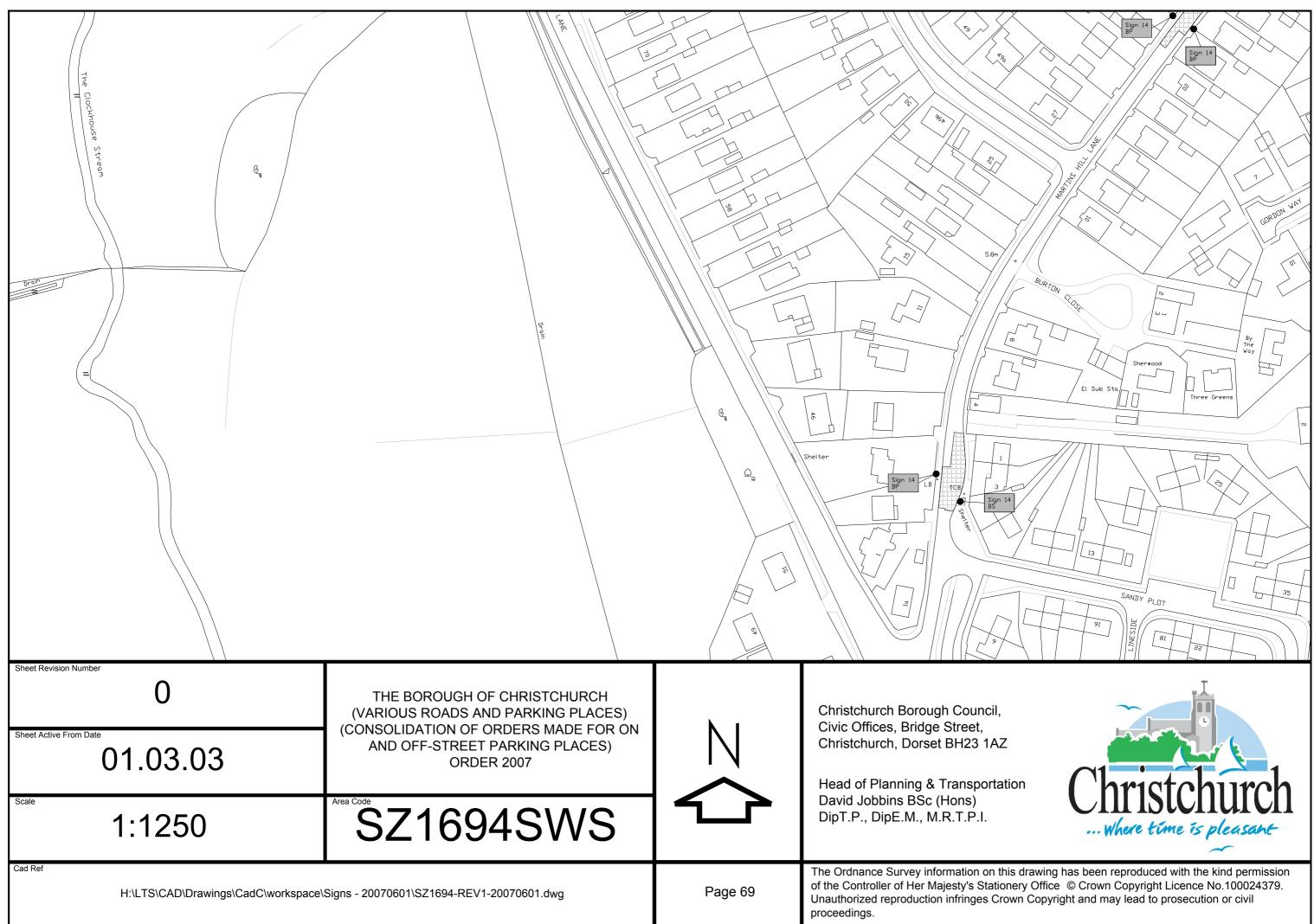


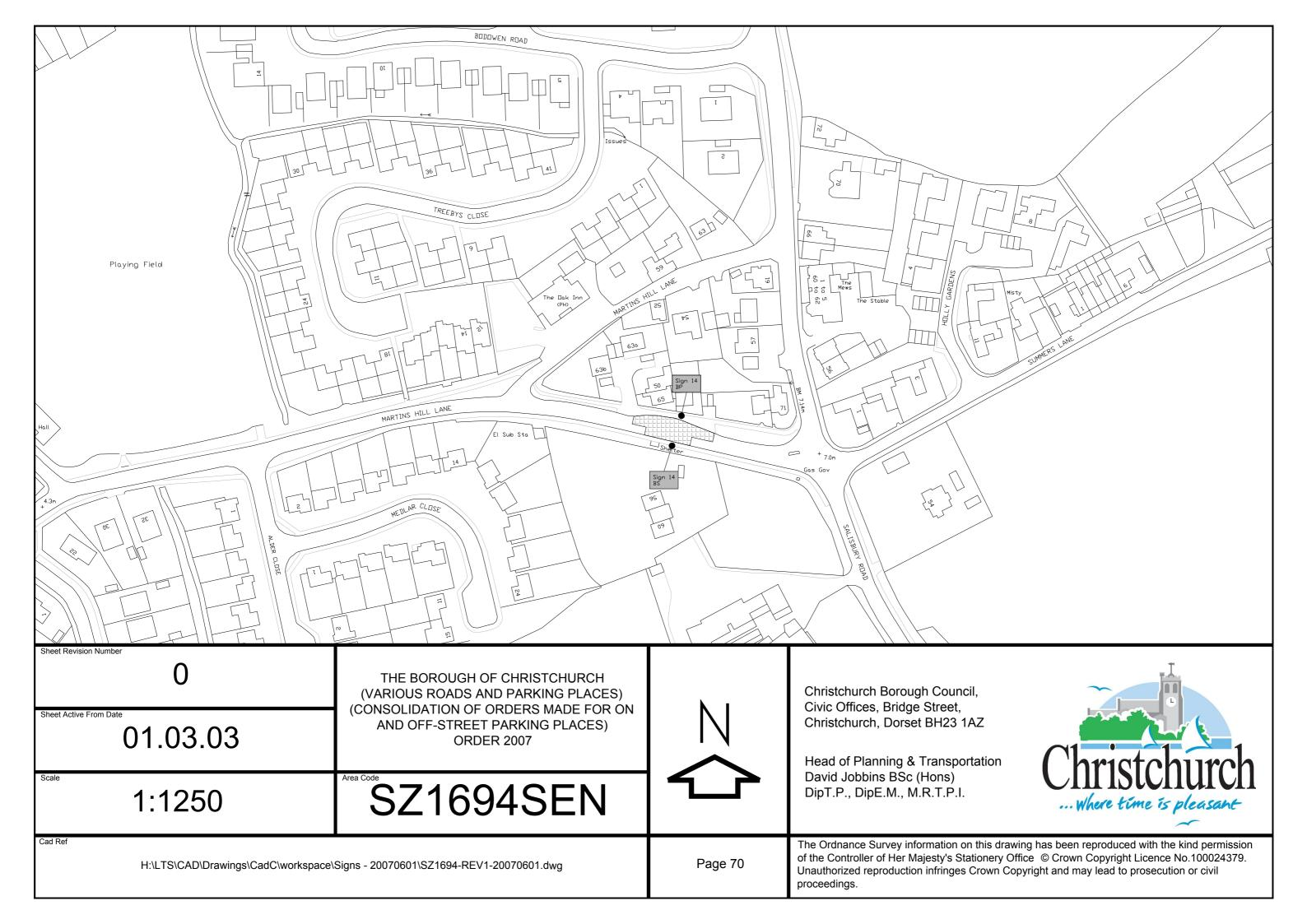


			Sub Sto
Sheet Revision Number O Sheet Active From Date 01.03.03	THE BOROUGH OF CHRISTCHURCH (VARIOUS ROADS AND PARKING PLACES) (CONSOLIDATION OF ORDERS MADE FOR ON AND OFF-STREET PARKING PLACES) ORDER 2007	N	Christchurch Borough Council, Civic Offices, Bridge Street, Christchurch, Dorset BH23 1AZ
<sup>Scale</sup> 1:1250	Area Code SZ1694SWN		Head of Planning & Transporta David Jobbins BSc (Hons) DipT.P., DipE.M., M.R.T.P.I.
Cad Ref H:\LTS\CAD\Drawings\CadC\wo	rkspace\Signs - 20070601\SZ1694-REV1-20070601.dwg	Page 68	The Ordnance Survey information on the of the Controller of Her Majesty's Static Unauthorized reproduction infringes Cruproceedings.



this drawing has been reproduced with the kind permission onery Office © Crown Copyright Licence No.100024379. rown Copyright and may lead to prosecution or civil





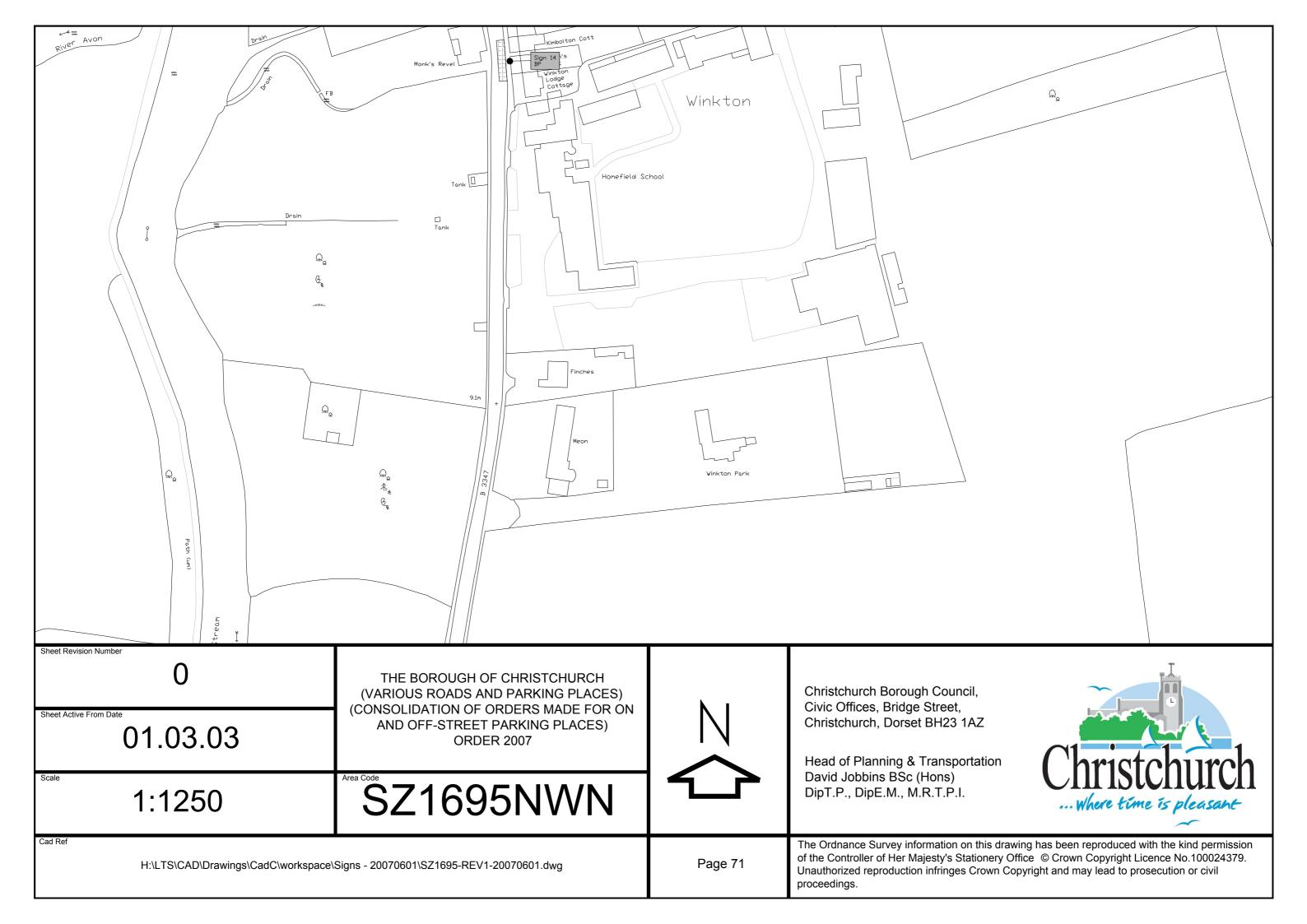
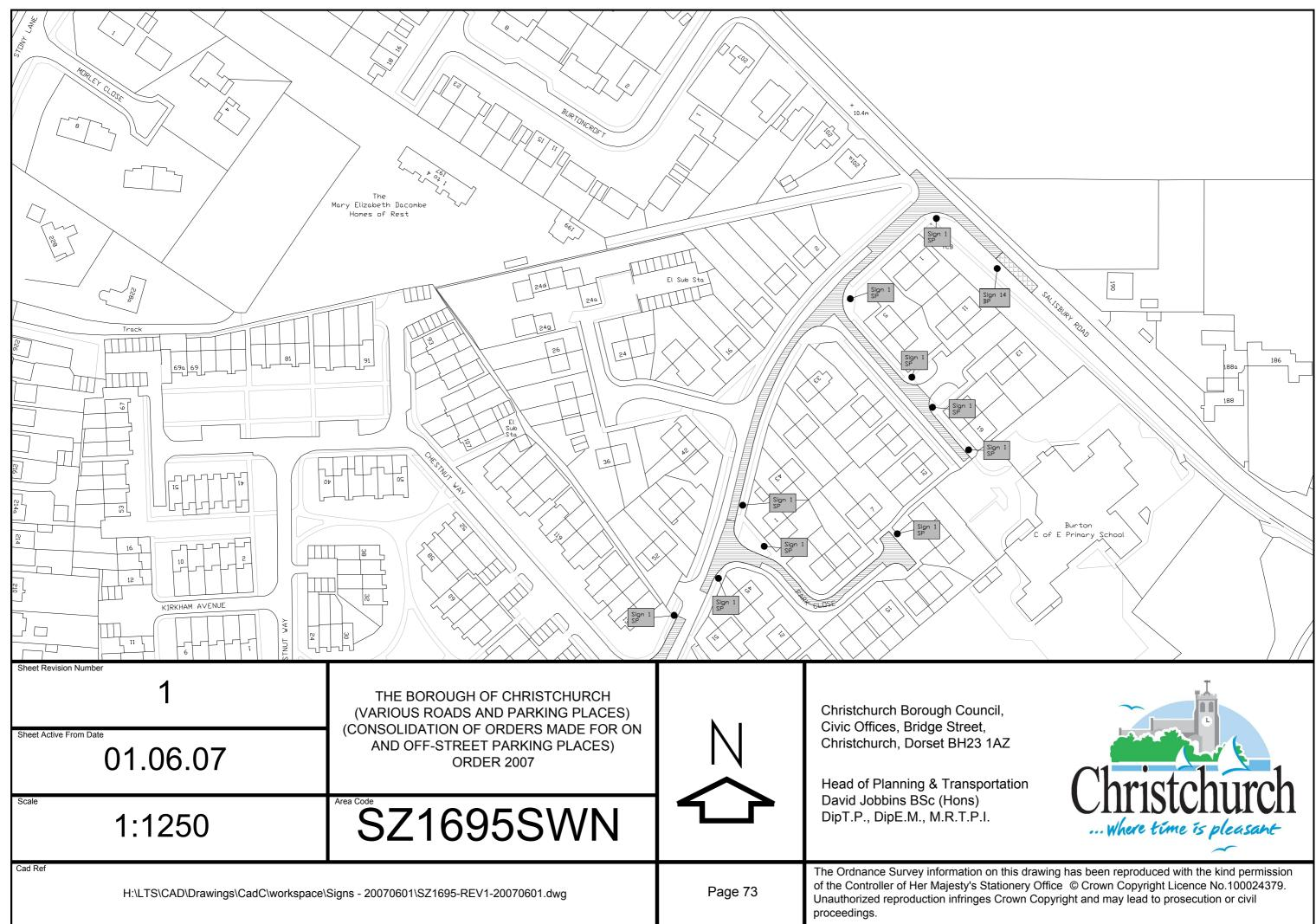
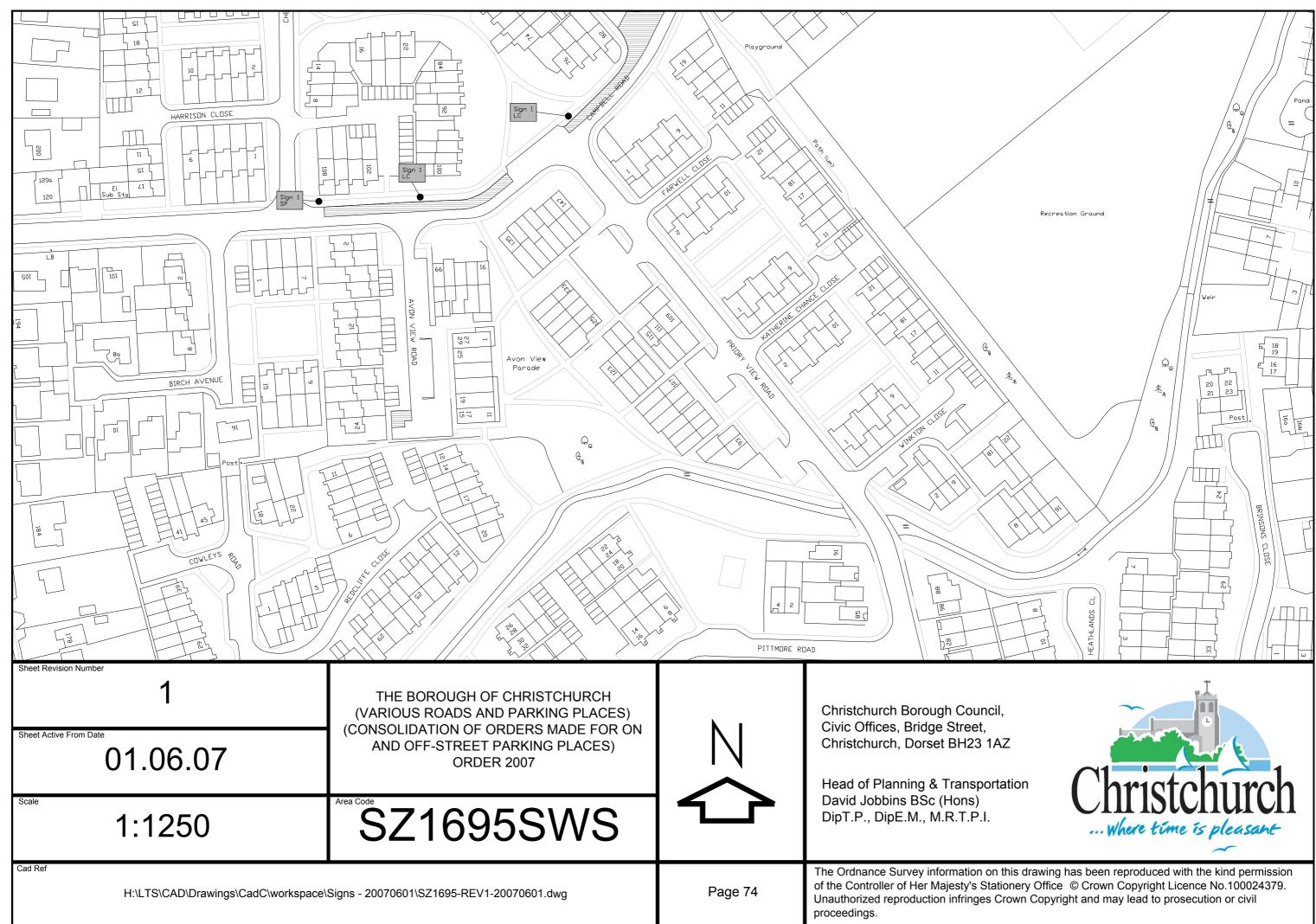
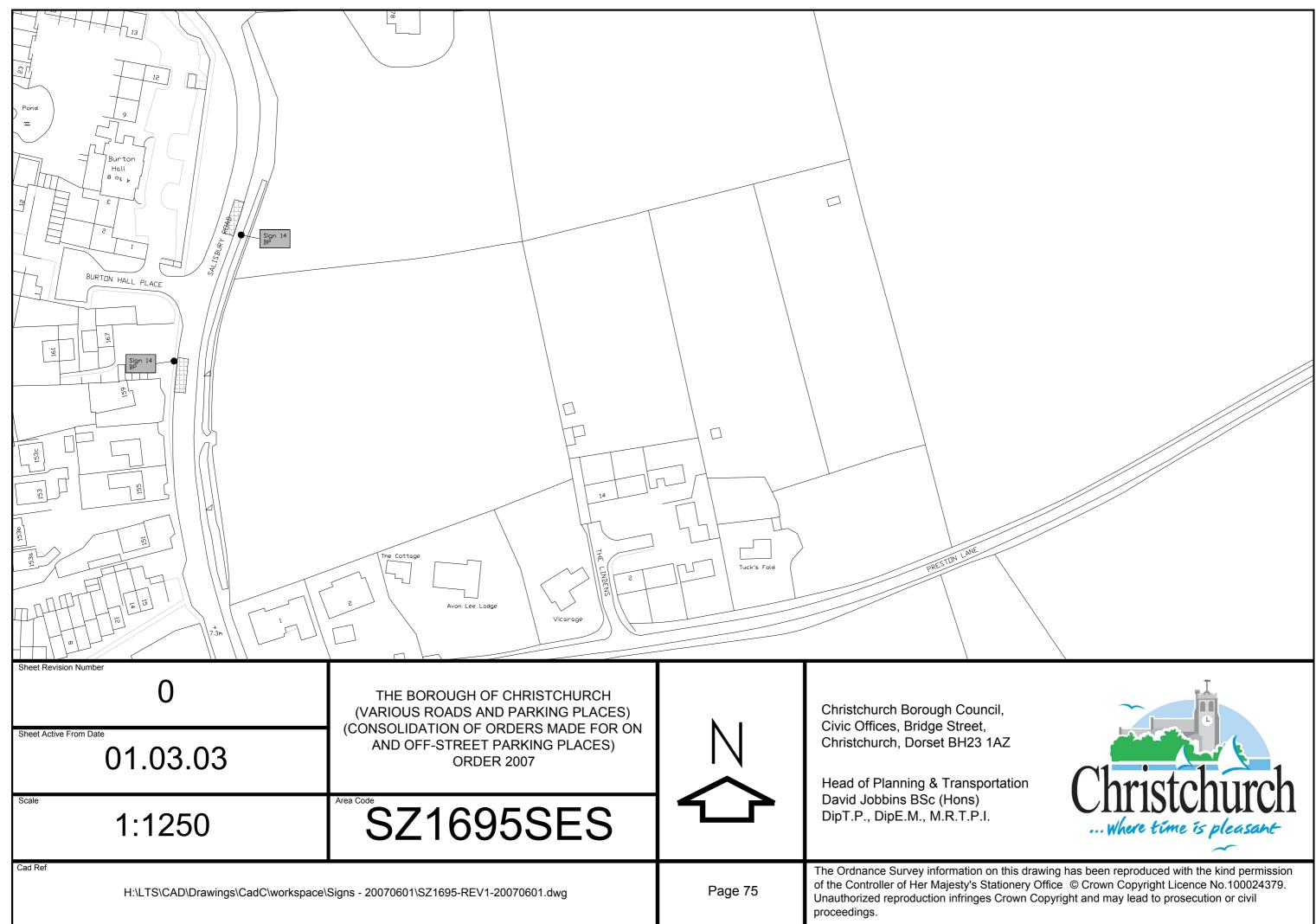


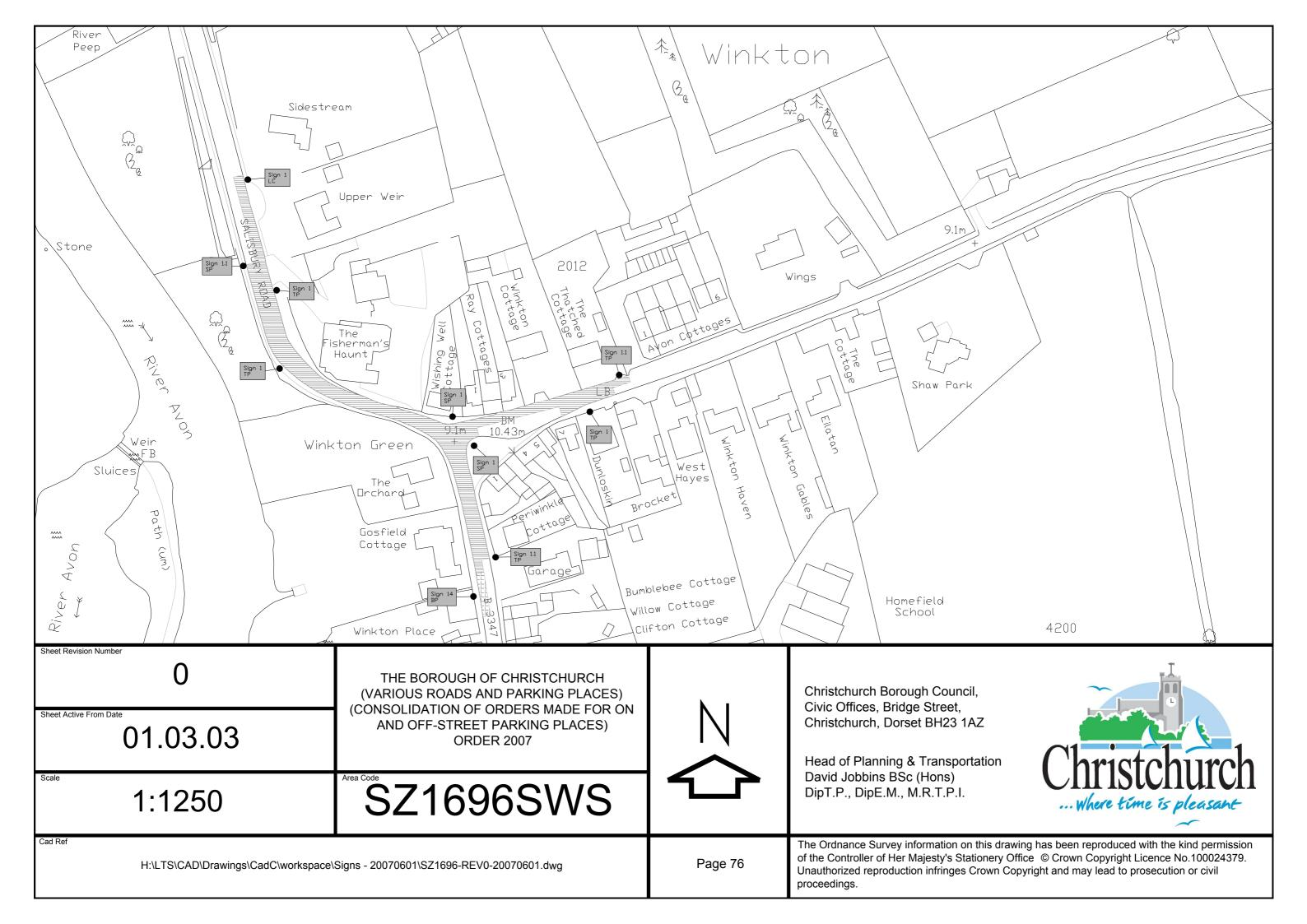
Image: Solution of the second seco	Gener Jopps Corner	n 14	
	Sign 14 BP		
Sheet Revision Number	THE BOROUGH OF CHRISTCHURCH (VARIOUS ROADS AND PARKING PLACES) (CONSOLIDATION OF ORDERS MADE FOR ON	N I	Christchurch Borough Council, Civic Offices, Bridge Street,
Sheet Active From Date 01.06.07	AND OFF-STREET PARKING PLACES) ORDER 2007		Christchurch, Dorset BH23 1AZ Head of Planning & Transportation
<sup>Scale</sup> 1:1250	Area Code SZ1695NWS		David Jobbins BSc (Hons) DipT.P., DipE.M., M.R.T.P.I.
Cad Ref H:\LTS\CAD\Drawings\CadC\workspace	Signs - 20070601\SZ1695-REV1-20070601.dwg	Page 72	The Ordnance Survey information on this of the Controller of Her Majesty's Station Unauthorized reproduction infringes Crow proceedings.

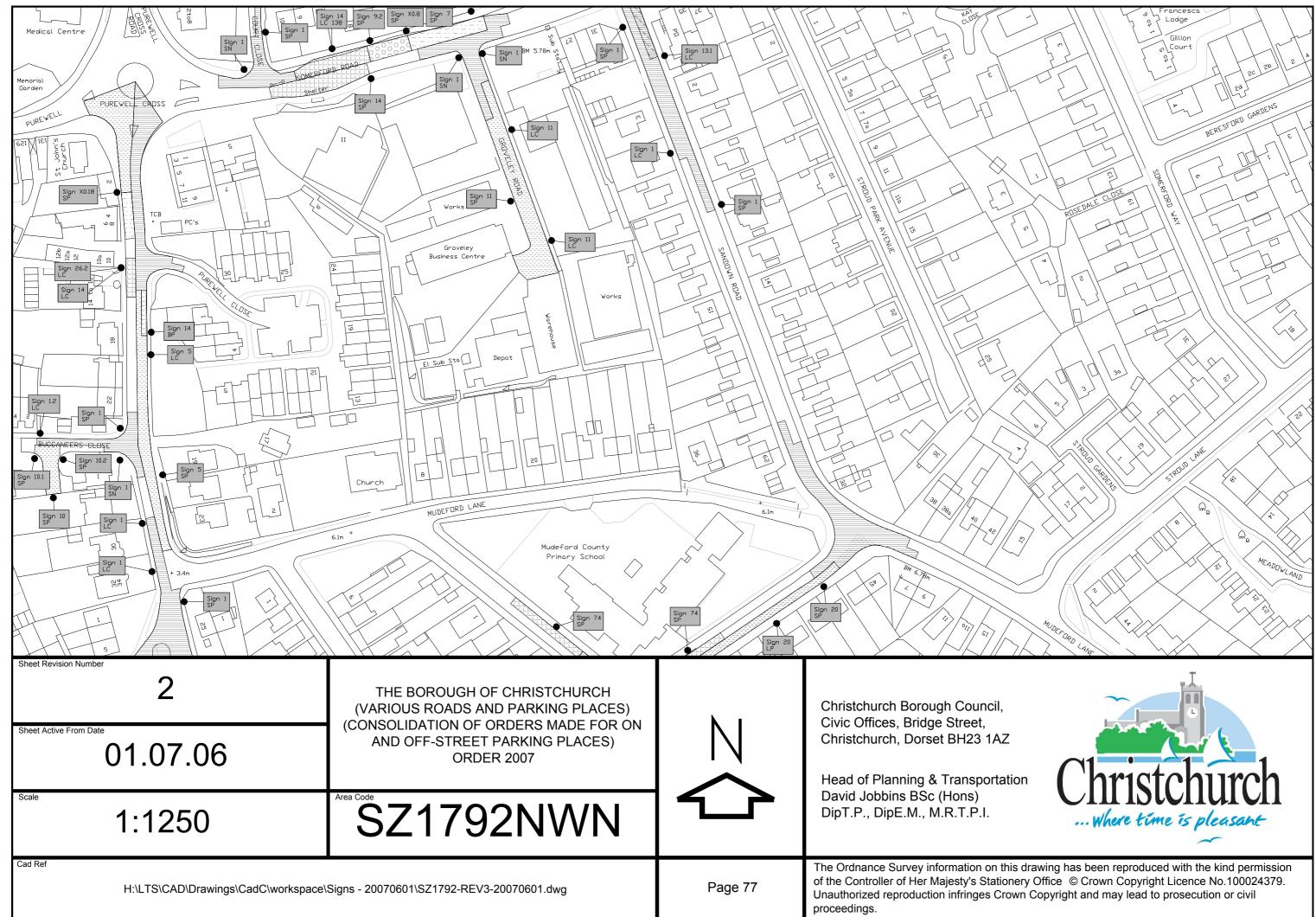


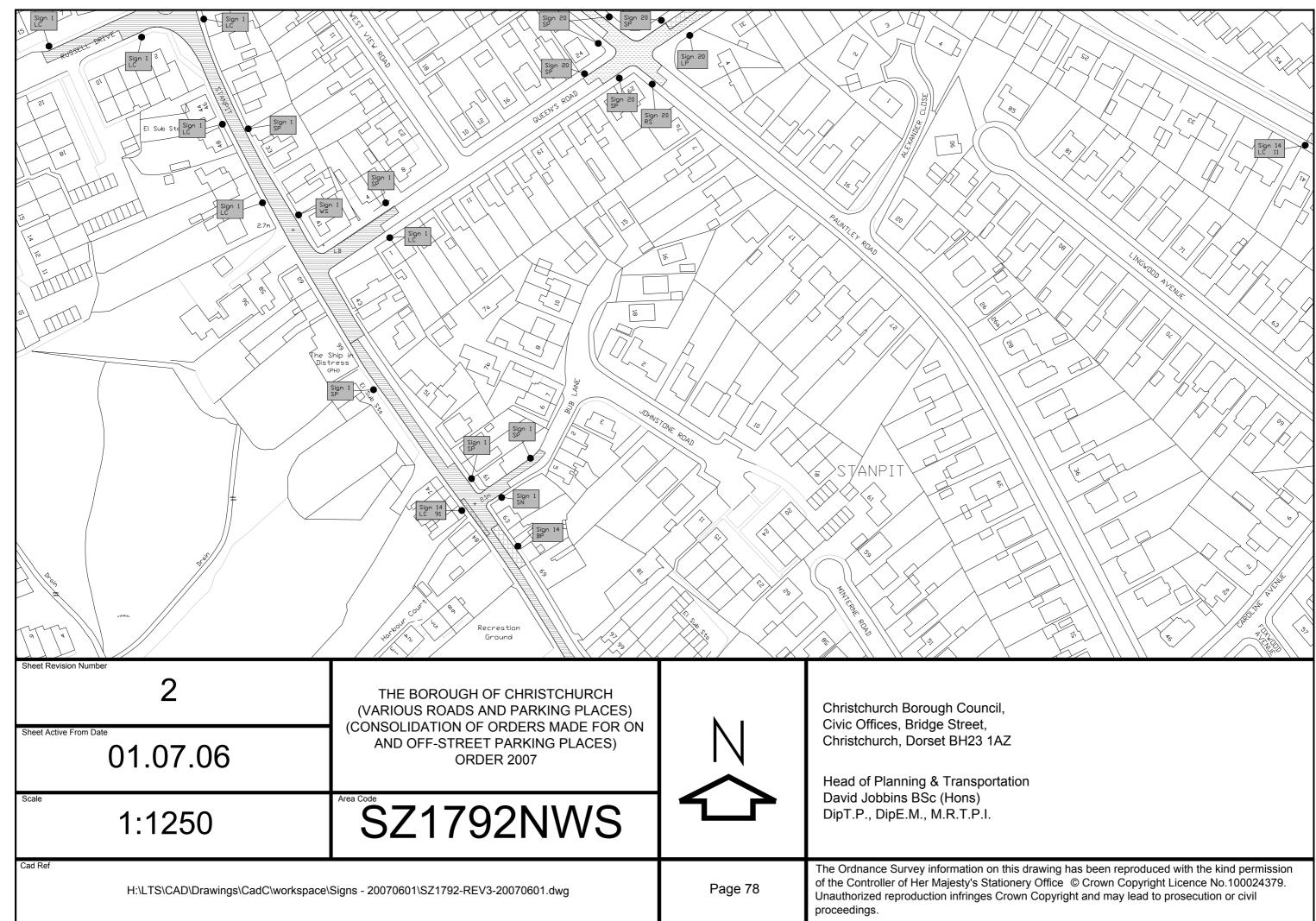








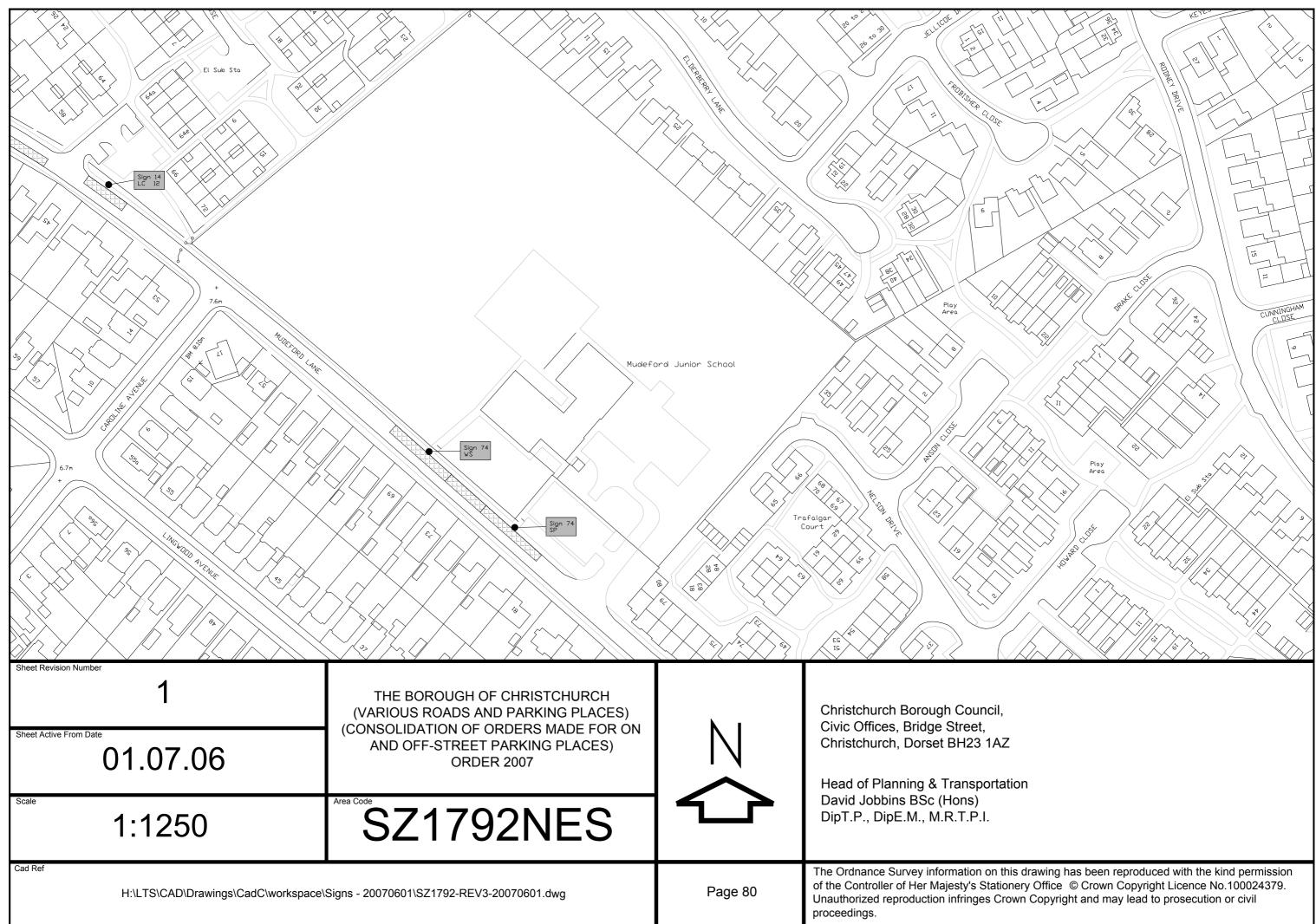


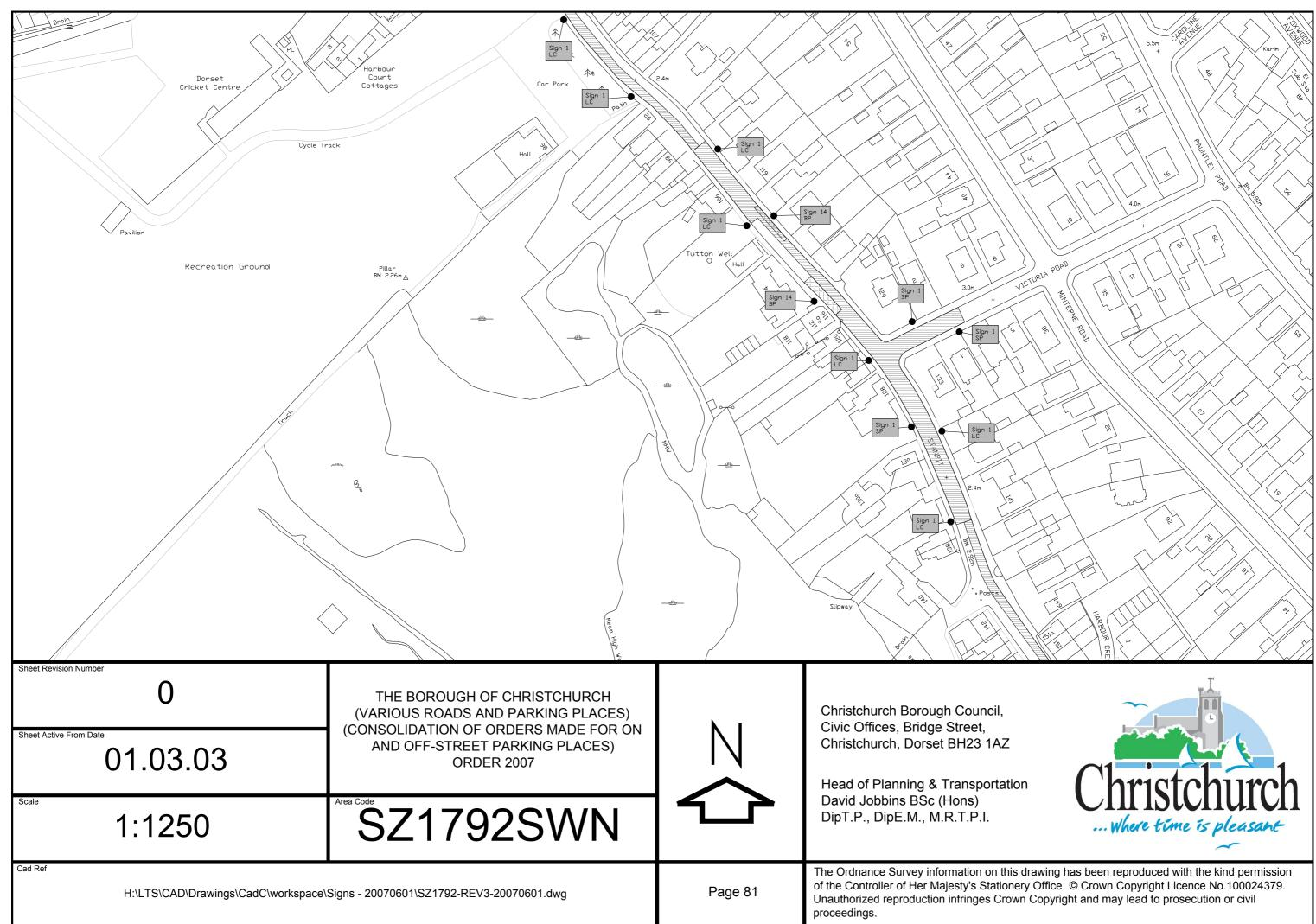


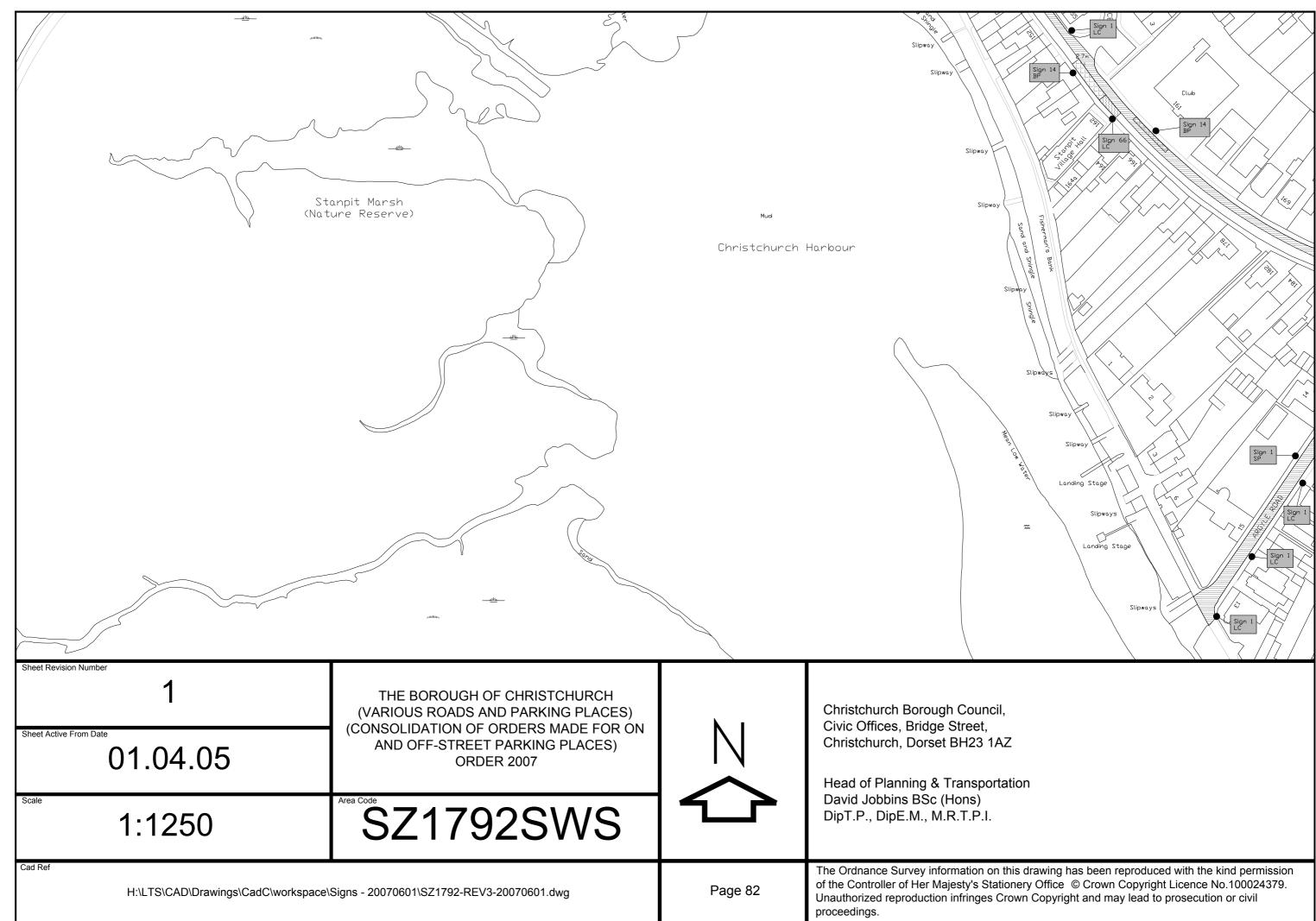
BERESF DRD GARDENS			
		20	
	1/2 1/2 1/2 1/2 1/2 1/2 1/2 1/2 1/2 1/2	34 95 95 95 95 95 95 95 95 95 95 95 95 95	
Sheet Revision Number	THE BOROUGH OF CHRISTCHURCH (VARIOUS ROADS AND PARKING PLACES) (CONSOLIDATION OF ORDERS MADE FOR ON		Christchurch Borough Council, Civic Offices, Bridge Street,
Sheet Active From Date 01.03.03	AND OFF-STREET PARKING PLACES) ORDER 2007		Christchurch, Dorset BH23 1AZ Head of Planning & Transportatio
<sup>Scale</sup> 1:1250	Area Code SZ1792NEN		David Jobbins BSc (Hons) DipT.P., DipE.M., M.R.T.P.I.
Cad Ref H:\LTS\CAD\Drawings\CadC\workspace	\Signs - 20070601\SZ1792-REV3-20070601.dwg	Page 79	The Ordnance Survey information on this of the Controller of Her Majesty's Statione Unauthorized reproduction infringes Crown proceedings.



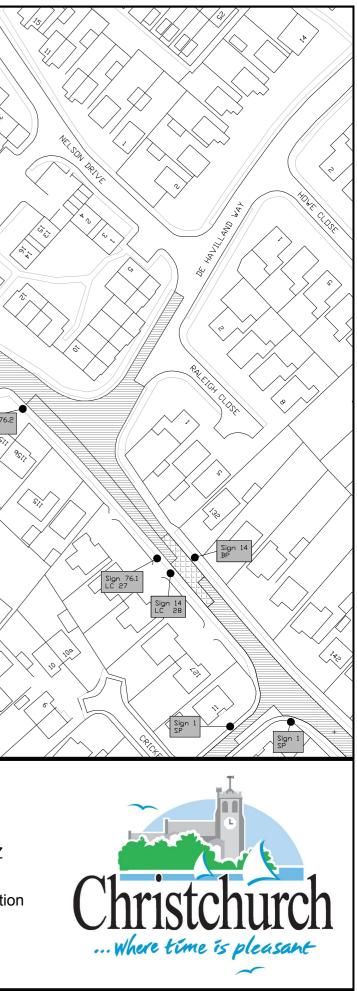
nis drawing has been reproduced with the kind permission onery Office © Crown Copyright Licence No.100024379. own Copyright and may lead to prosecution or civil



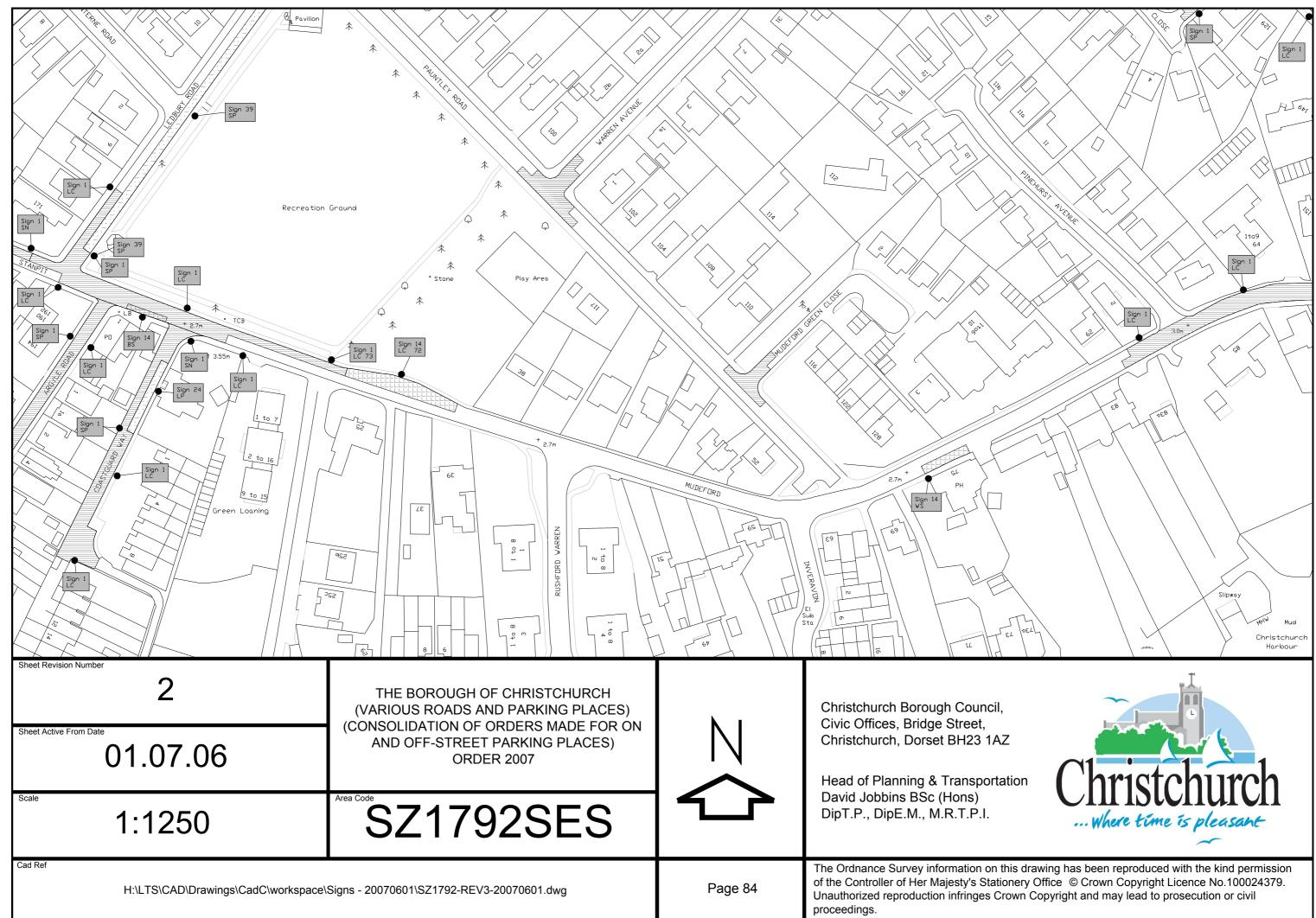


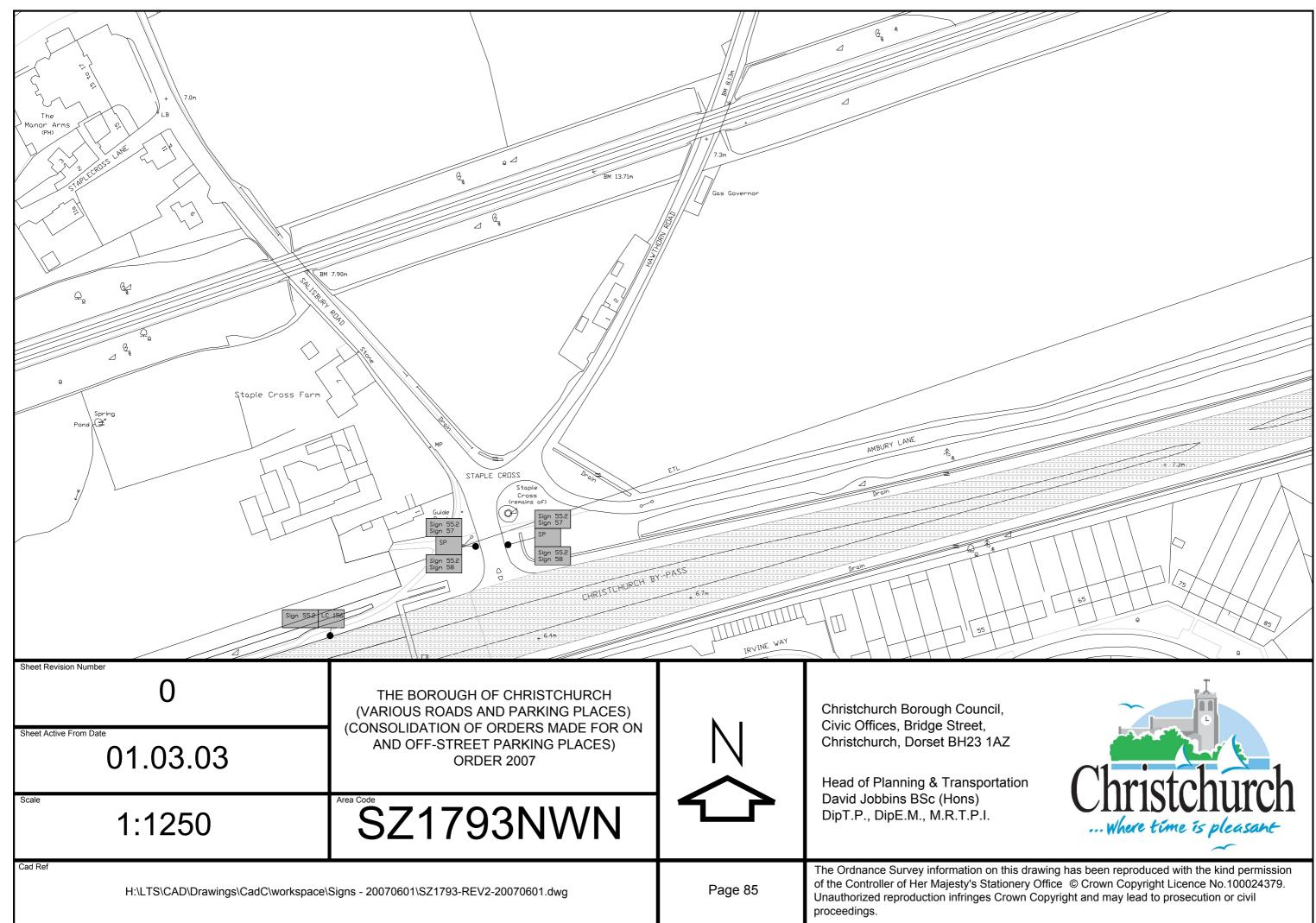


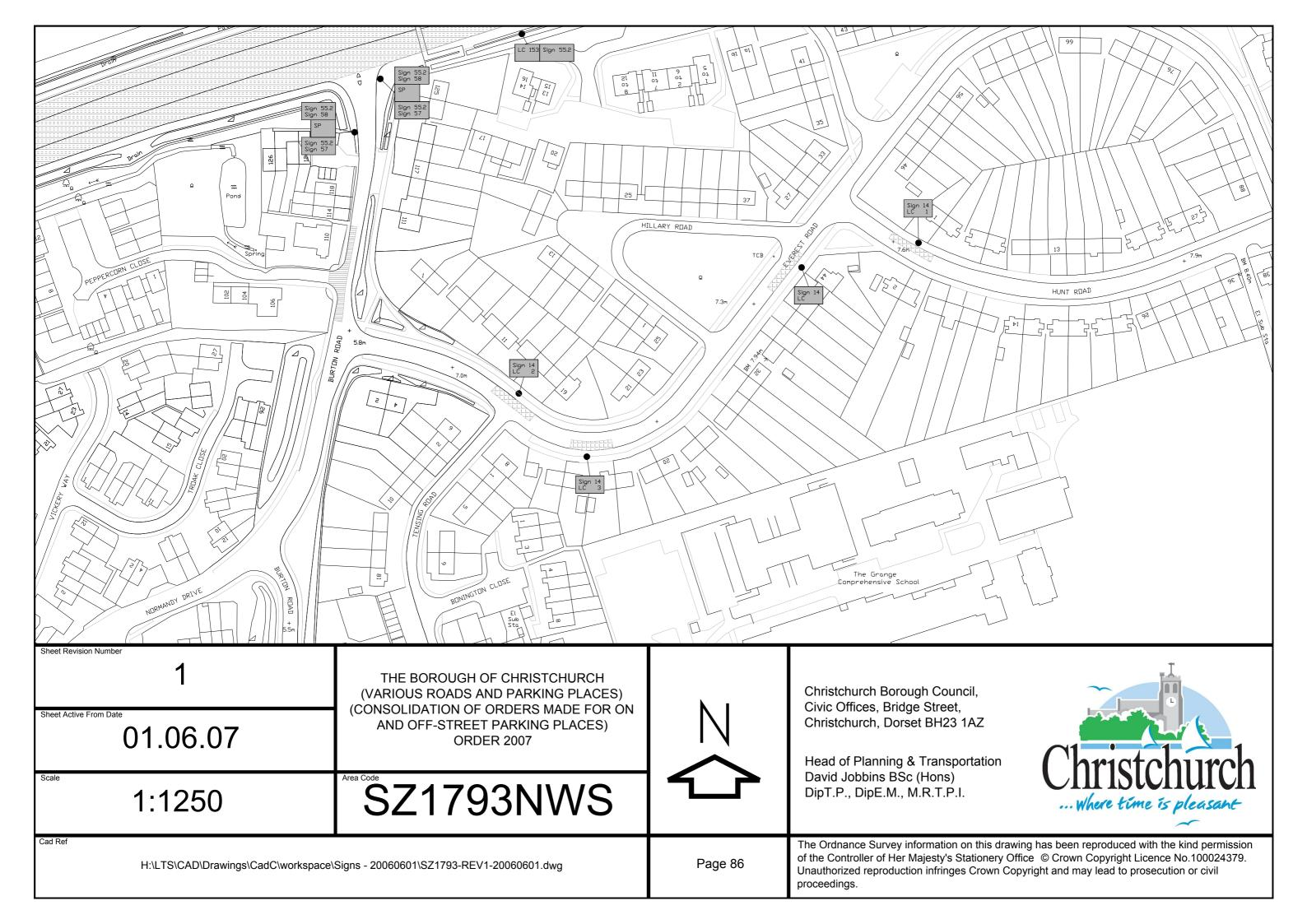
		Sign 14 B LB LB	5 5 5 5 5 5 5 5 5 5 5 5 5 5
			507 + 1017,1020 - 44,00 507 - 507,00 507
Sign 12 Sign 11 LC	Sign 12 Sp 12		Sub Sta
Sheet Revision Number 3 Sheet Active From Date 01.06.07	THE BOROUGH OF CHRISTCHURCH (VARIOUS ROADS AND PARKING PLACES) (CONSOLIDATION OF ORDERS MADE FOR ON AND OFF-STREET PARKING PLACES) ORDER 2007	$\sum$	Christchurch Borough Council, Civic Offices, Bridge Street, Christchurch, Dorset BH23 1AZ Head of Planning & Transportation
Scale 1:1250	Area Code SZ1792SEN		David Jobbins BSc (Hons) DipT.P., DipE.M., M.R.T.P.I.
Cad Ref H:\LTS\CAD\Drawings\CadC\workspace\	Signs - 20070601\SZ1792-REV3-20070601.dwg	Page 83	The Ordnance Survey information on this of the Controller of Her Majesty's Stationer Unauthorized reproduction infringes Crown proceedings.

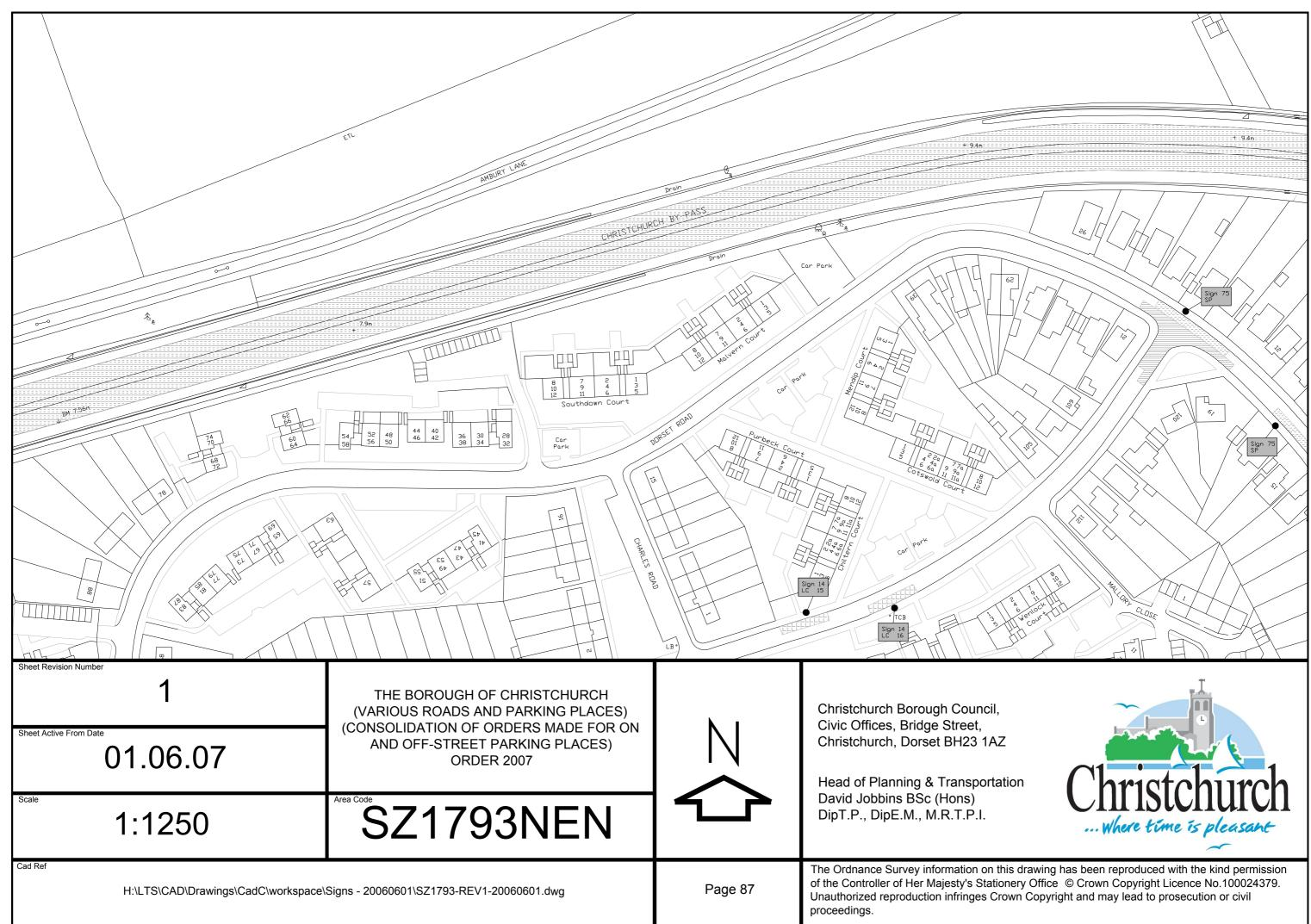


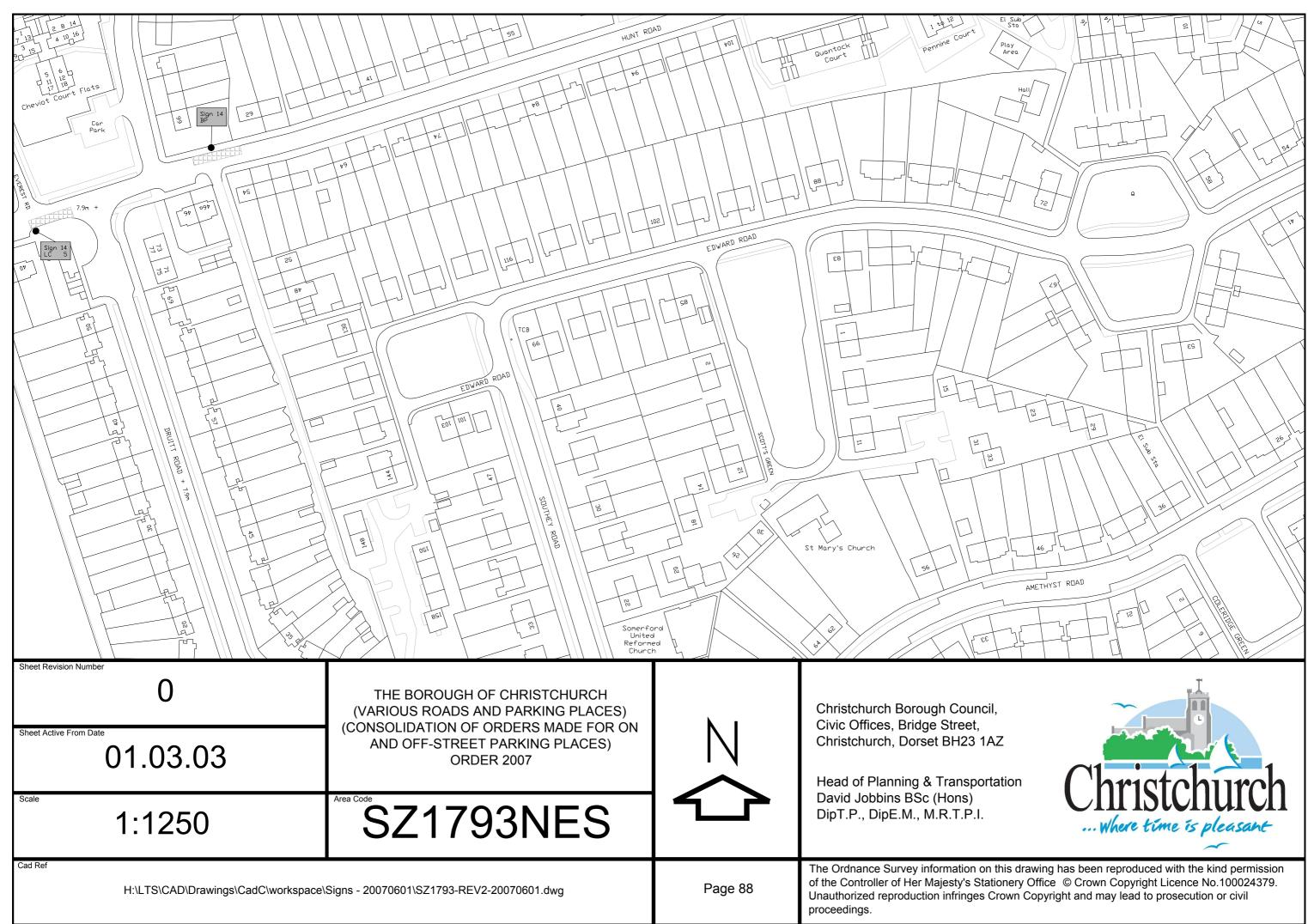
nis drawing has been reproduced with the kind permission onery Office © Crown Copyright Licence No.100024379. own Copyright and may lead to prosecution or civil

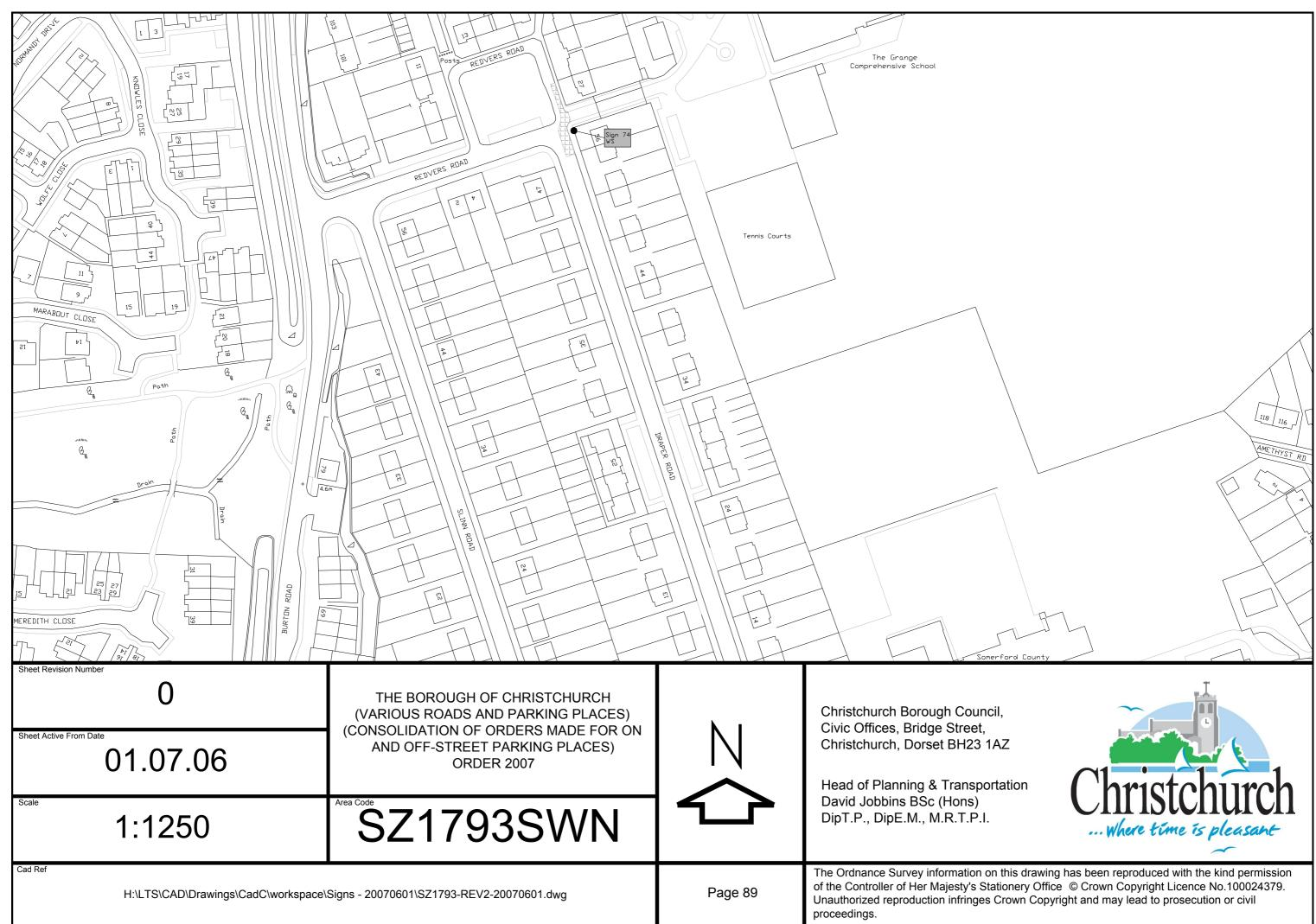


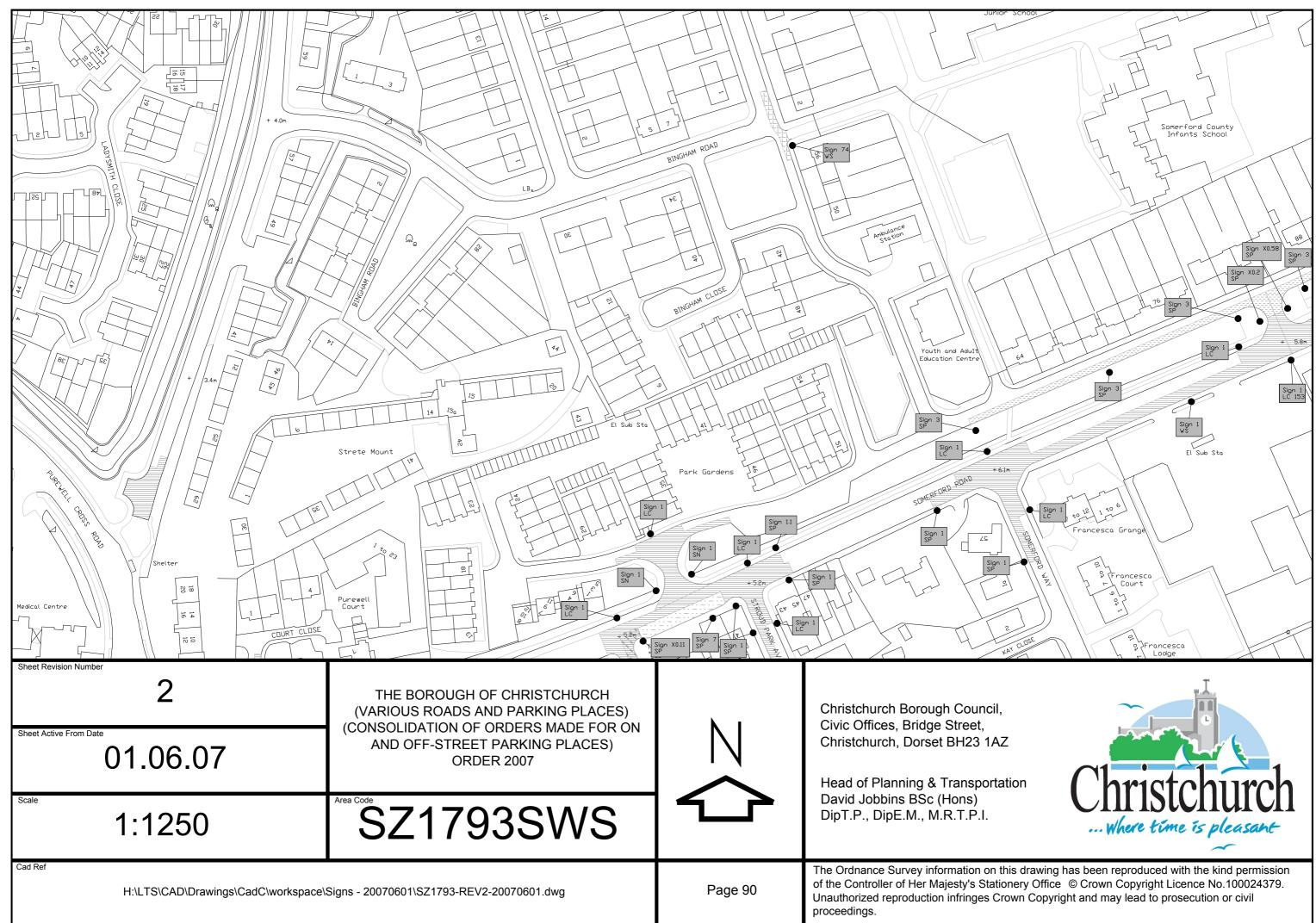


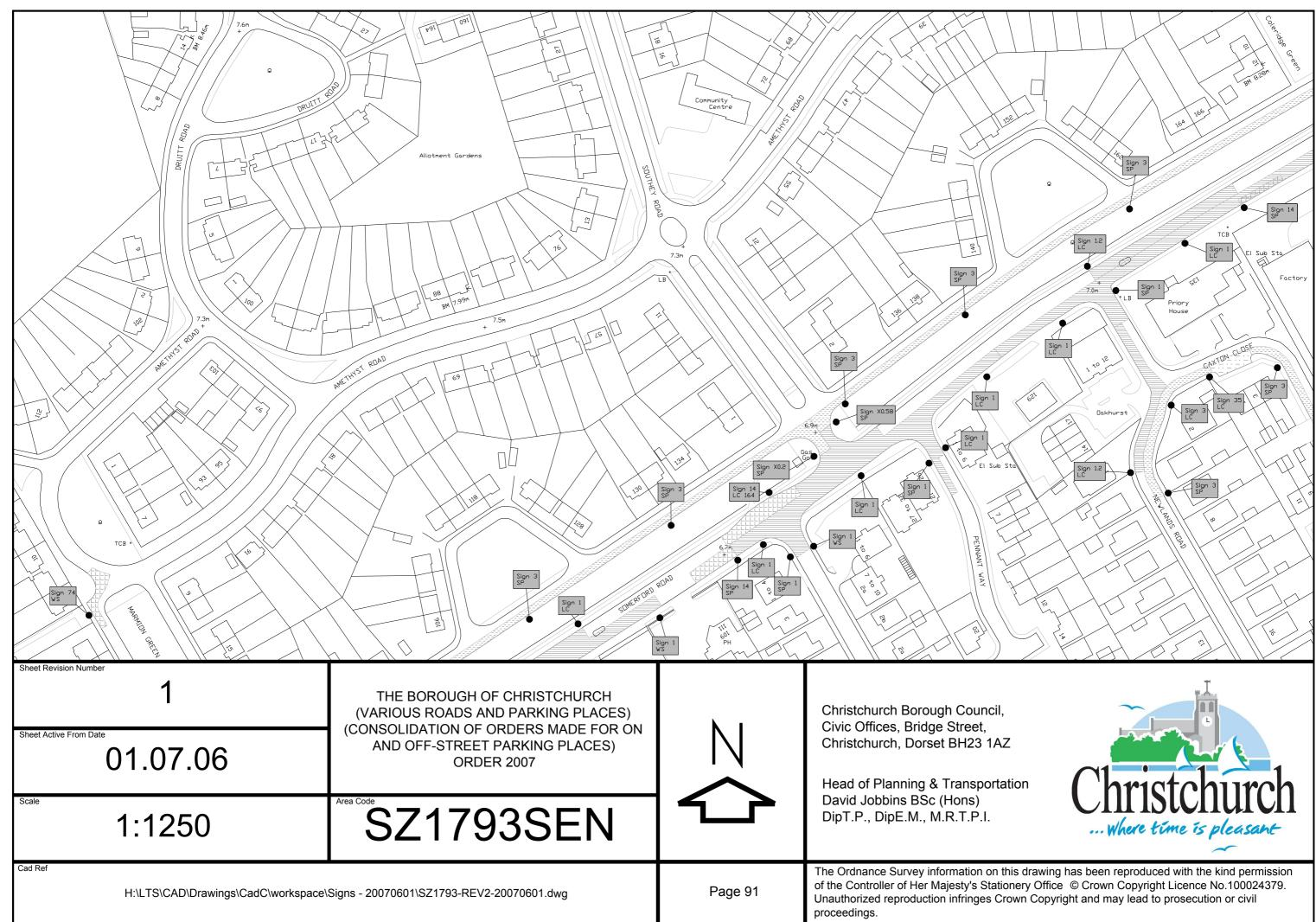


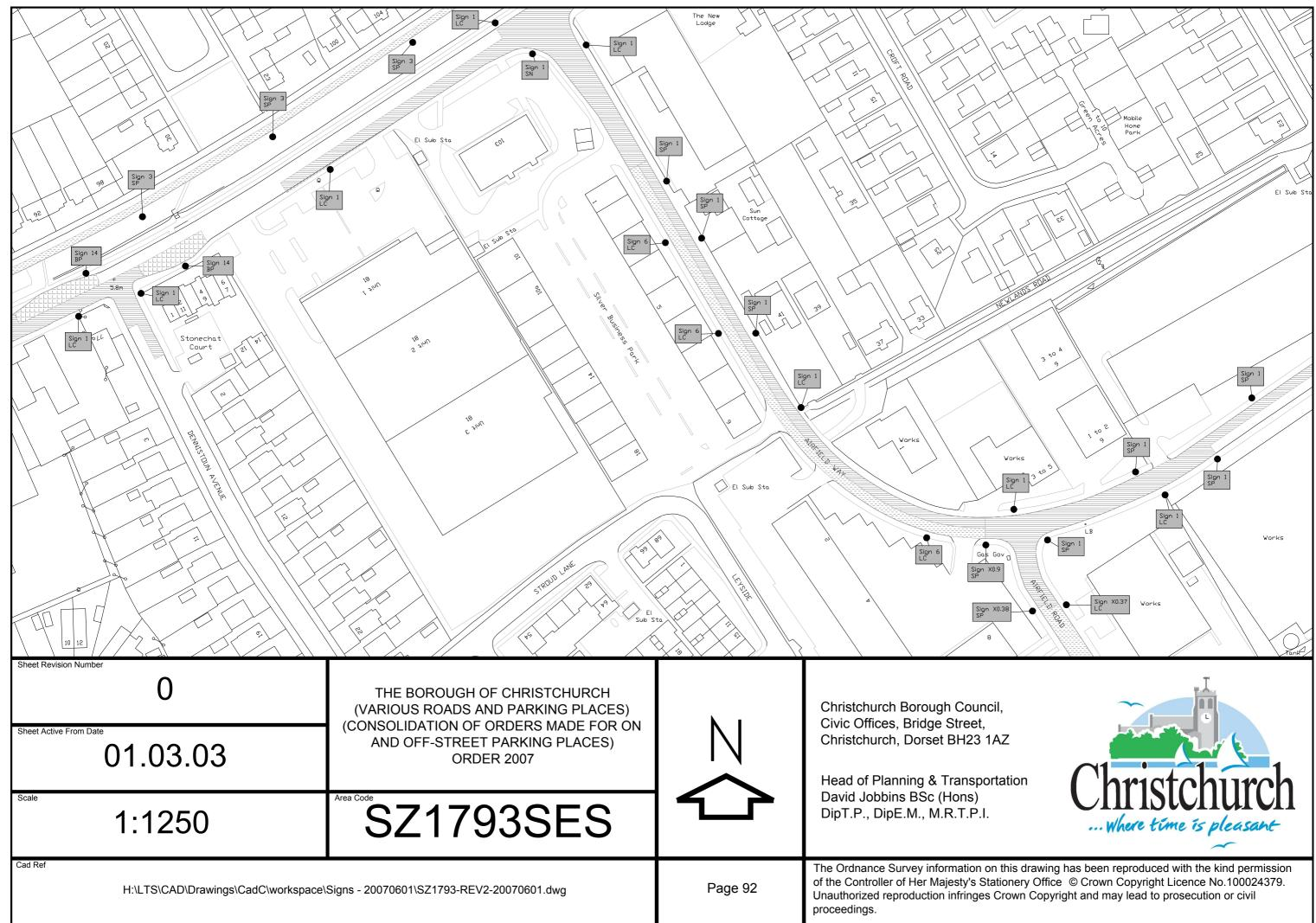




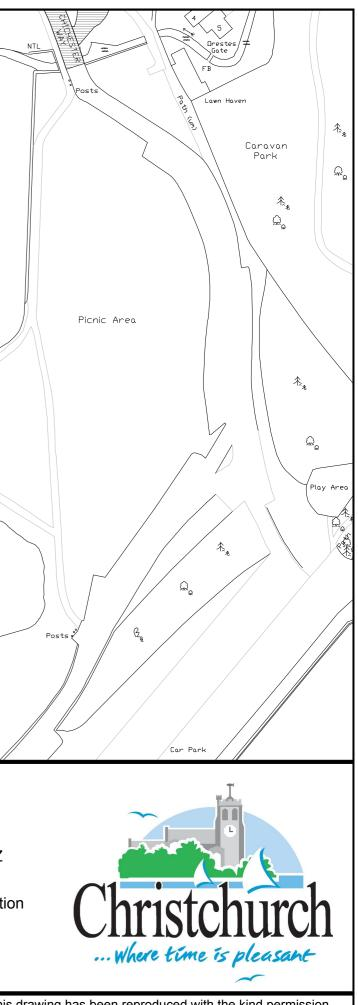








Mud MHW Mud ,		Landing Stage	Marsh Bure Brook
Shingle			Marsh
	=	Mud	
Christchurch Harb	our		
Mud			the on this to the
Sheet Revision Number	THE BOROUGH OF CHRISTCHURCH (VARIOUS ROADS AND PARKING PLACES)		Christchurch Borough Council, Civic Offices, Bridge Street,
Sheet Active From Date 01.03.03	(CONSOLIDATION OF ORDERS MADE FOR ON AND OFF-STREET PARKING PLACES) ORDER 2007		Christchurch, Dorset BH23 1AZ Head of Planning & Transportati
<sup>Scale</sup> 1:1250	Area Code SZ1891NWN		David Jobbins BSc (Hons) DipT.P., DipE.M., M.R.T.P.I.
Cad Ref H:\LTS\CAD\Drawings\CadC\workspace\	Signs - 20070601\SZ1891-REV0-20070601.dwg	Page 93	The Ordnance Survey information on thi of the Controller of Her Majesty's Station Unauthorized reproduction infringes Cro proceedings.

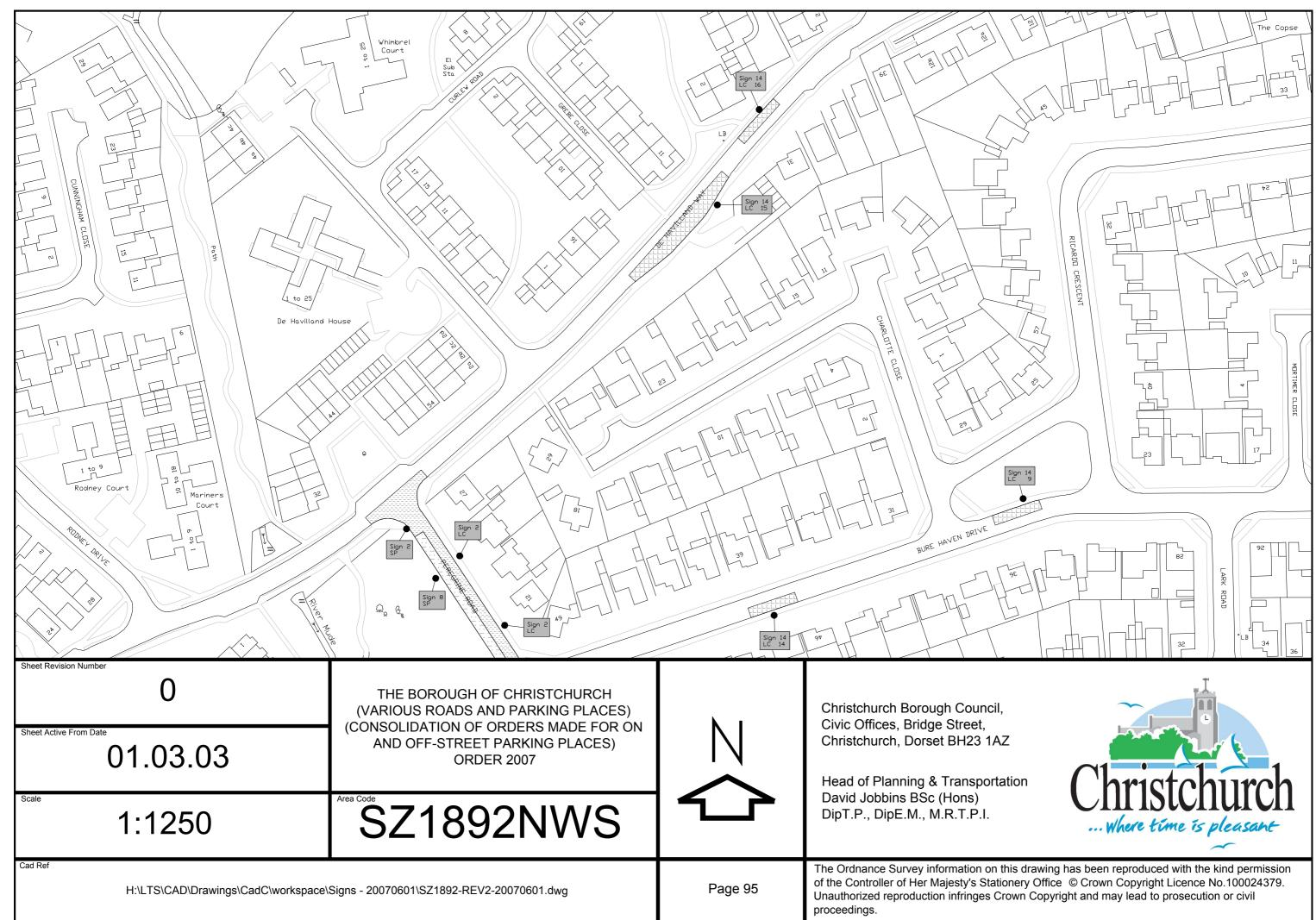


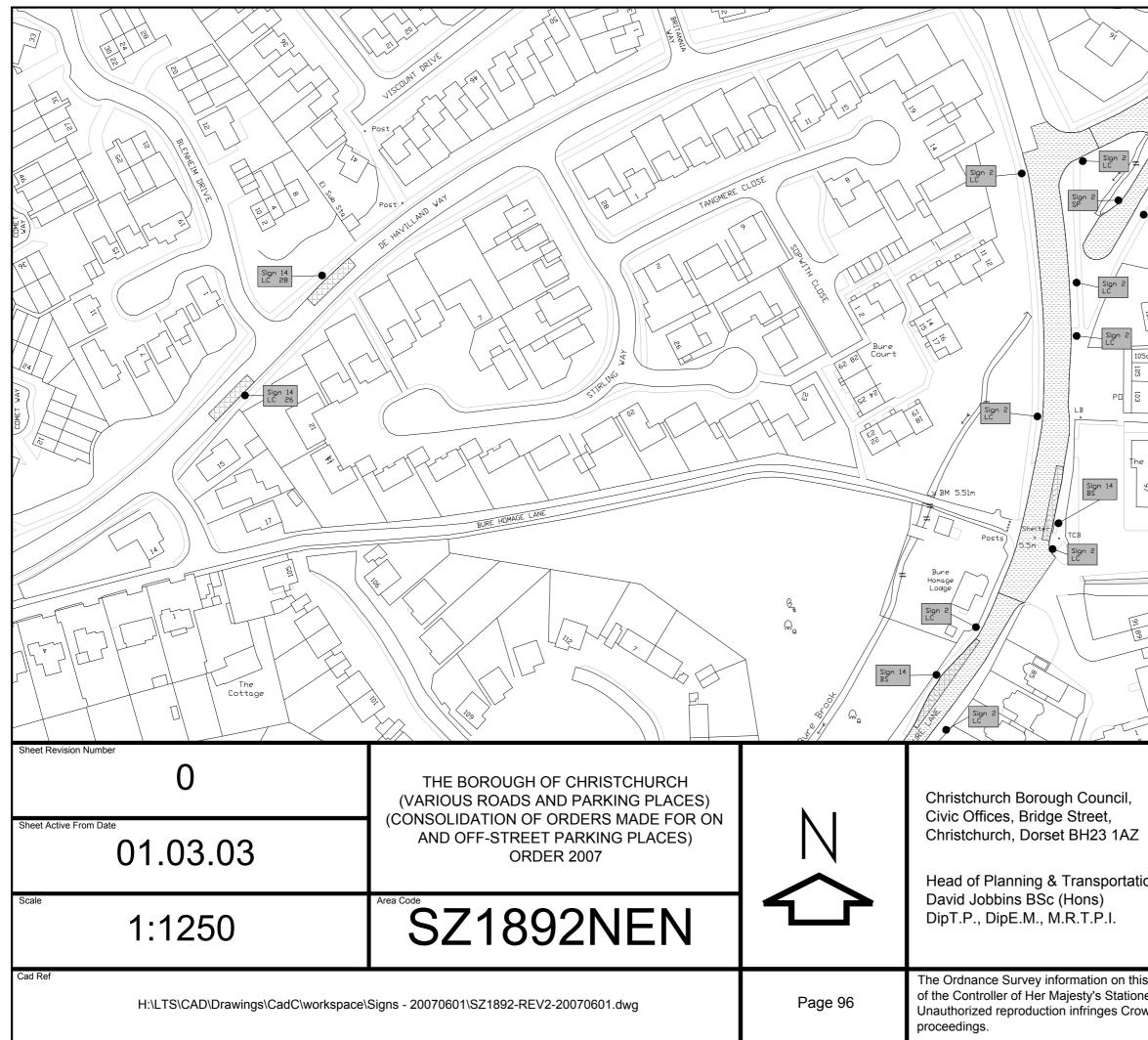
his drawing has been reproduced with the kind permission onery Office © Crown Copyright Licence No.100024379. own Copyright and may lead to prosecution or civil

$\begin{array}{c} 1 \\ 1 \\ 1 \\ 1 \\ 1 \\ 2 \\ 2 \\ 2 \\ 2 \\ 2 \\$	r Beaver Industrial Estate		
Sheet Revision Number O Sheet Active From Date 01.03.03	THE BOROUGH OF CHRISTCHURCH (VARIOUS ROADS AND PARKING PLACES) (CONSOLIDATION OF ORDERS MADE FOR ON AND OFF-STREET PARKING PLACES) ORDER 2007	Ν	Christchurch Borough Council, Civic Offices, Bridge Street, Christchurch, Dorset BH23 1AZ
<sup>Scale</sup> 1:1250	Area Code SZ1892NWN		Head of Planning & Transportatio David Jobbins BSc (Hons) DipT.P., DipE.M., M.R.T.P.I.
Cad Ref H:\LTS\CAD\Drawings\CadC\workspace\	Signs - 20070601\SZ1892-REV2-20070601.dwg	Page 94	The Ordnance Survey information on this of the Controller of Her Majesty's Statione Unauthorized reproduction infringes Crown proceedings.



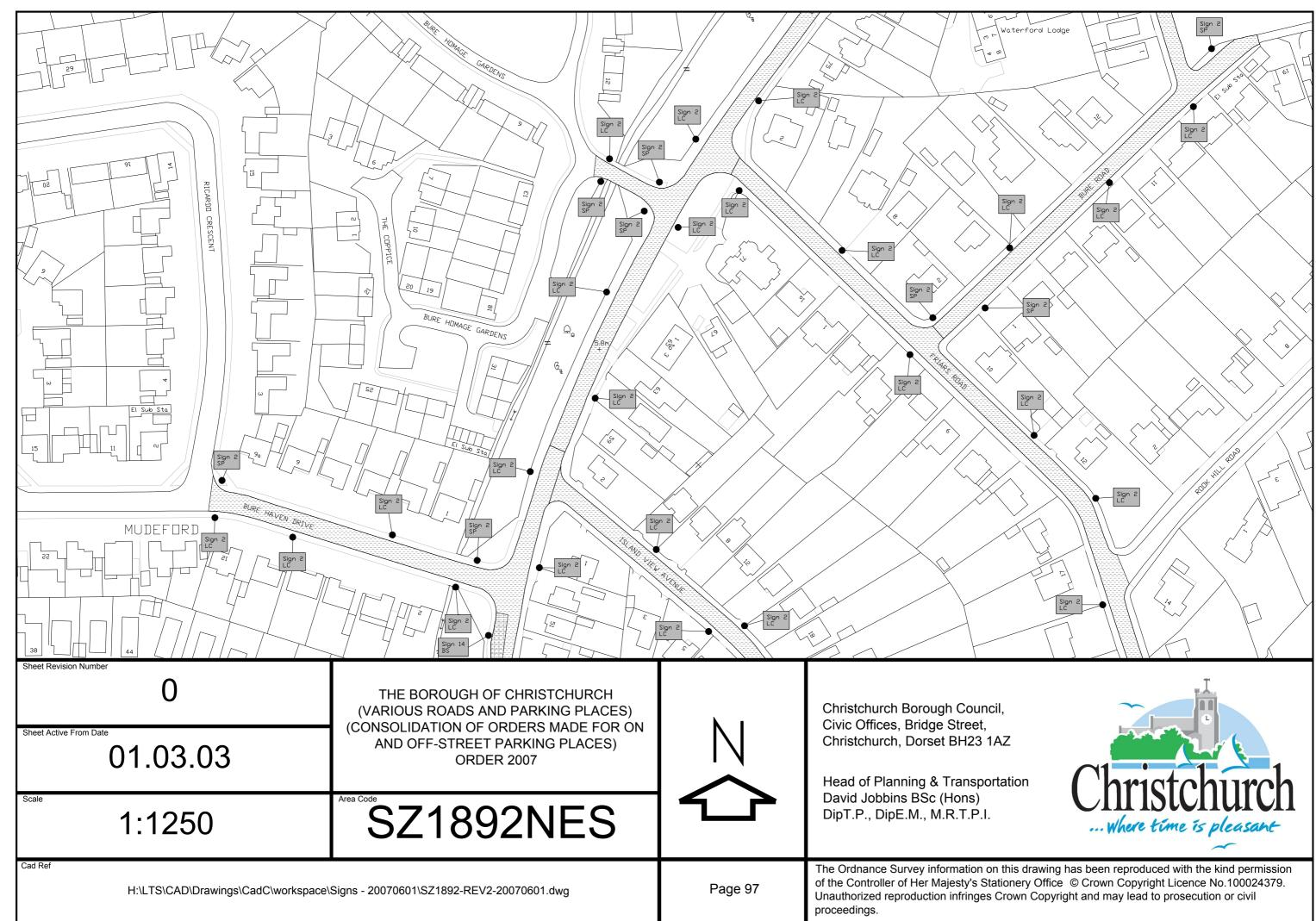
nis drawing has been reproduced with the kind permission onery Office © Crown Copyright Licence No.100024379. own Copyright and may lead to prosecution or civil

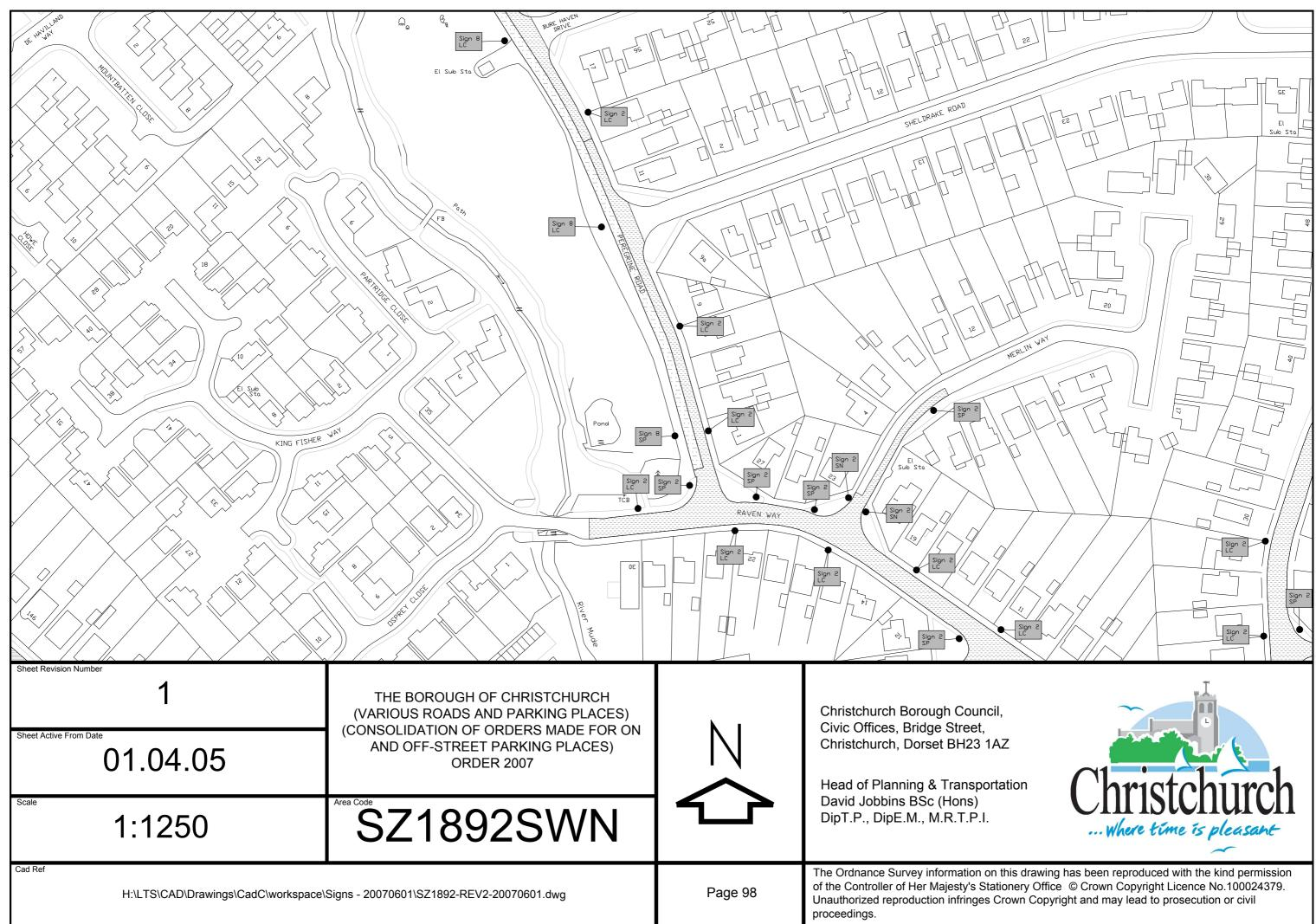


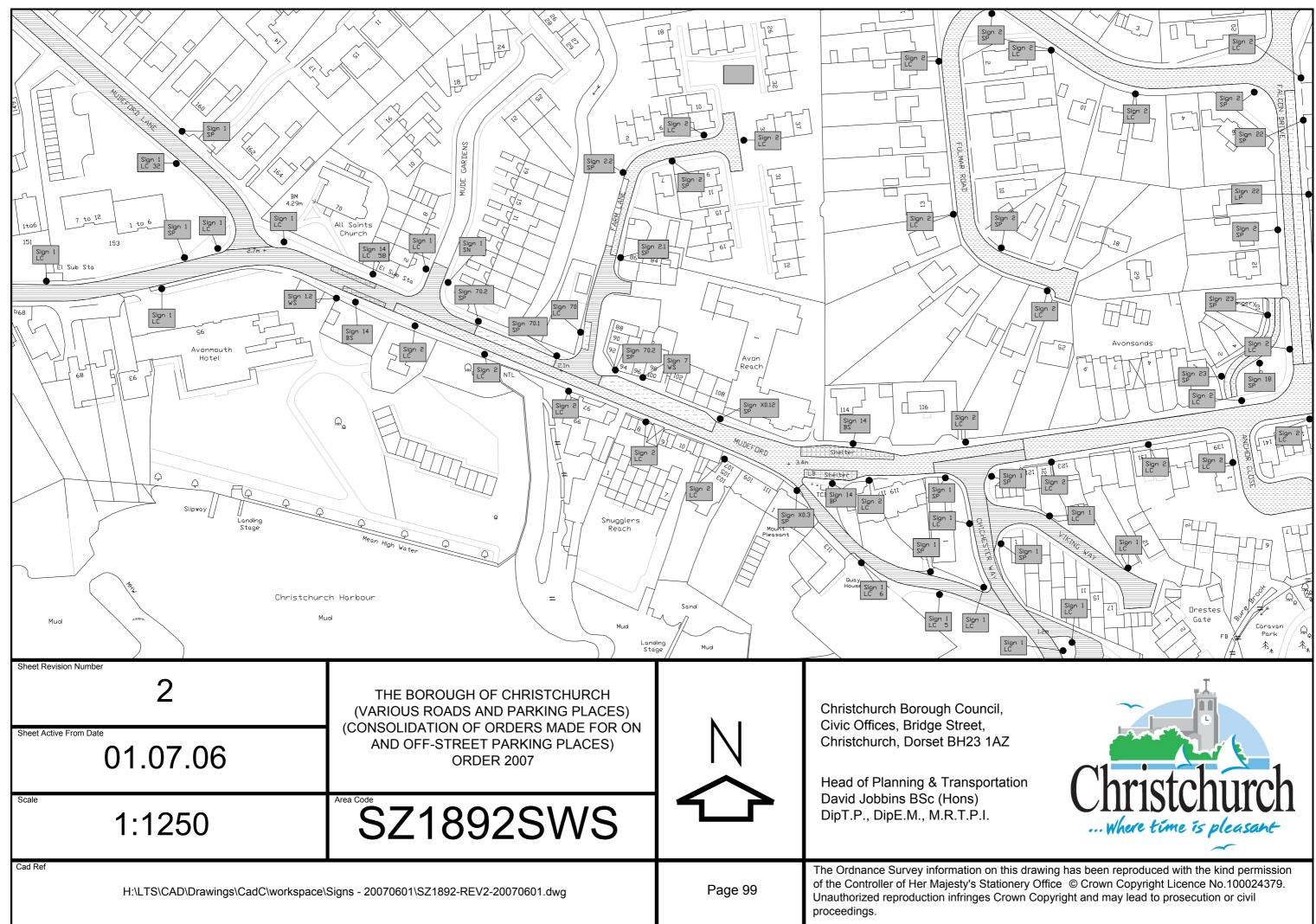


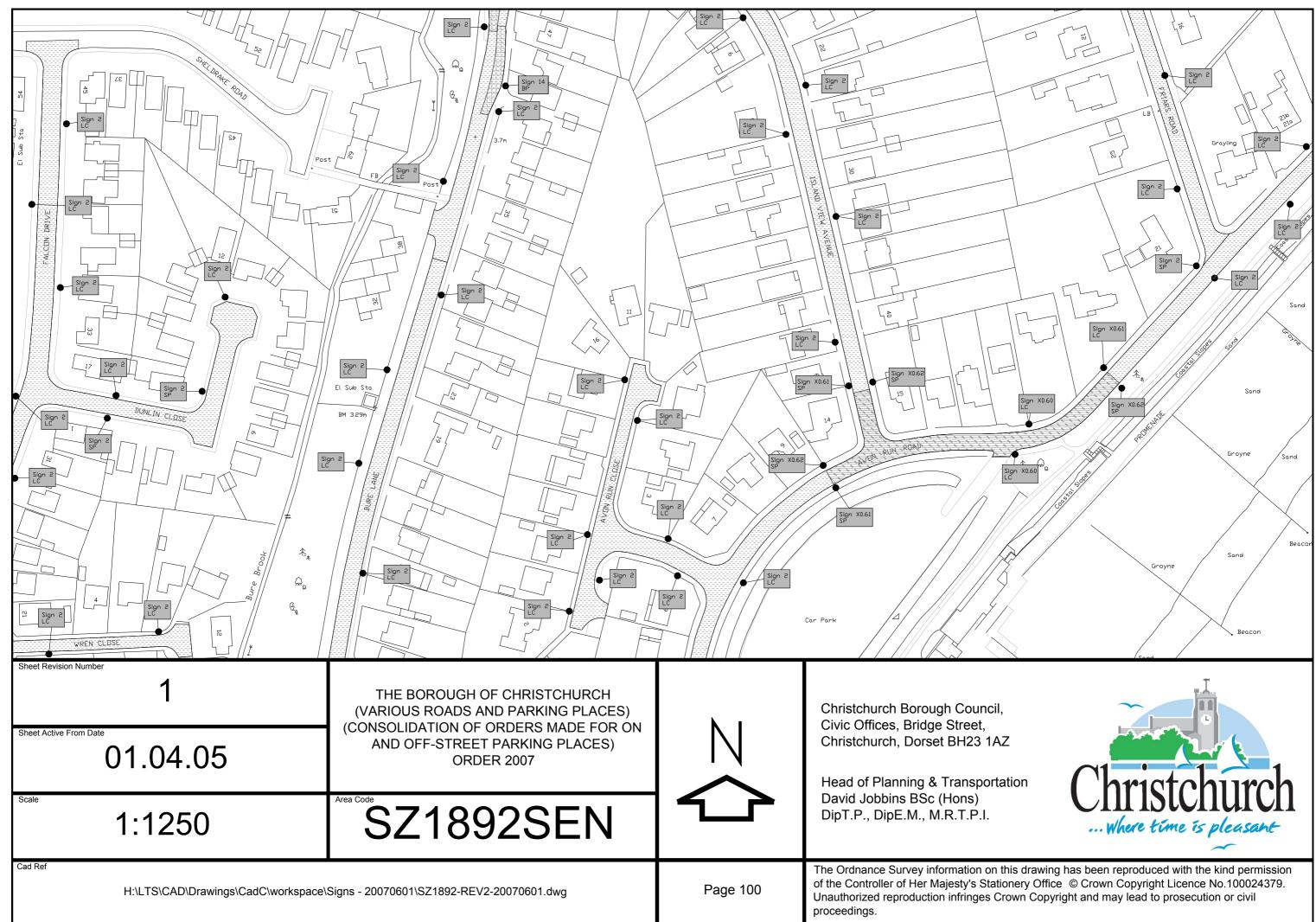
	///		1	//	
				$/\!\!/\!\!\sim$	$\not $
Sign 2 LC					$\sum$
	Sign 2	$\mathbb{N}$	Sign 2		Sion 2
BURE	Sign 2 4 LC	$\gg$	$\land$		Sign 2 LC
~~~					
x 4	Sign 2 SP	Le L	43 Z		
	SP Nº	56 Stop		>/	
$\sim$			$\times$		
		$\prod$			Sign 2
Sign 2 SP	> \ \ \ \ \ \ \ \ \ \ \ \ \ \ \ \ \ \ \	· []		XX	
~~~~~~~~~~~~~~~~~~~~~~~~~~~~~~~~~~~~~~			TITI	$\setminus \hat{\mathcal{A}}$	
15 00		Ш	50	$\times$	
$\Box$		1			$\checkmark$
10		\	51		
	BUR	//	14 13		
	10 5 8	n PHRX			
	41 45	// //		H	\
					-
	6.9				_
L			Pond	)   <sup>2</sup>	23
Sandpiper (PH)		1		S.F.	
97		34	1 100		$\square$
╶ၣ	- L				
		10			
		ΠĹ		TT	
		T	FIL	H T	Idrt
		d [		4	
7	T A	4		Sign LC	2
		H			
			AL DE		
\	Sign 2 LC	BI	IRE CLASE		
69			Sign 2 LC		
Hotel					
			<b>T</b>		
			L		
				4	
on		4.04	tala		
	Chr	IS	(n)	III	
		IU		MI	
	When	re tù	ne is pl	leasa	ht
o drowing	has been repr				

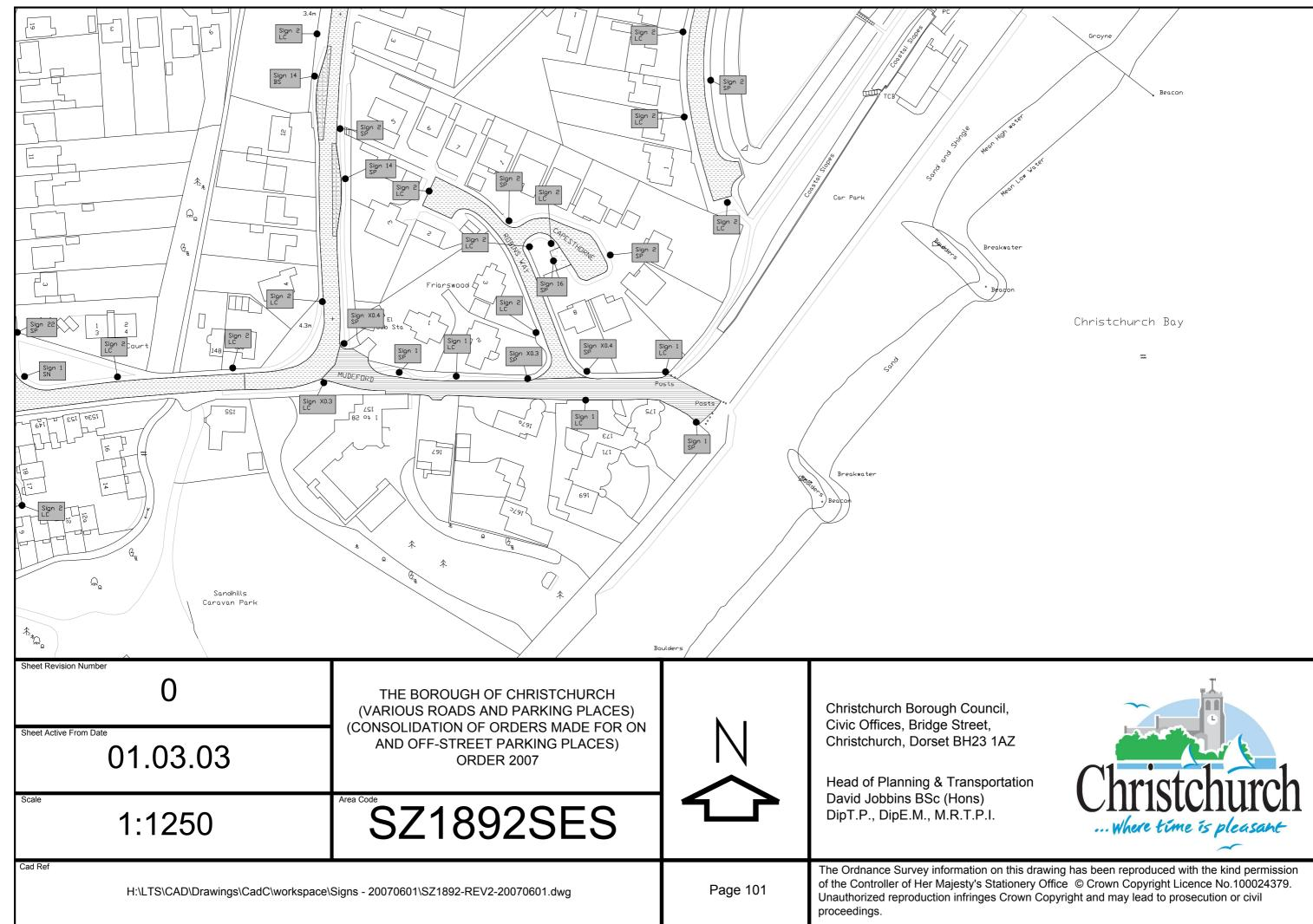
The Ordnance Survey information on this drawing has been reproduced with the kind permission of the Controller of Her Majesty's Stationery Office © Crown Copyright Licence No.100024379. Unauthorized reproduction infringes Crown Copyright and may lead to prosecution or civil

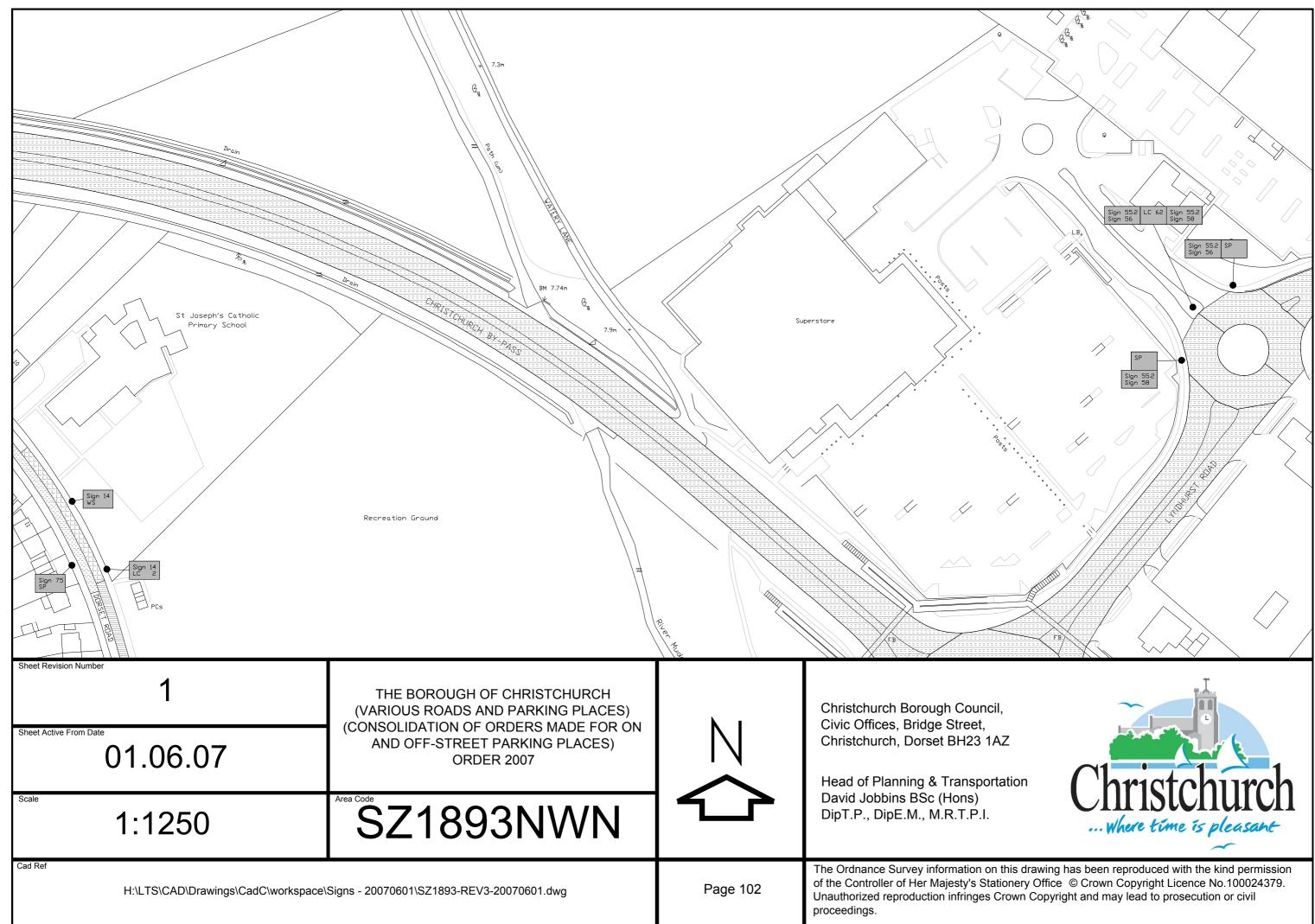


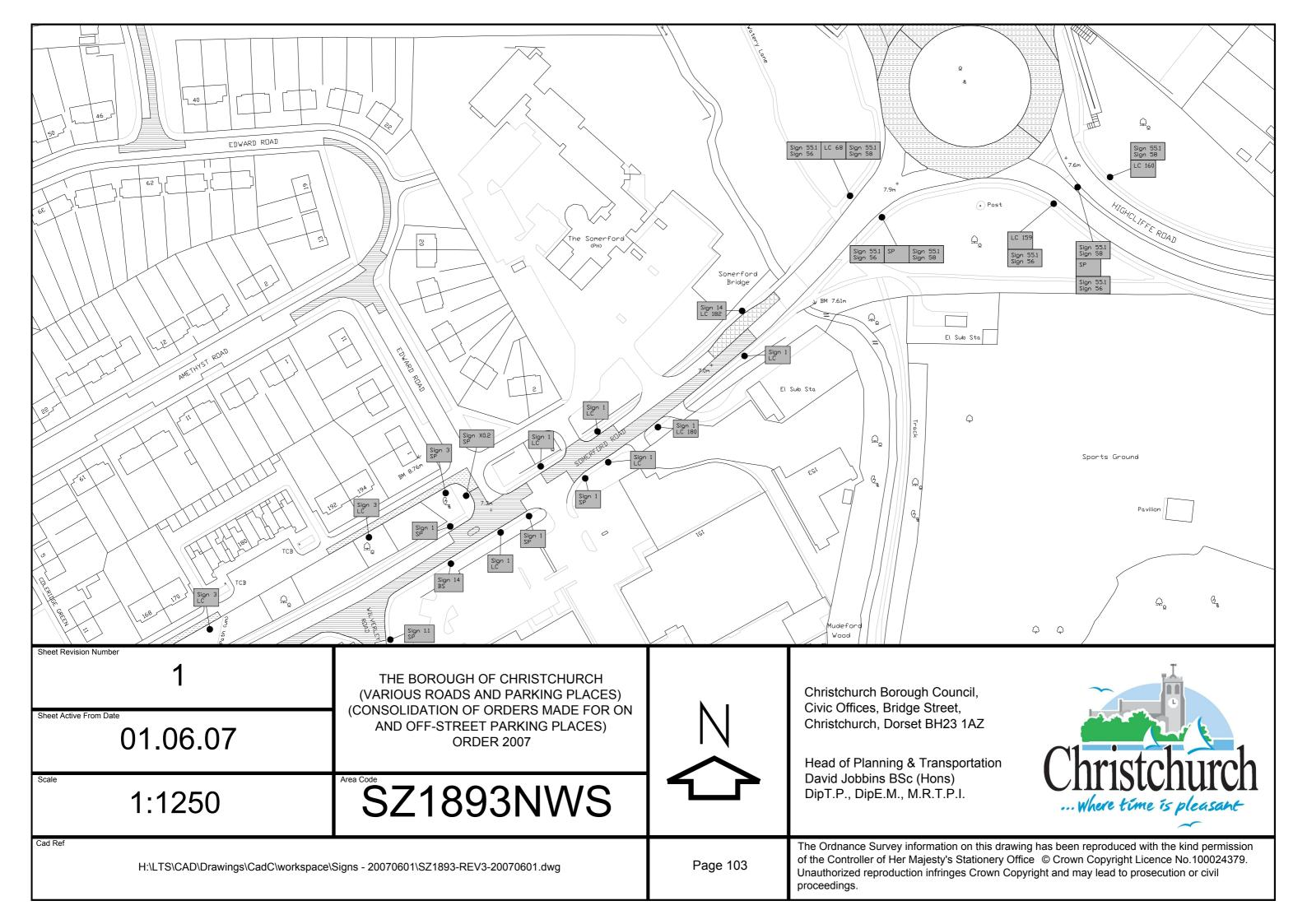


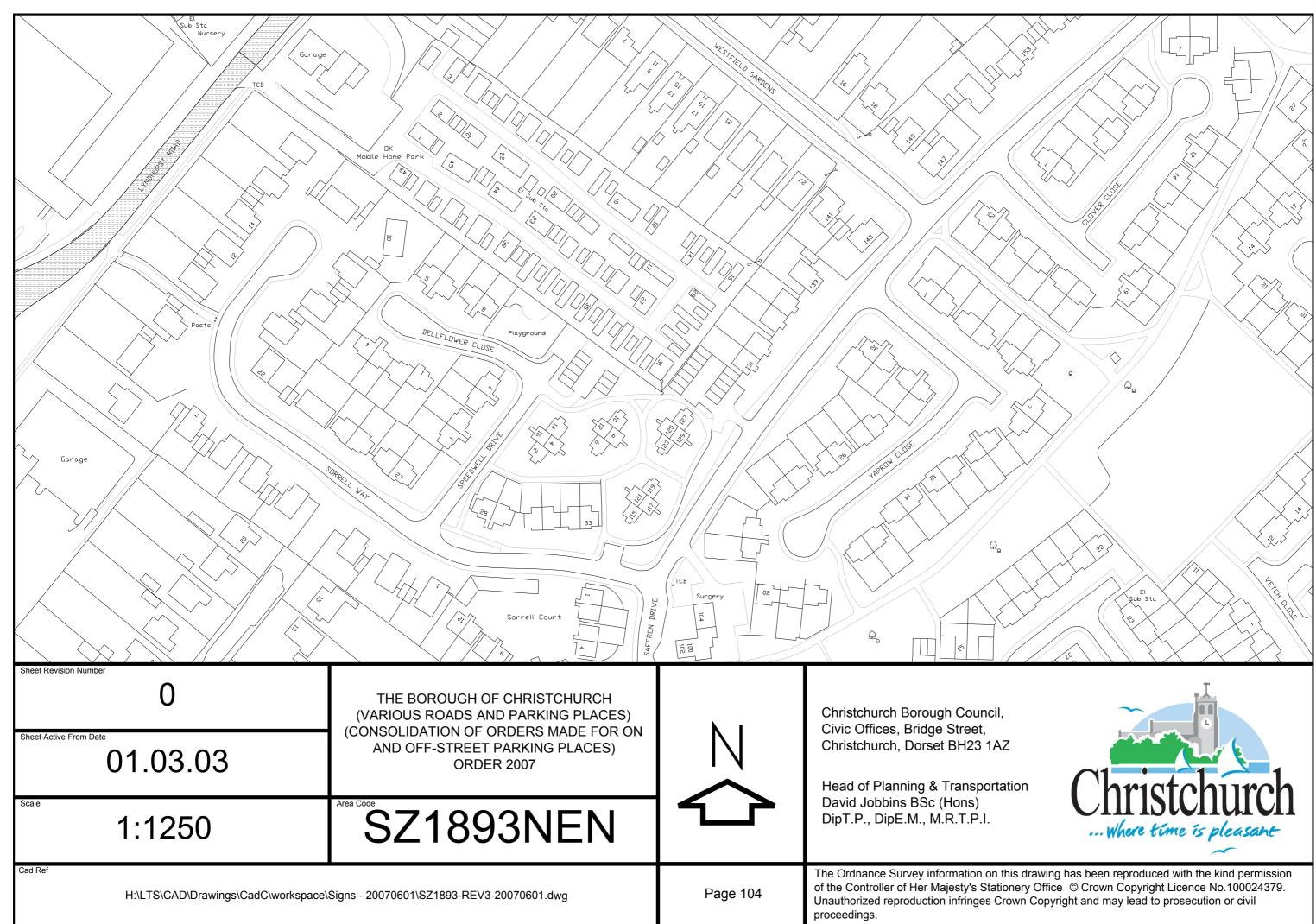


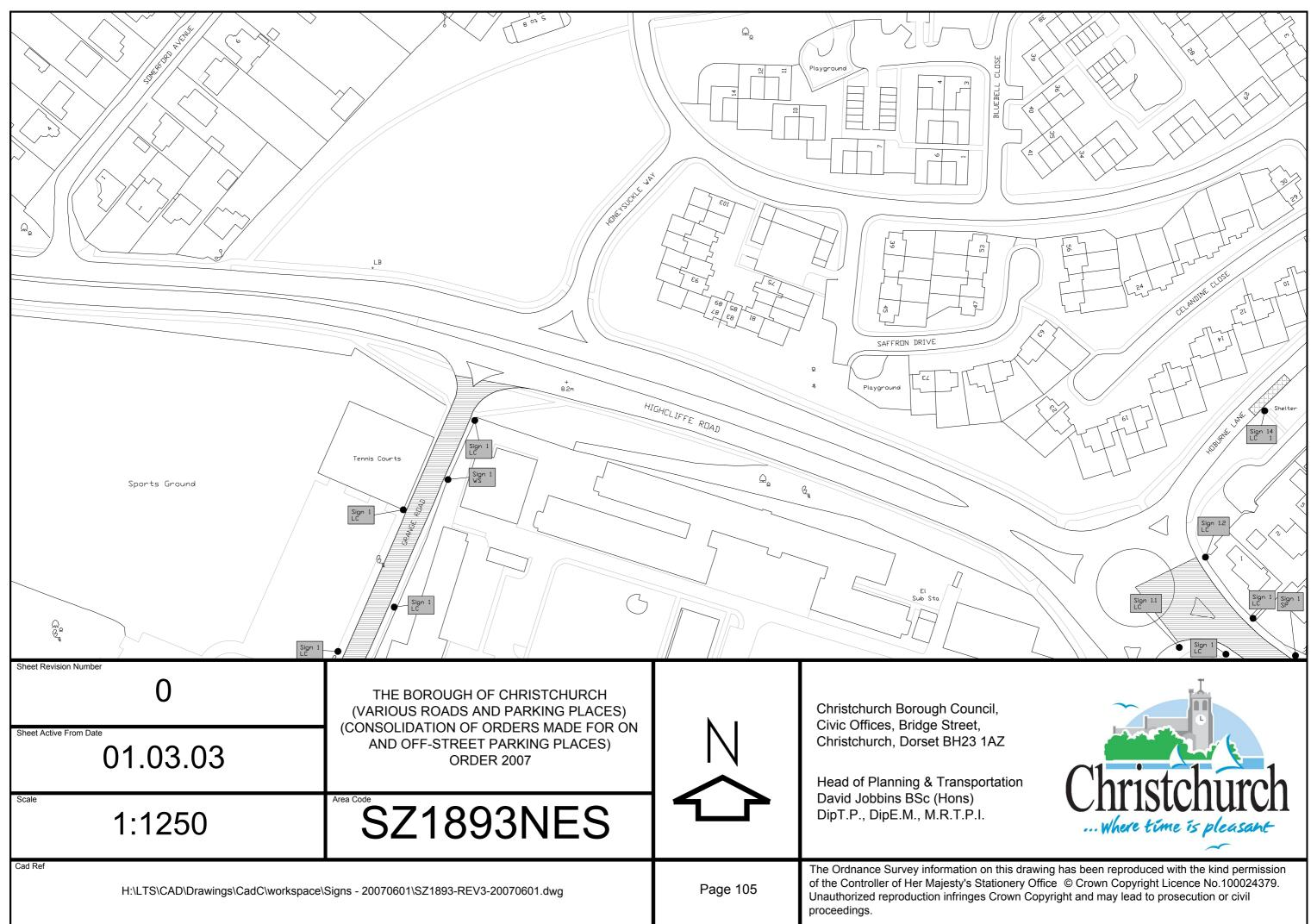


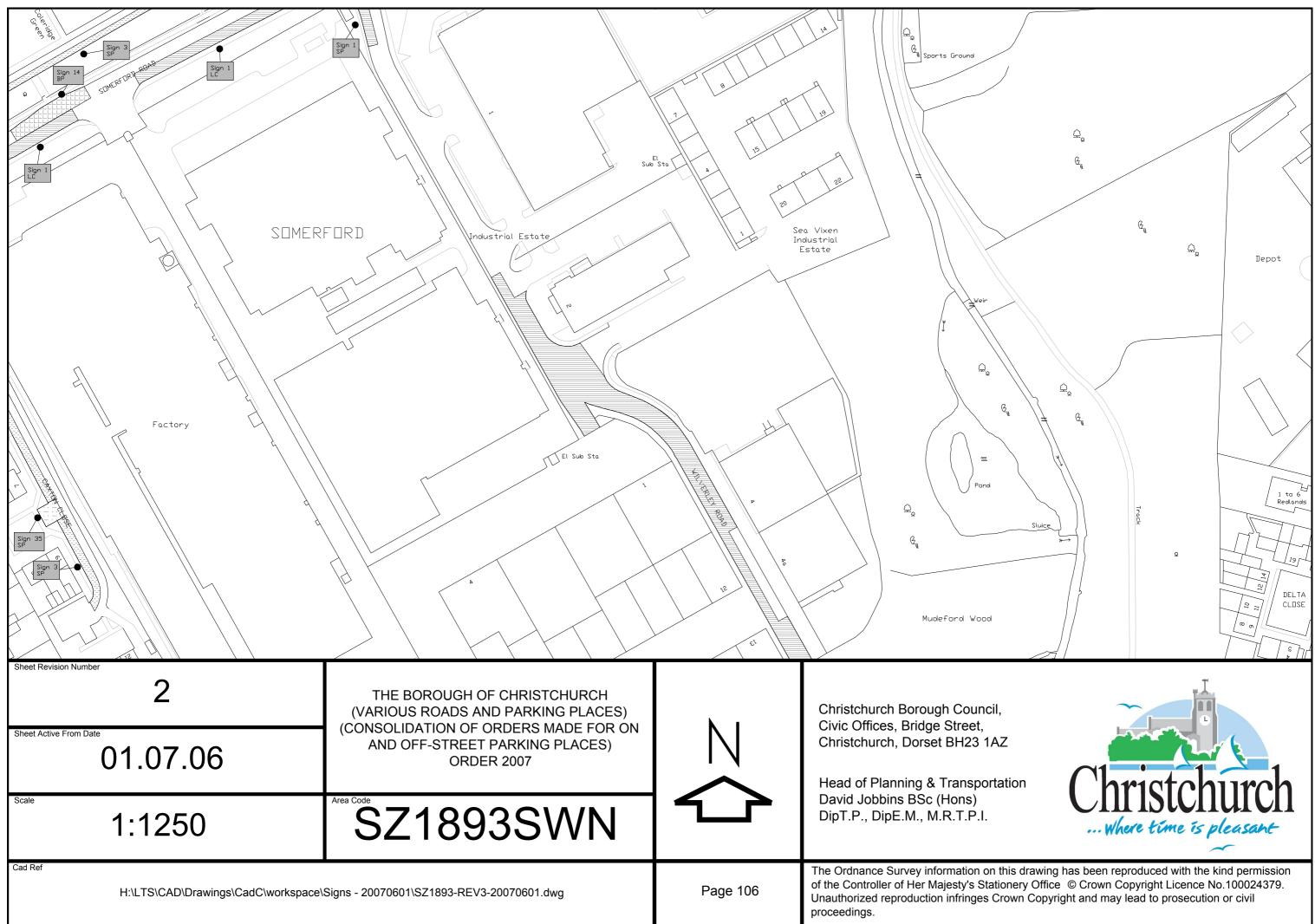


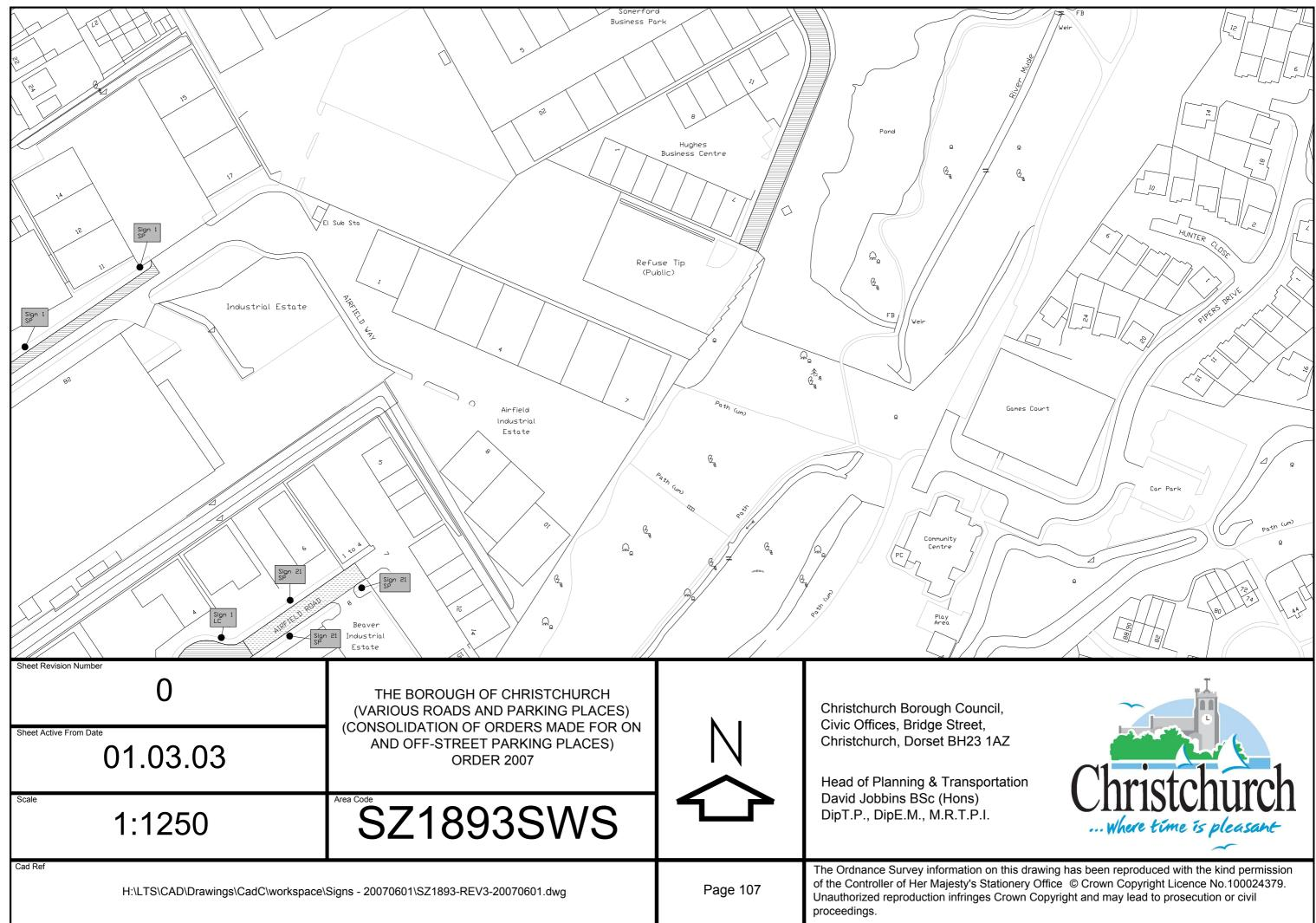


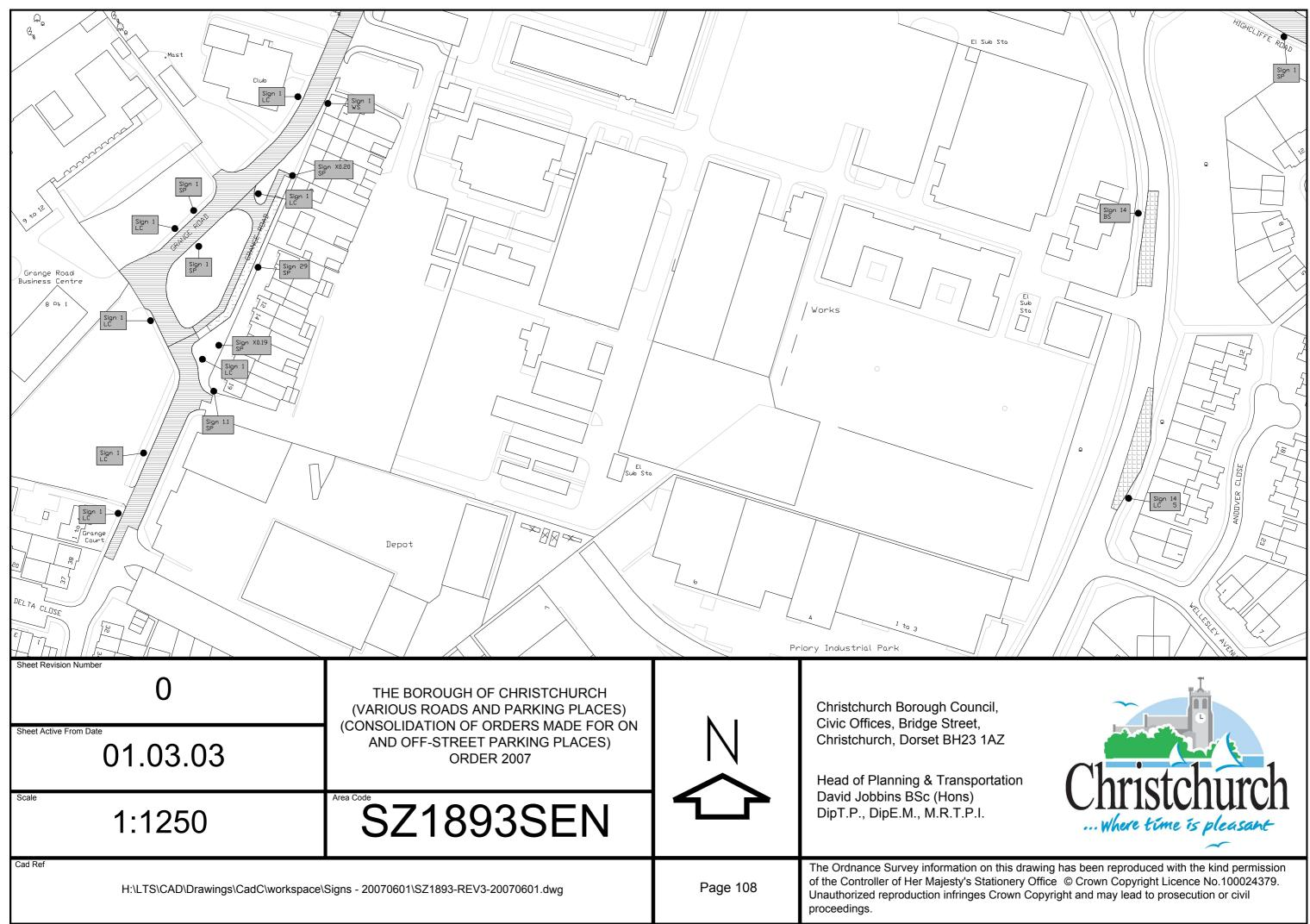


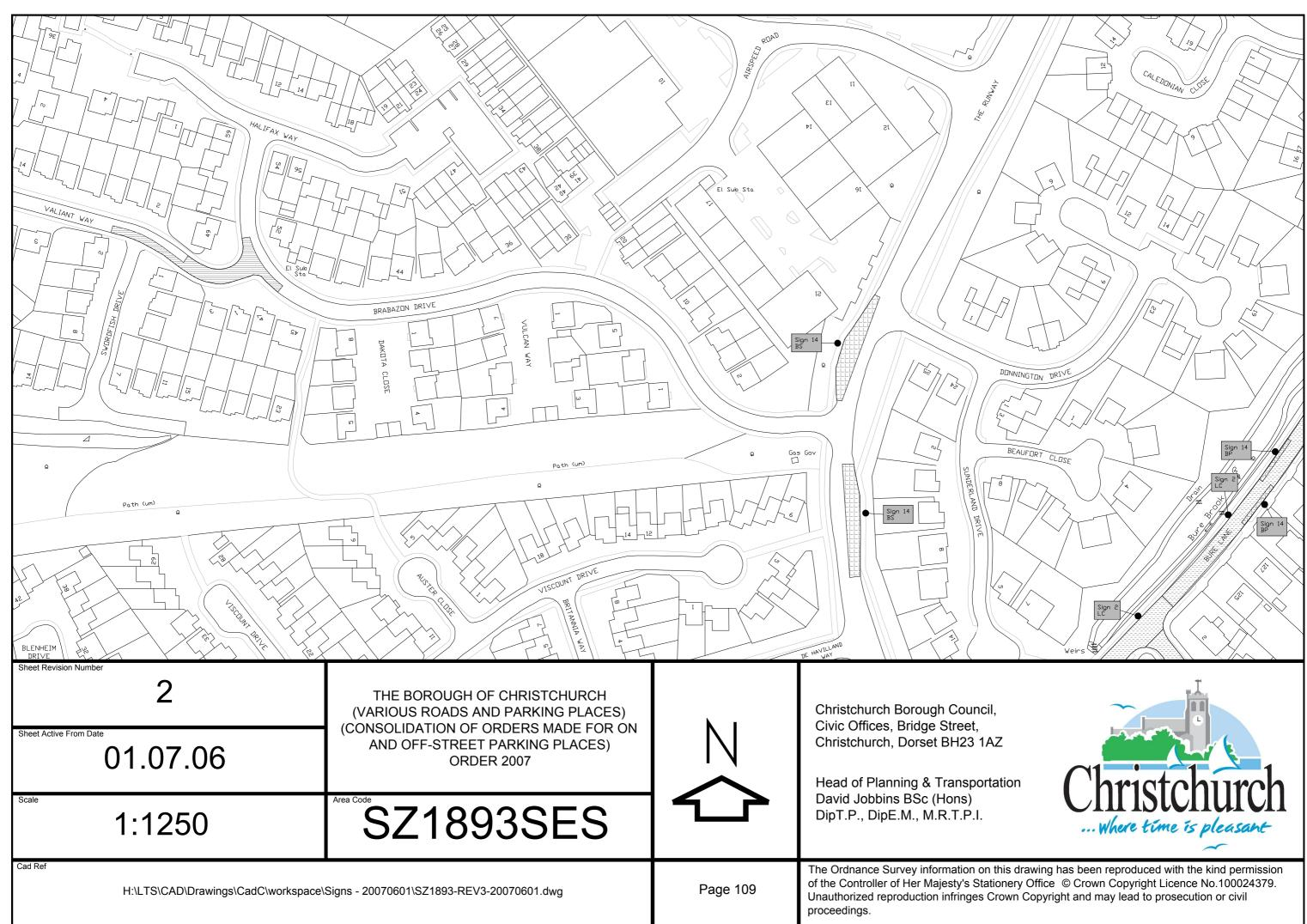




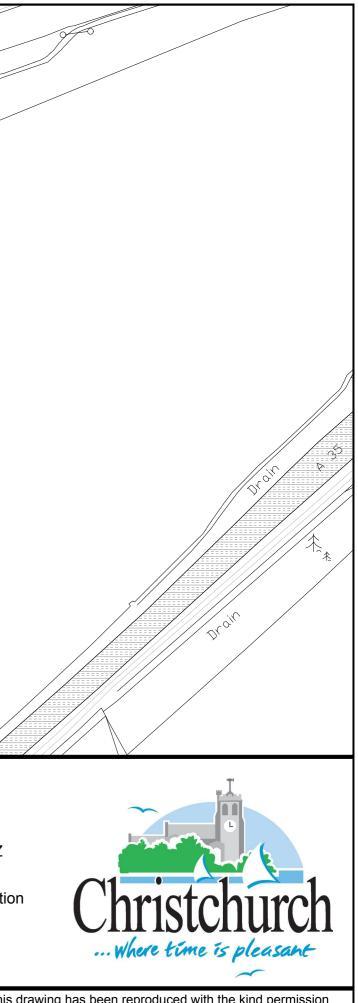


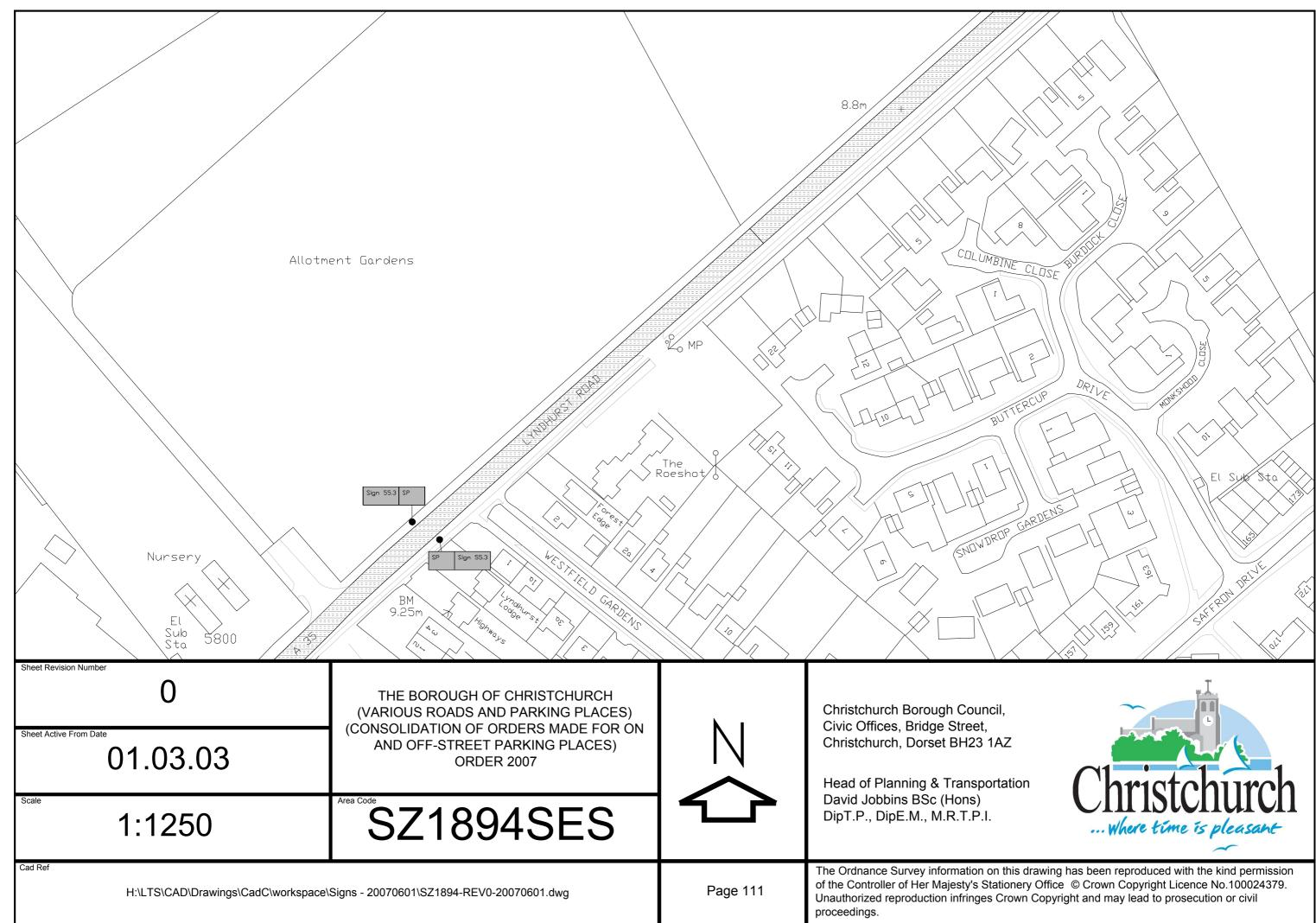


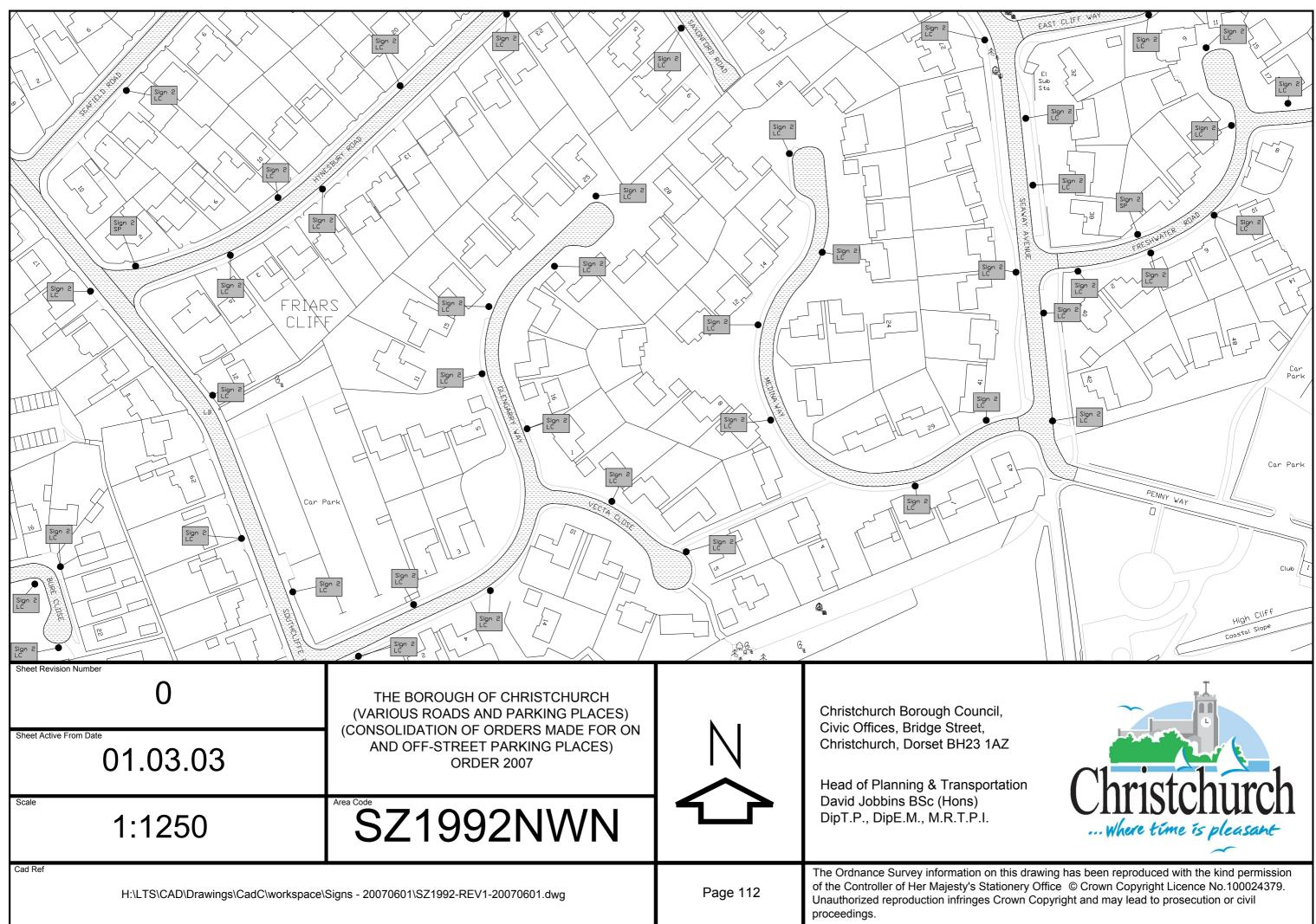


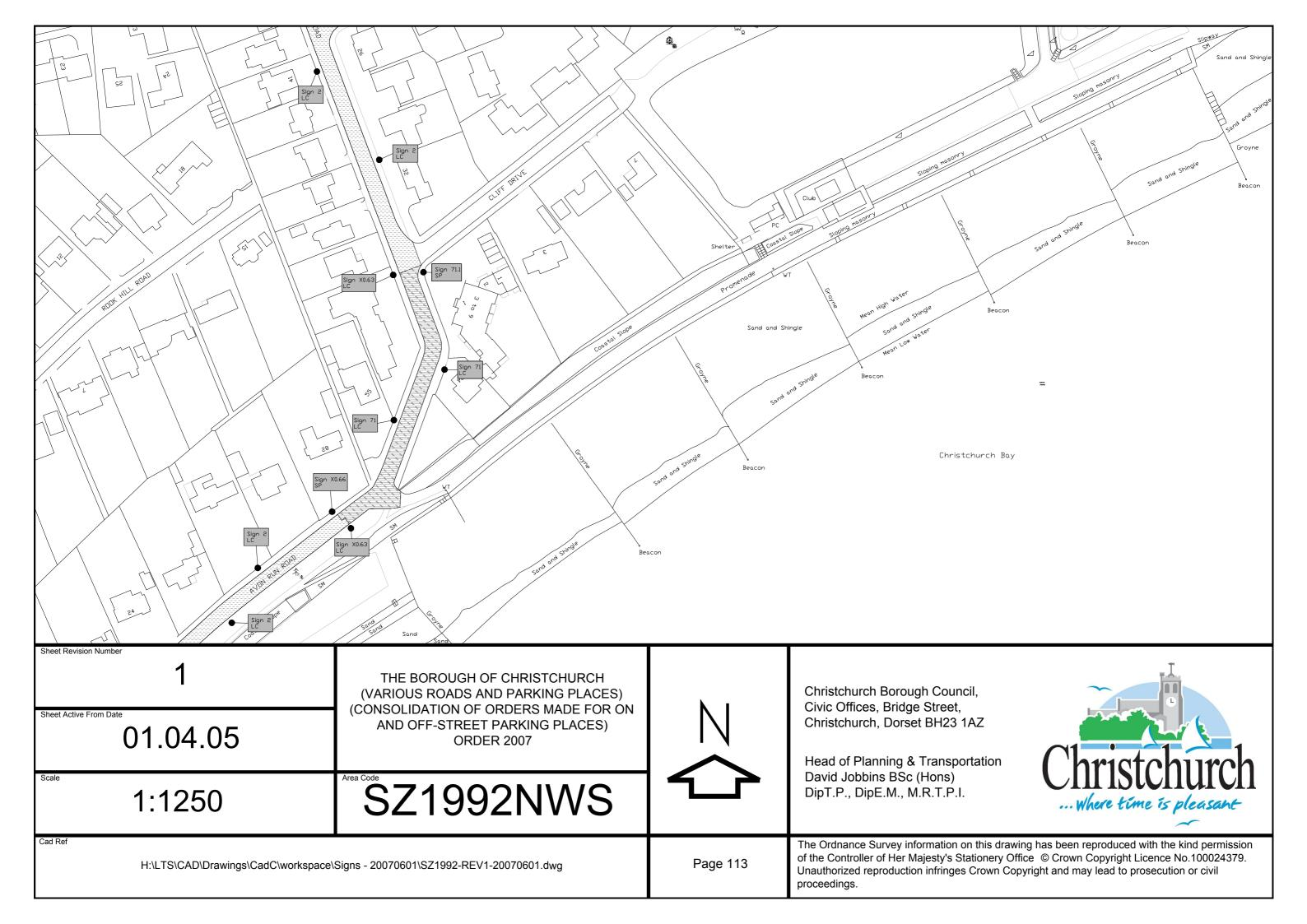


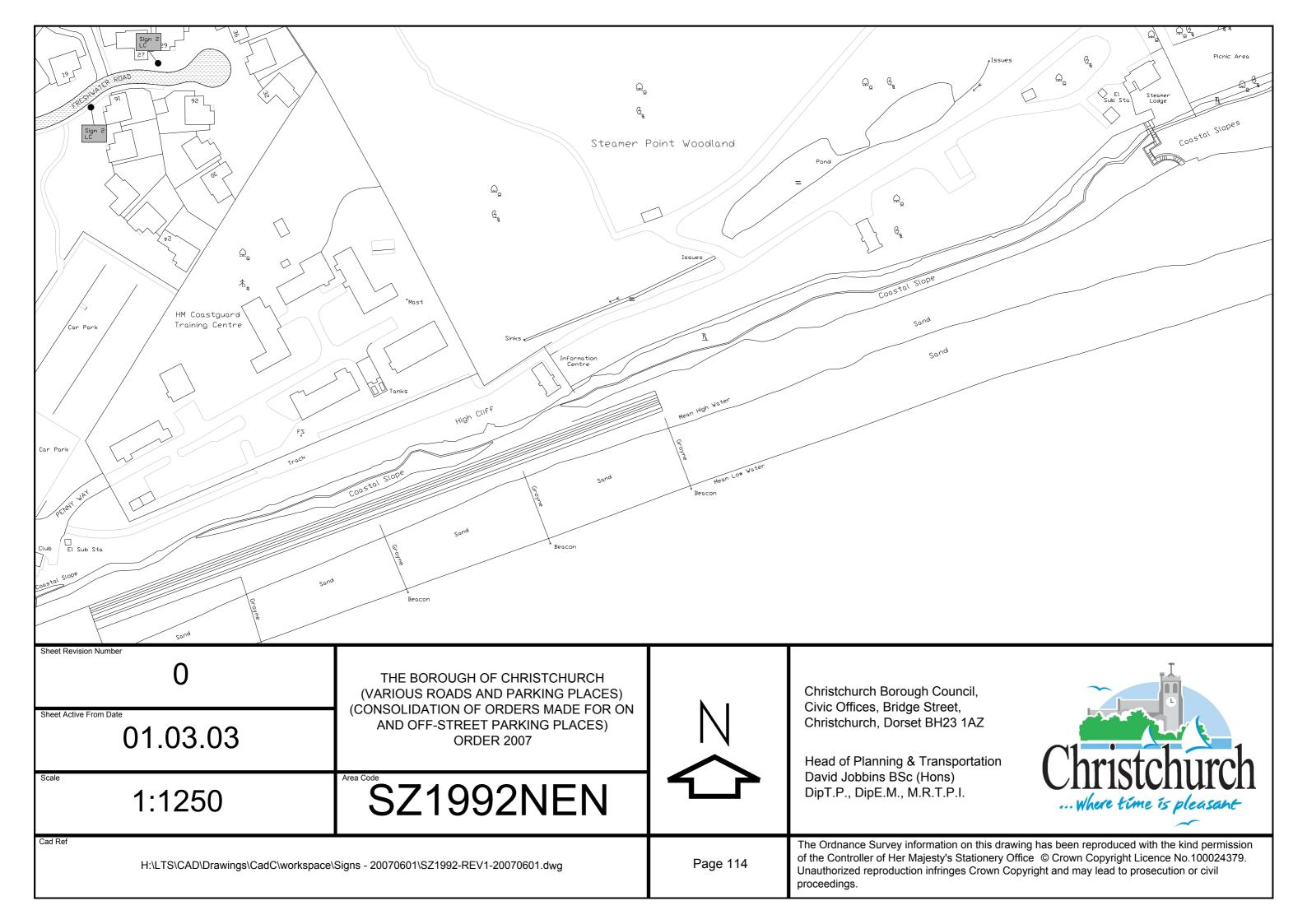
	El Sub Sta		MP 102 00
Sheet Revision Number	THE BOROUGH OF CHRISTCHURCH (VARIOUS ROADS AND PARKING PLACES)		Christchurch Borough Council,
Sheet Active From Date 01.03.03	(CONSOLIDATION OF ORDERS MADE FOR ON AND OFF-STREET PARKING PLACES) ORDER 2007	N	Civic Offices, Bridge Street, Christchurch, Dorset BH23 1AZ Head of Planning & Transportati
Scale 1:1250	Area Code SZ1894SEN		David Jobbins BSc (Hons) DipT.P., DipE.M., M.R.T.P.I.
Cad Ref H:\LTS\CAD\Drawings\CadC\worksp	ace\Signs - 20070601\SZ1894-REV0-20070601.dwg	Page 110	The Ordnance Survey information on thi of the Controller of Her Majesty's Station Unauthorized reproduction infringes Cro- proceedings.

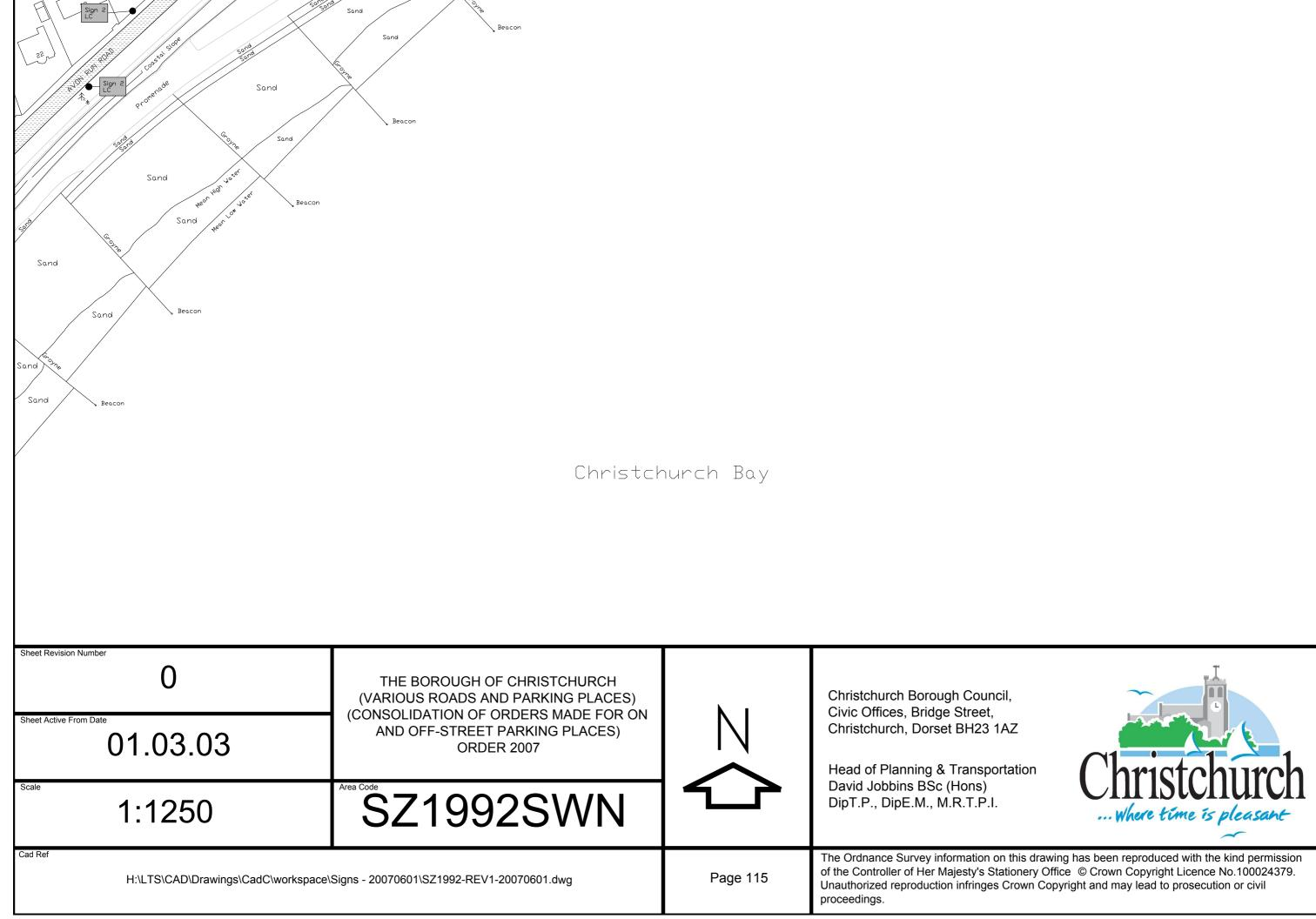




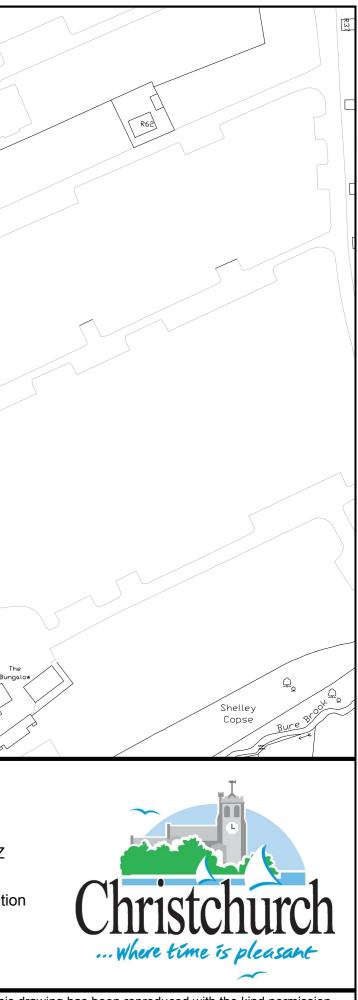


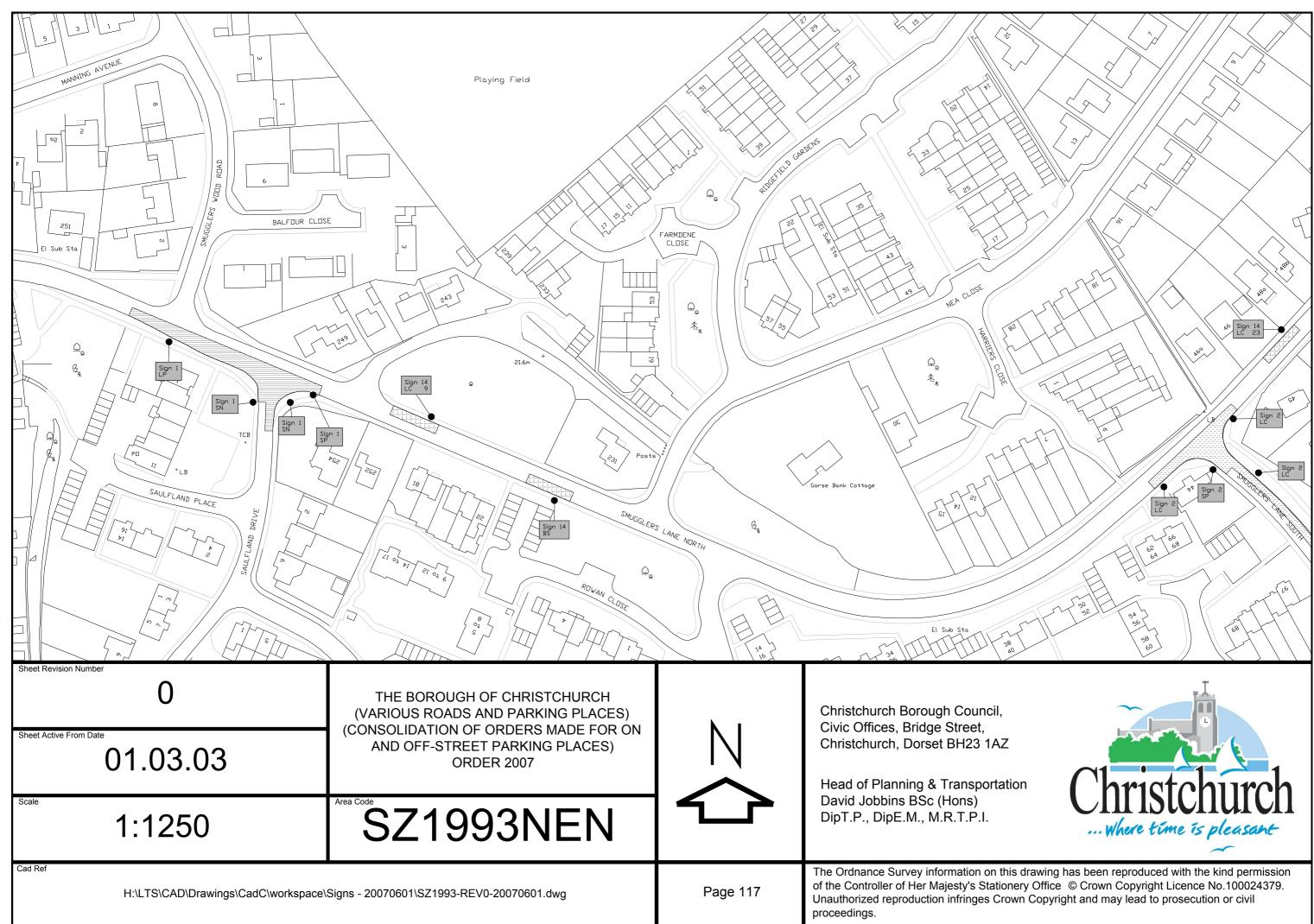


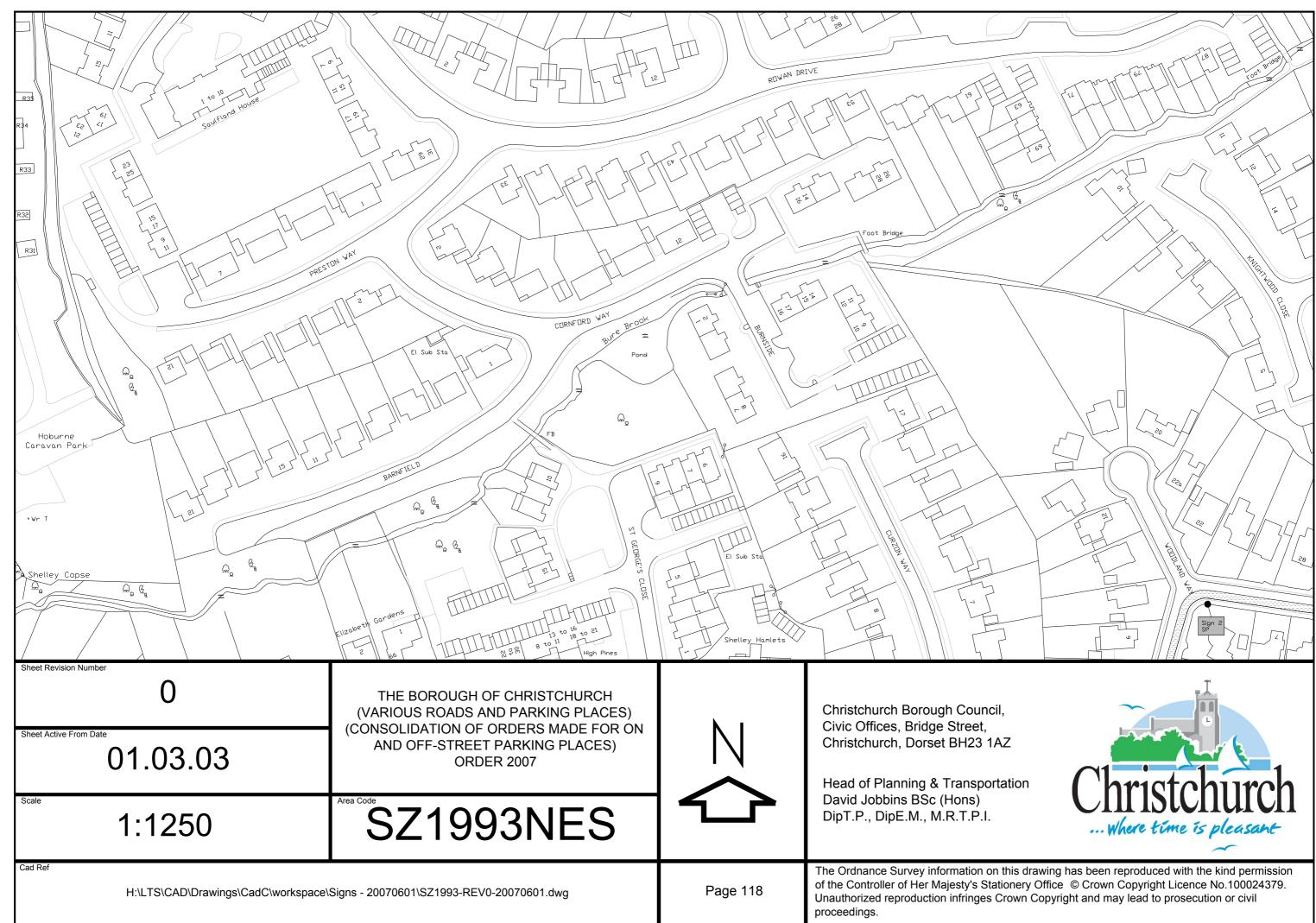


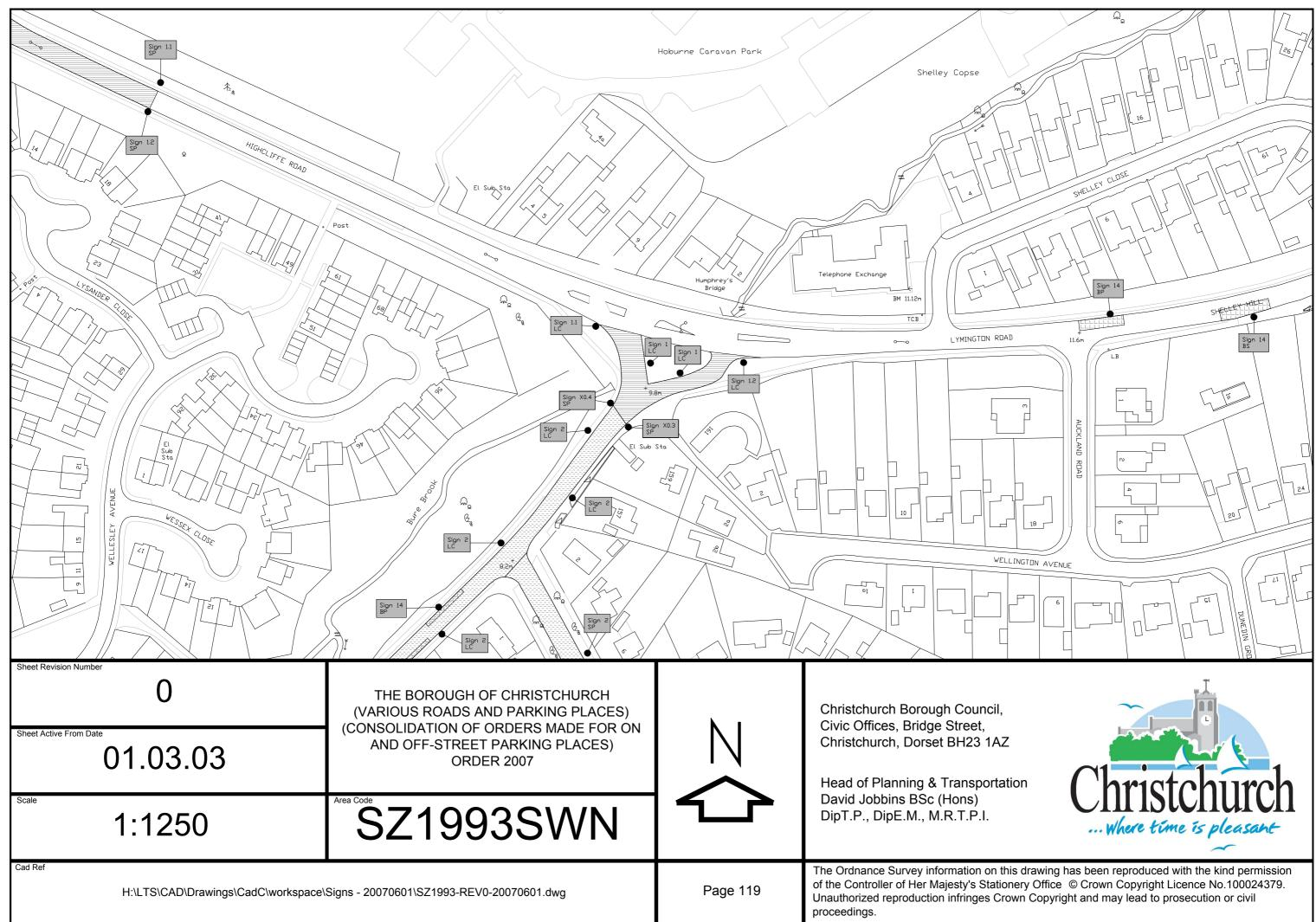


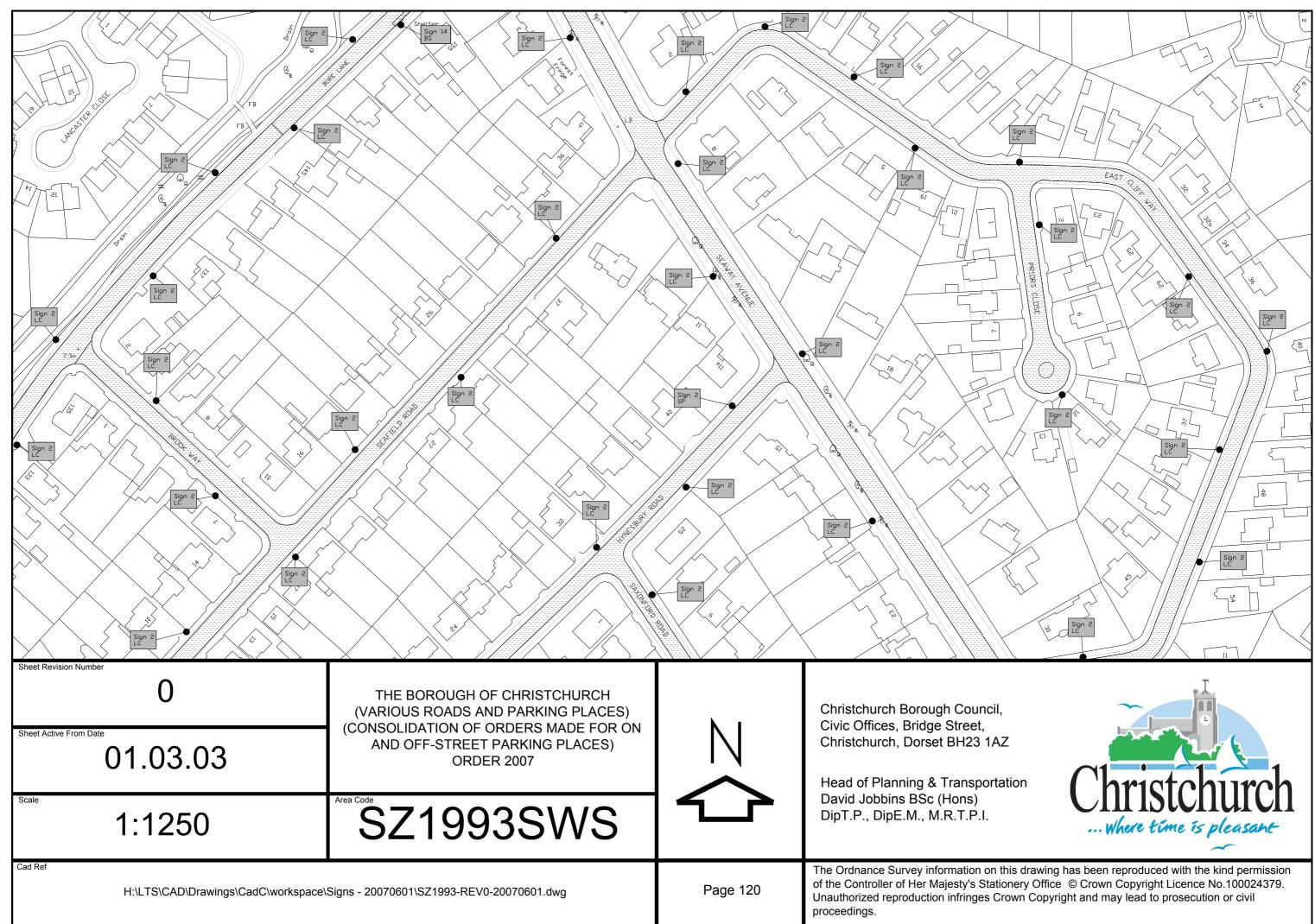
Play Gas Gov Sign 14 Play Sign 14 Play Sign 14 Sign 14 Play Sign 14 Sign		Hoburne Caravan Park	
			El Sub Sta
Sheet Revision Number	THE BOROUGH OF CHRISTCHURCH (VARIOUS ROADS AND PARKING PLACES)		Christchurch Borough Council, Civic Offices, Bridge Street,
Sheet Active From Date 01.03.03	(CONSOLIDATION OF ORDERS MADE FOR ON AND OFF-STREET PARKING PLACES) ORDER 2007		Christchurch, Dorset BH23 1AZ Head of Planning & Transportat
<sup>Scale</sup> 1:1250	Area Code SZ1993NWS		David Jobbins BSc (Hons) DipT.P., DipE.M., M.R.T.P.I.
Cad Ref H:\LTS\CAD\Drawings\CadC\workspace	e\Signs - 20070601\SZ1993-REV0-20070601.dwg	Page 116	The Ordnance Survey information on the of the Controller of Her Majesty's Statio Unauthorized reproduction infringes Croproceedings.

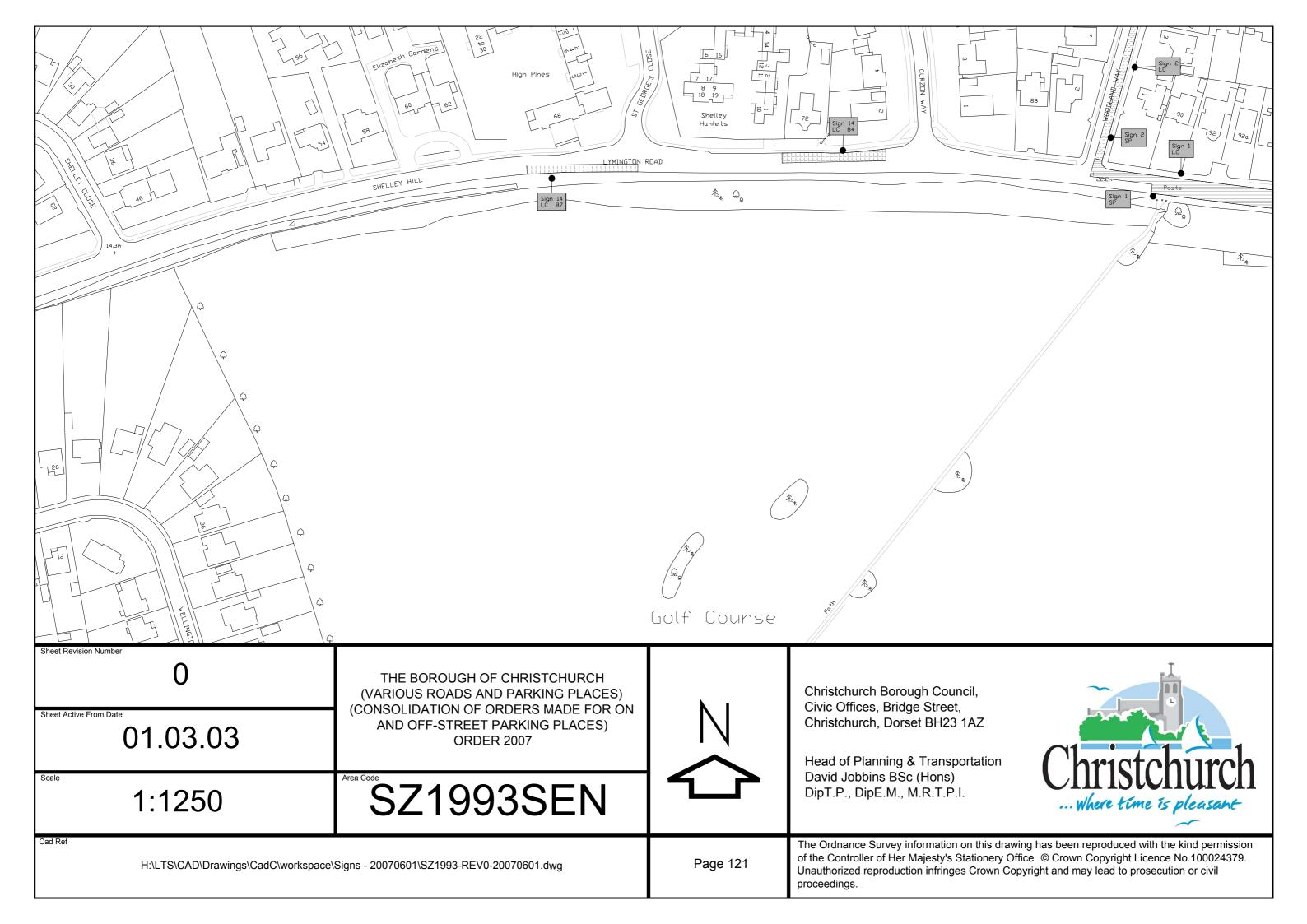


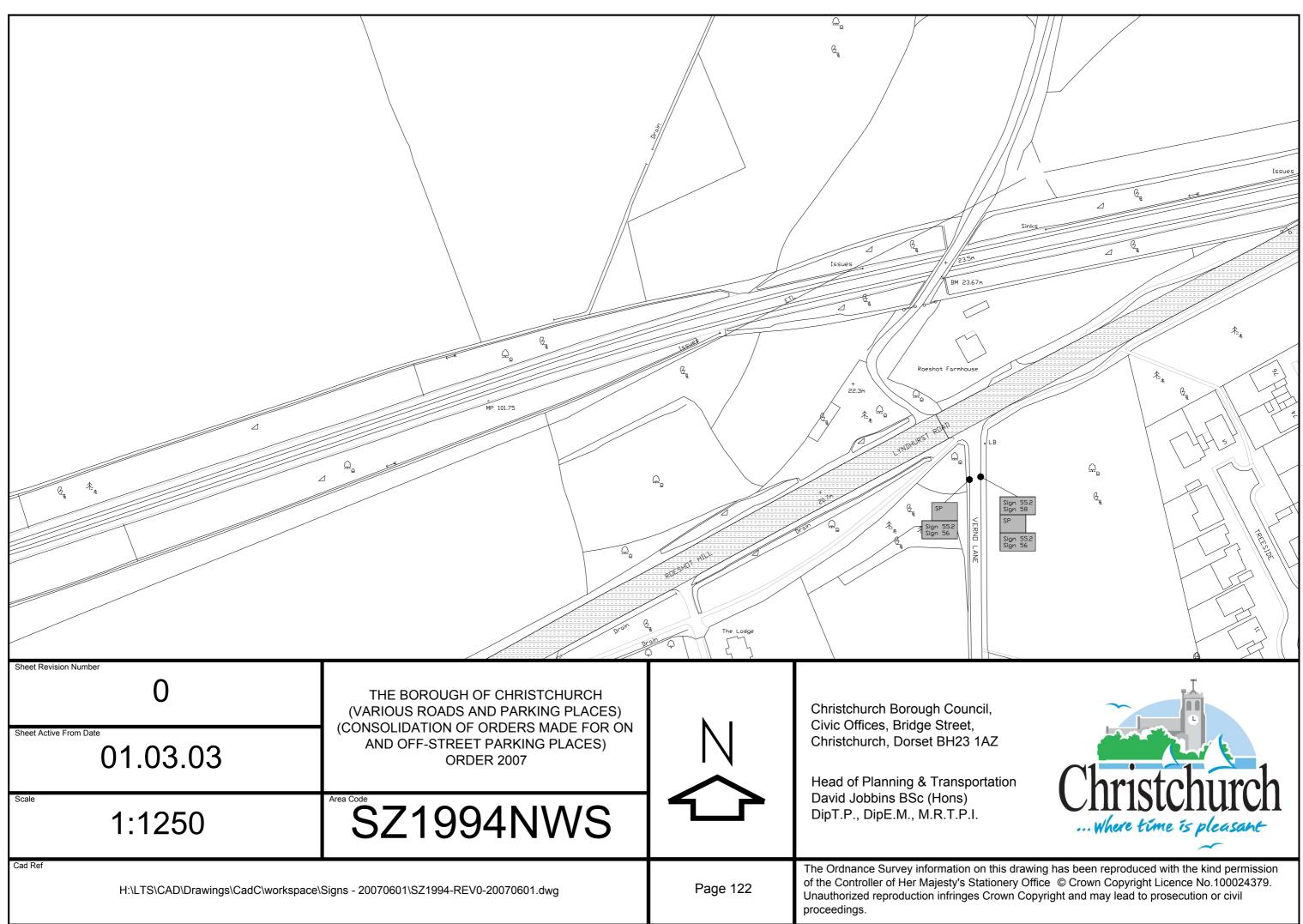


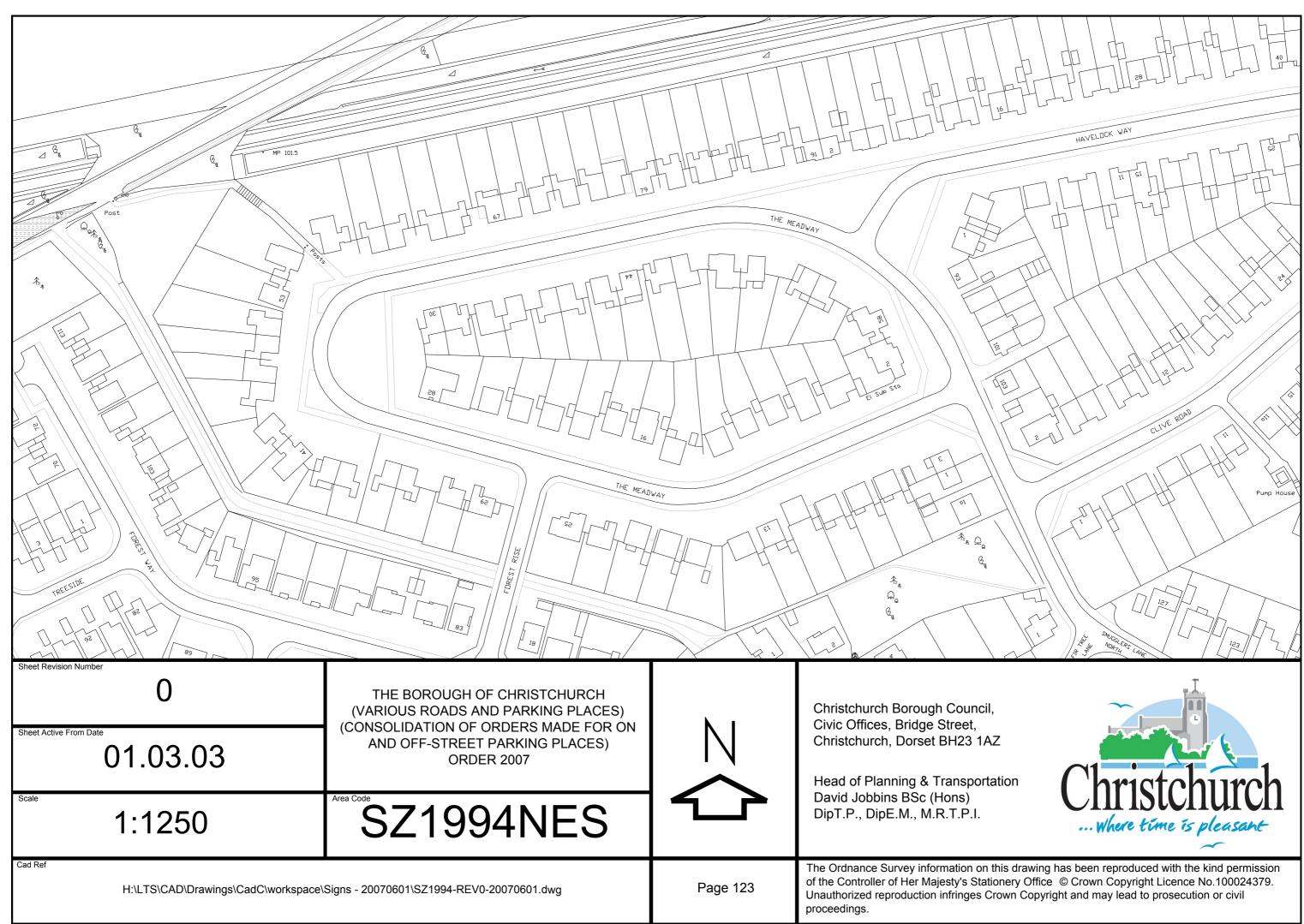


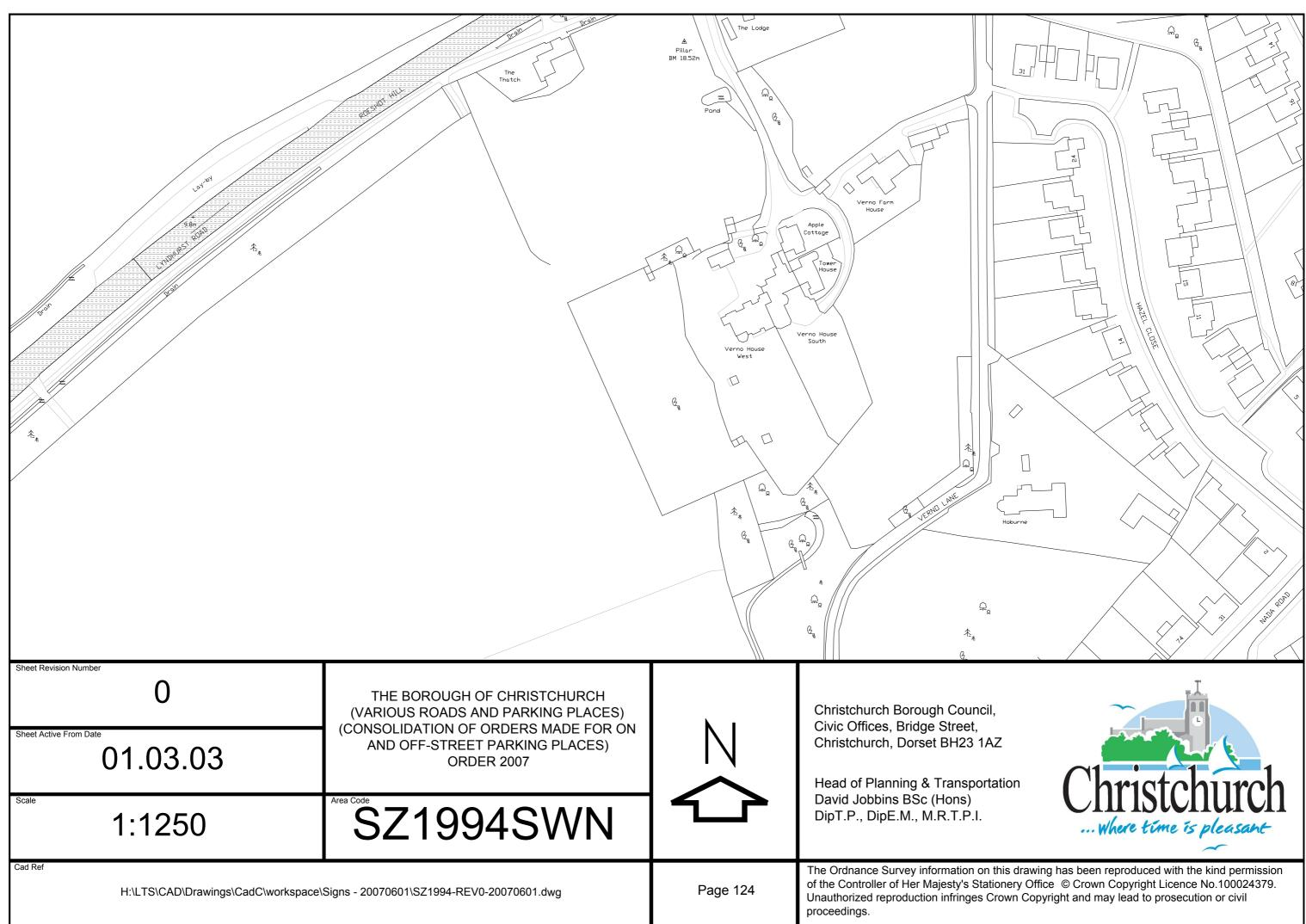


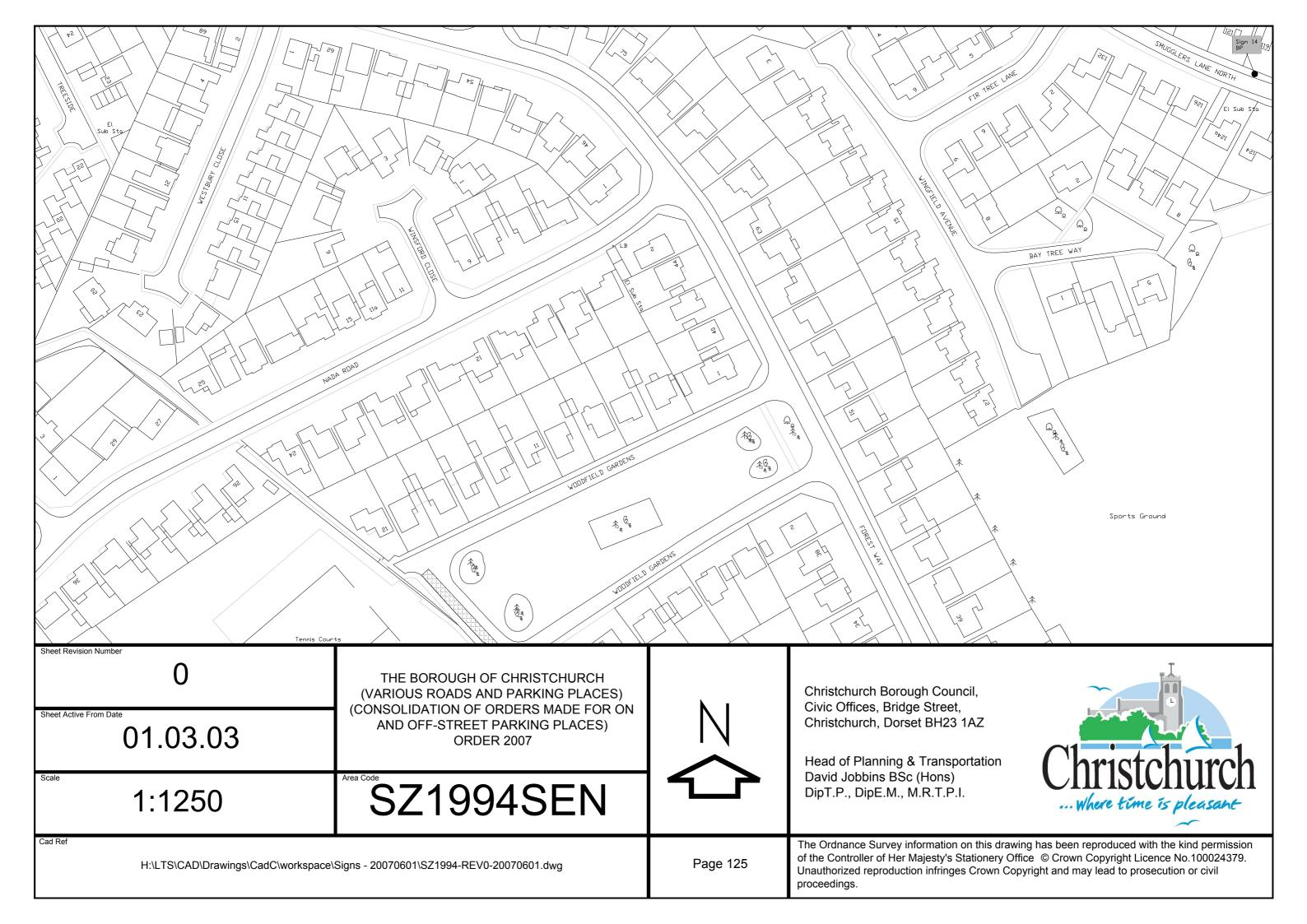


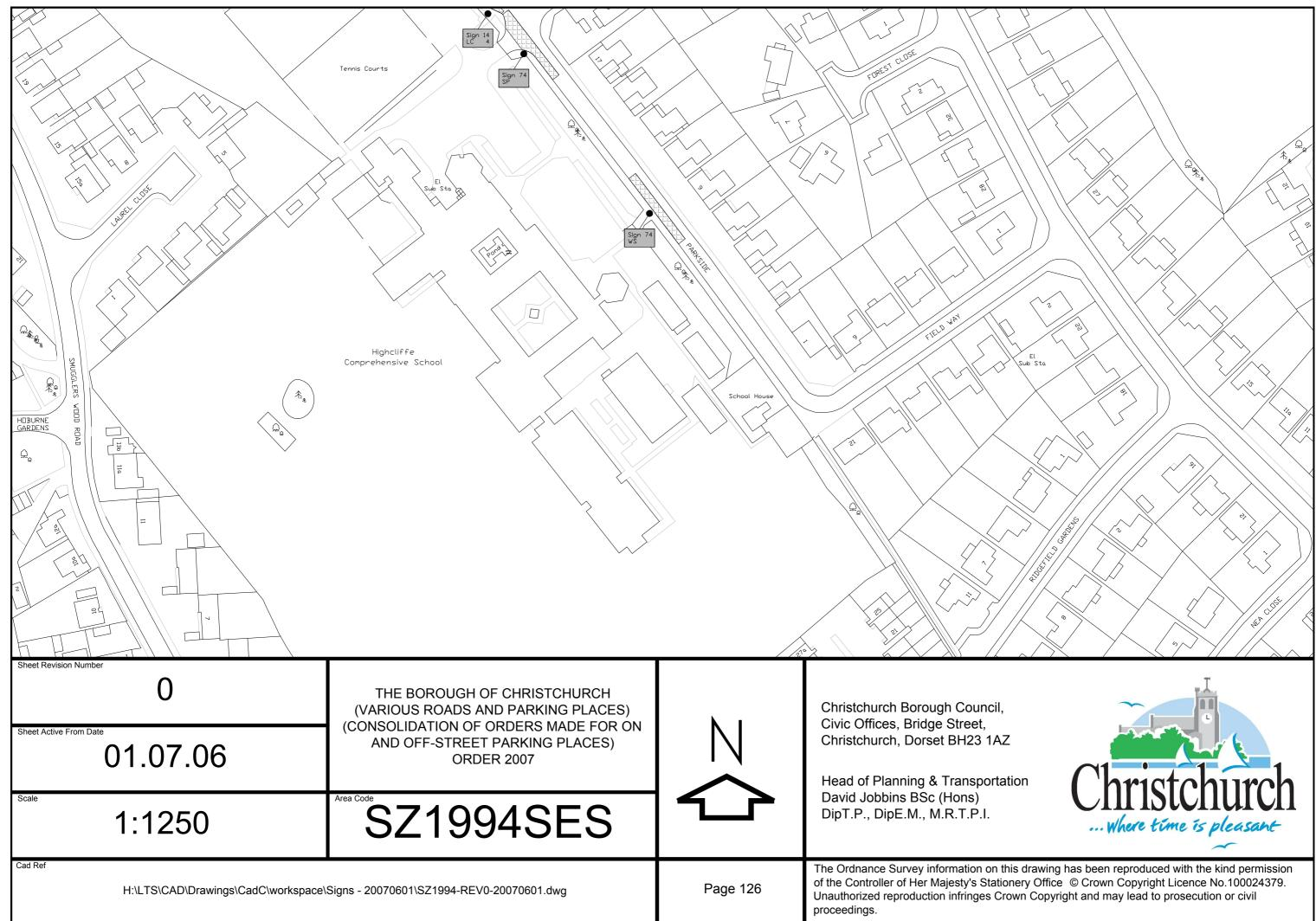


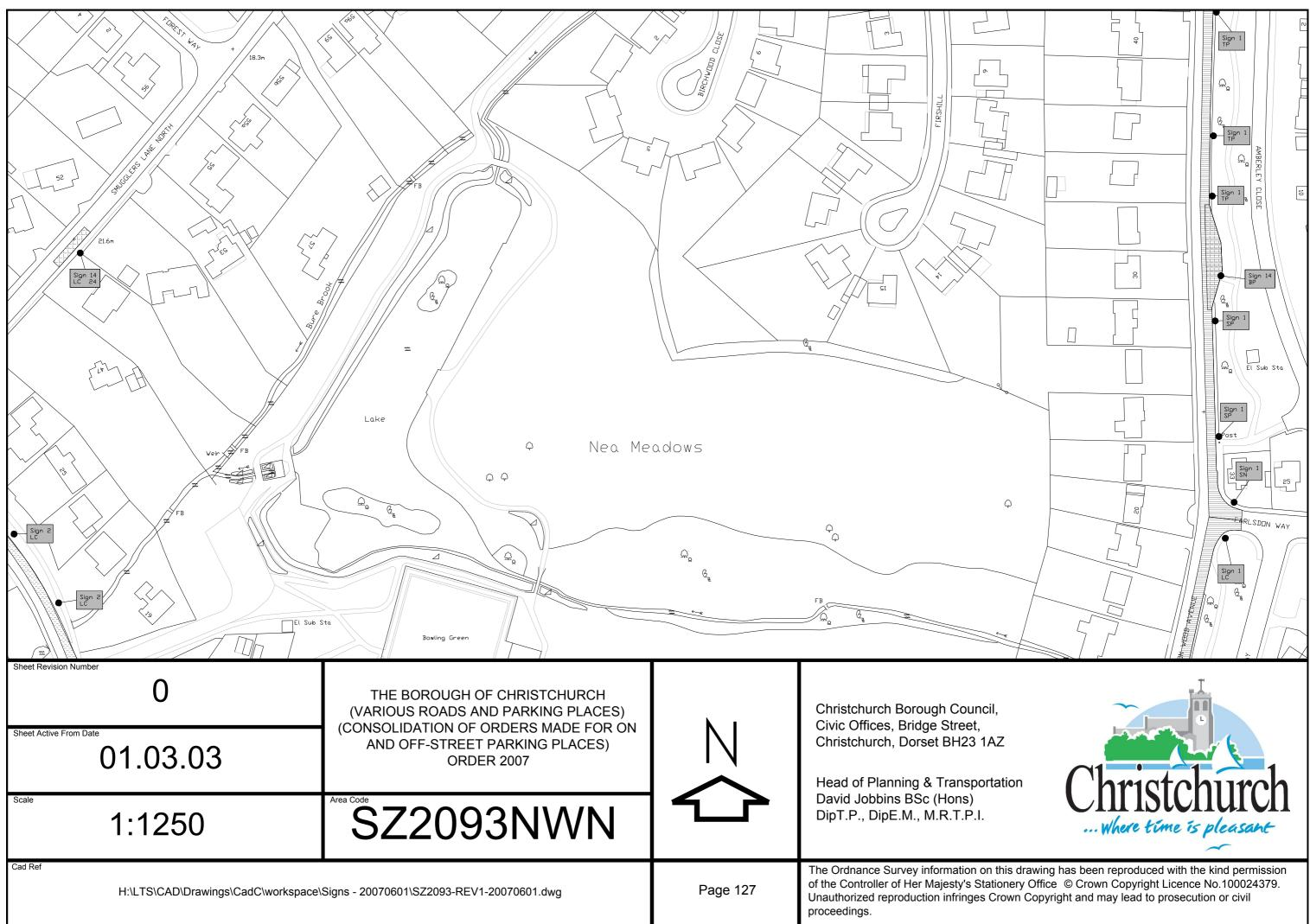


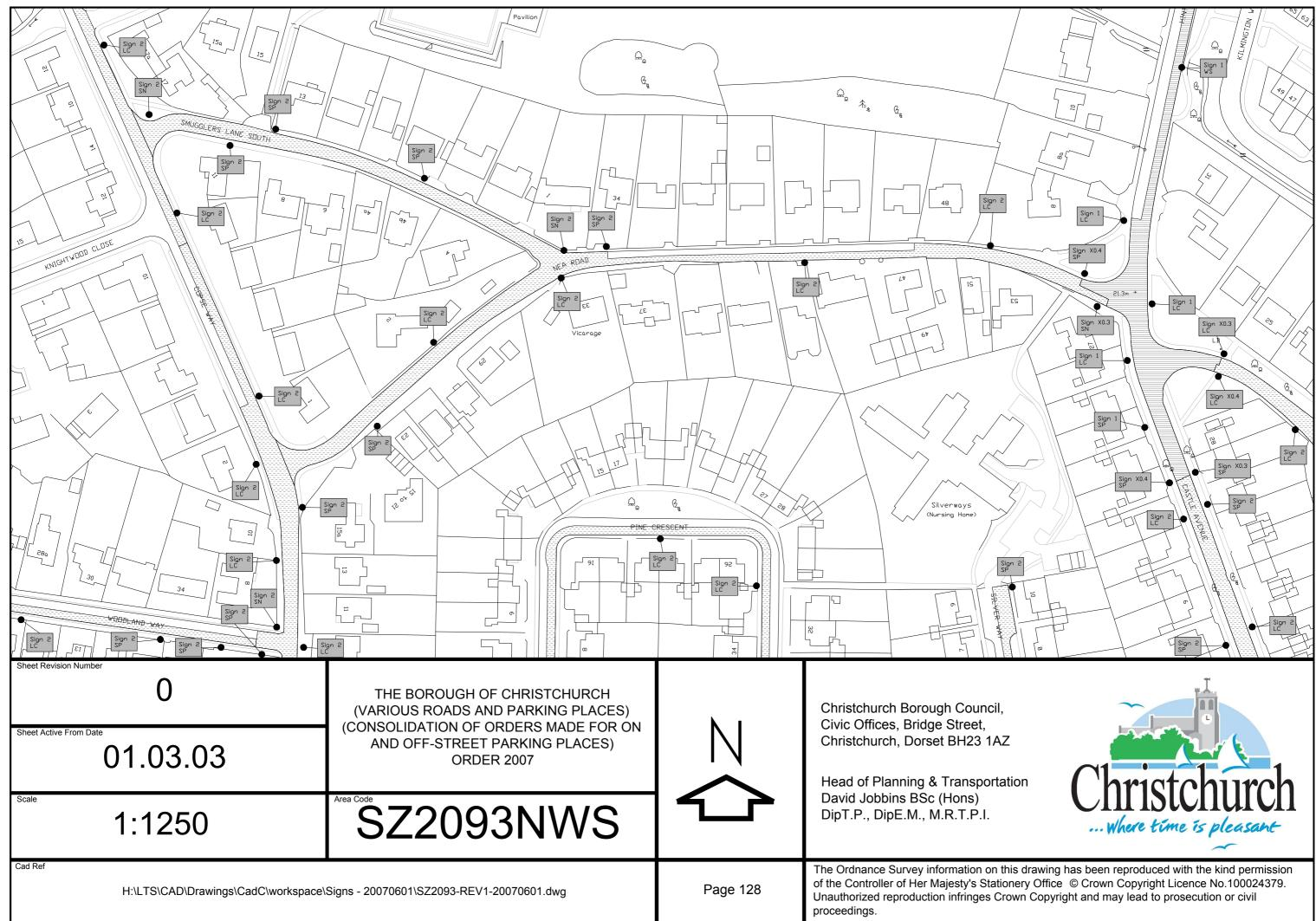


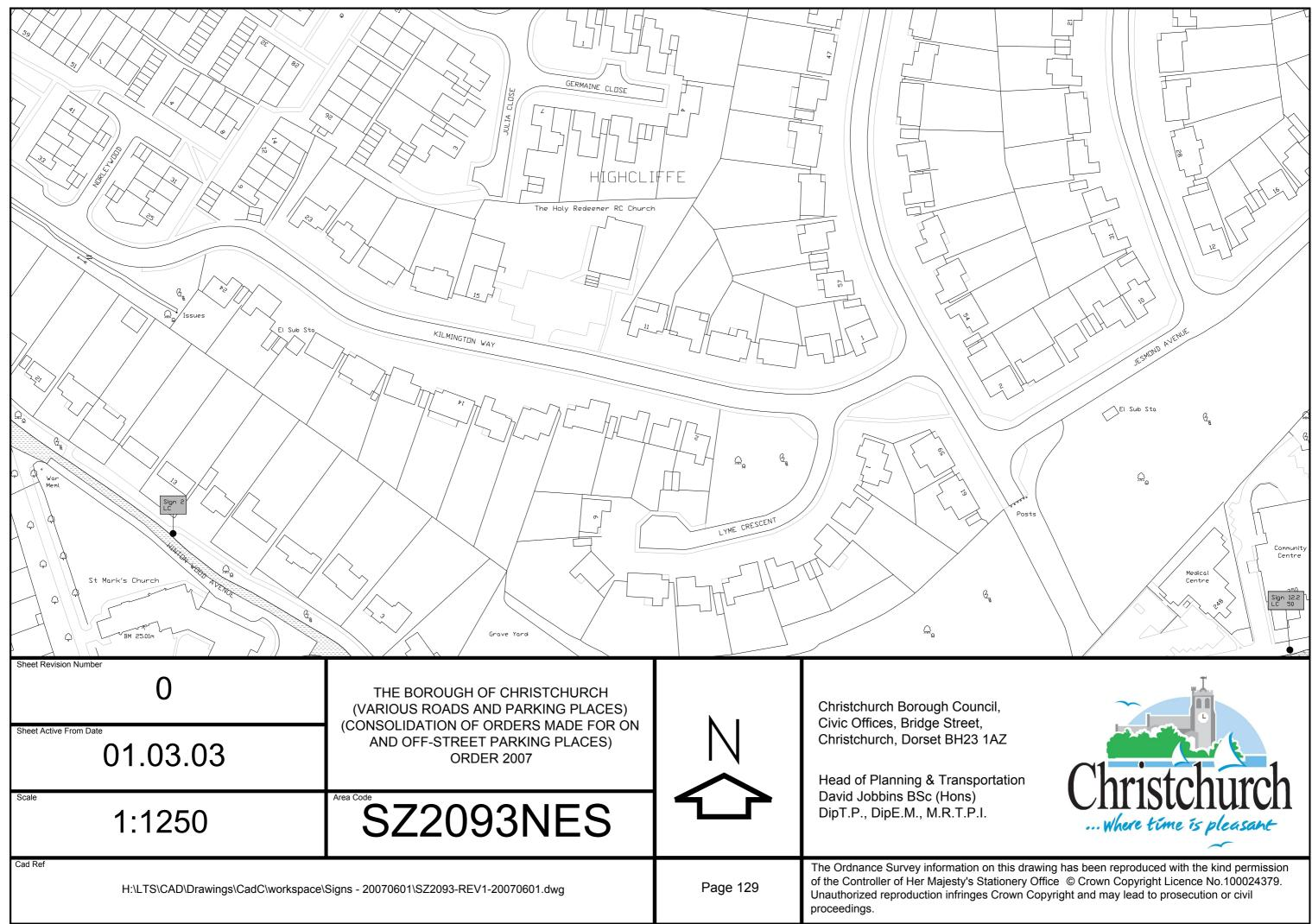


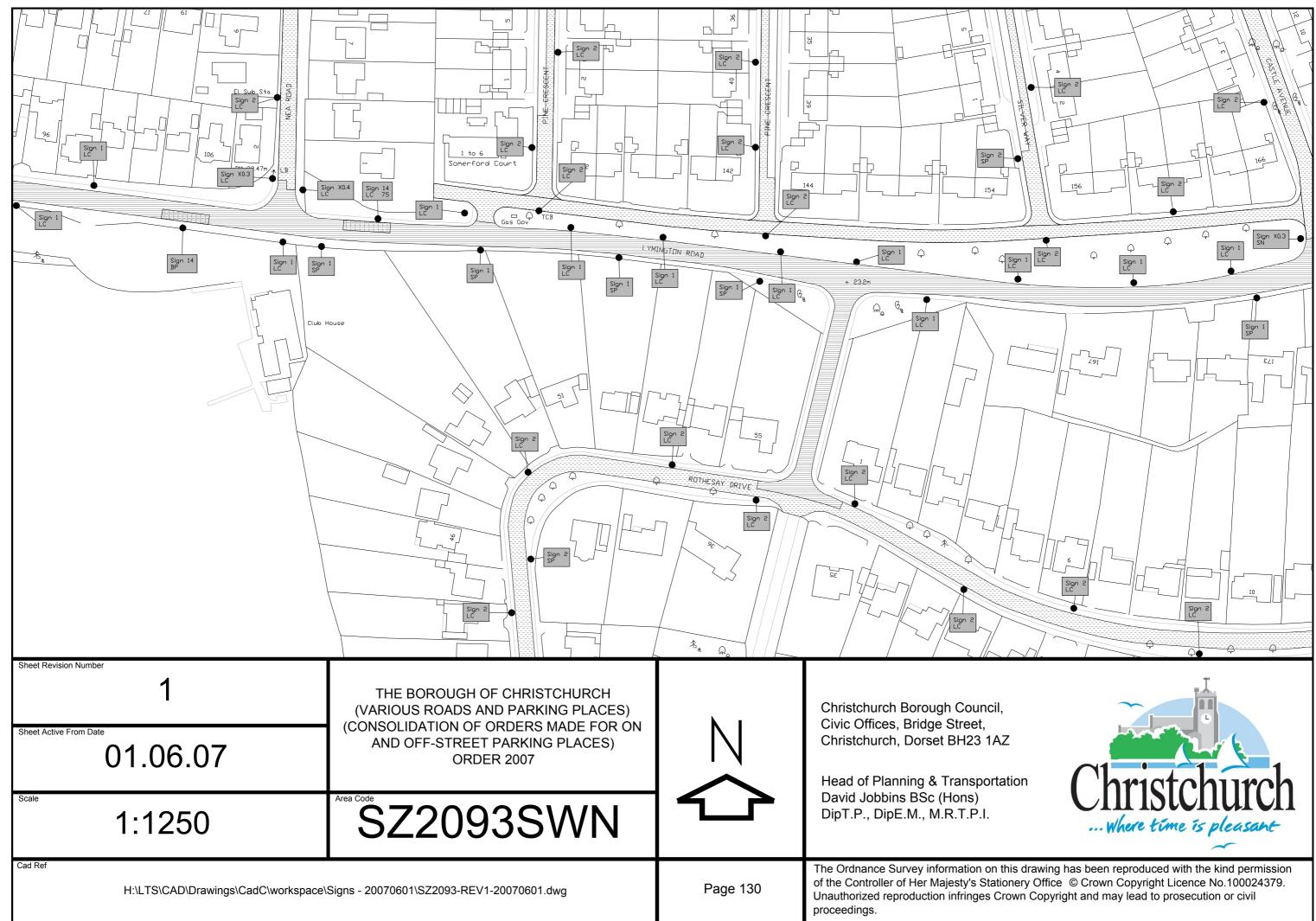


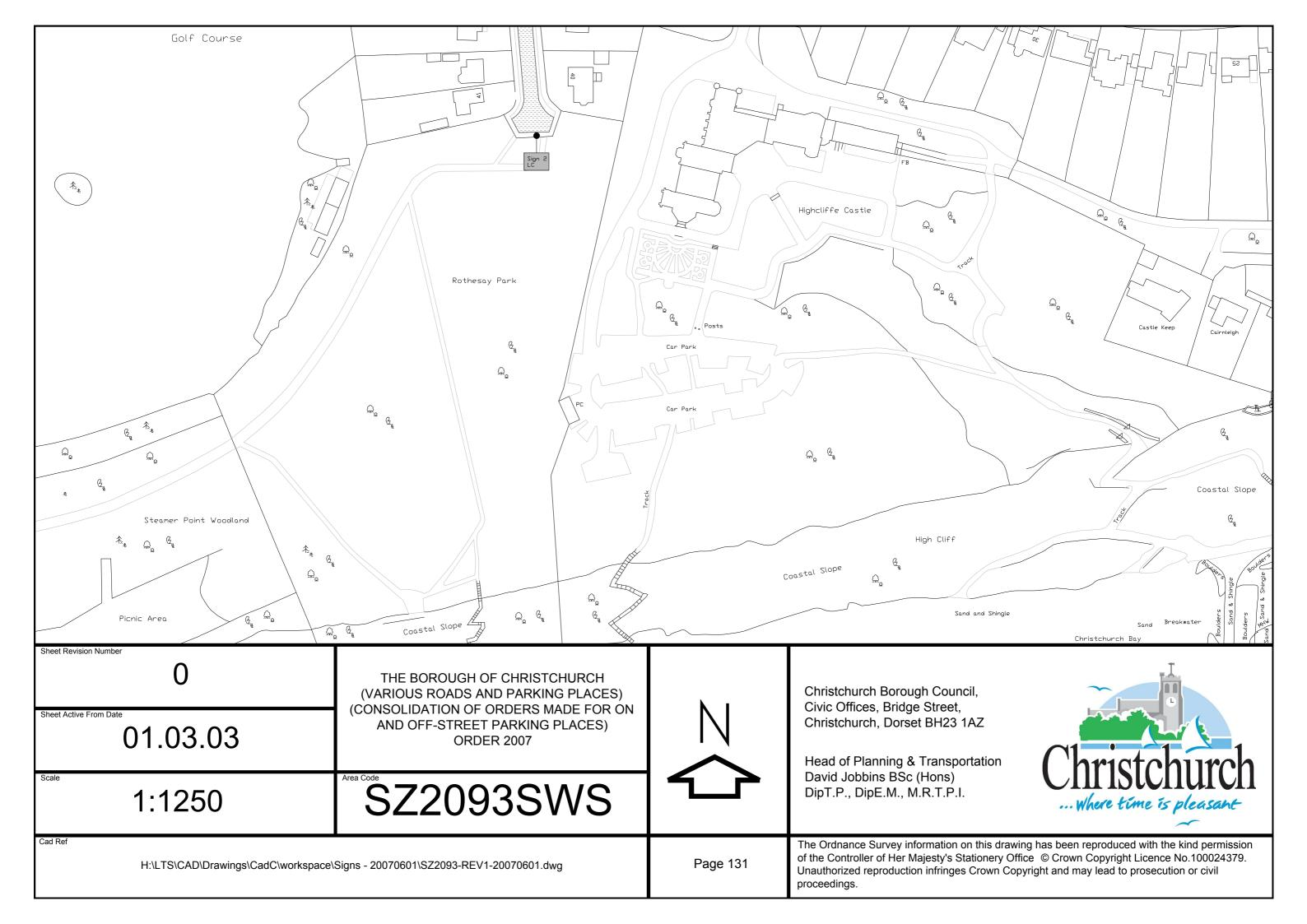


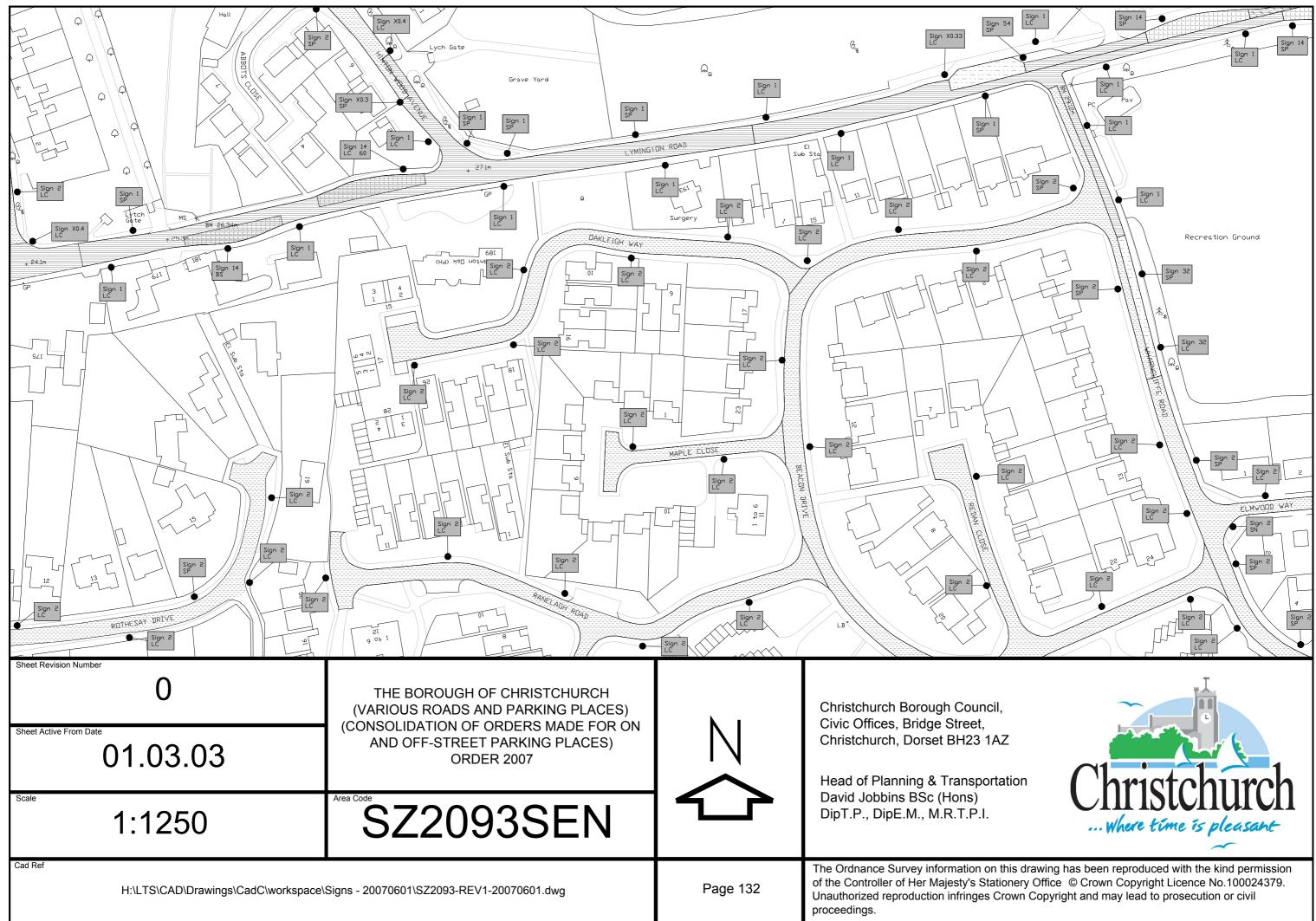


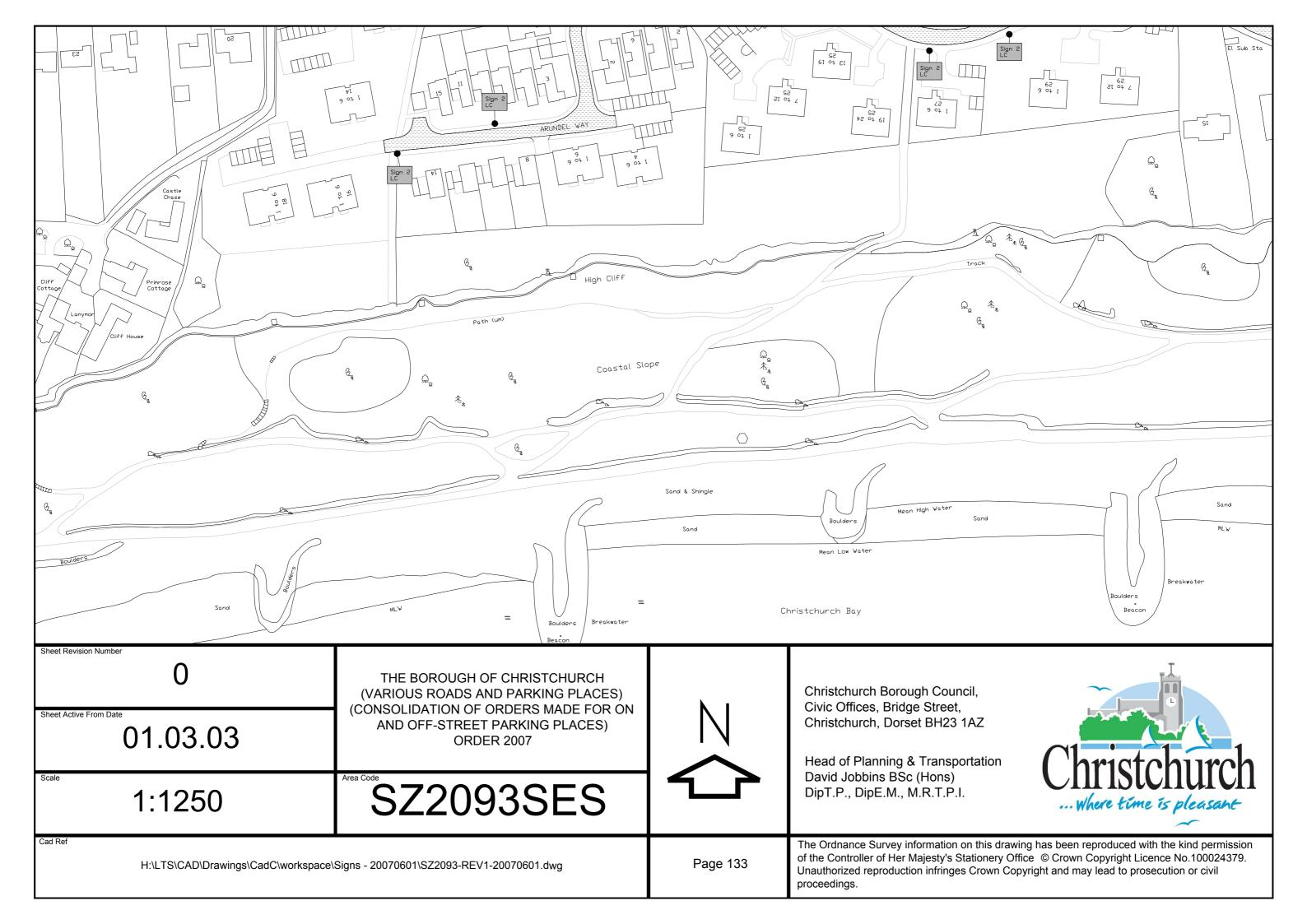


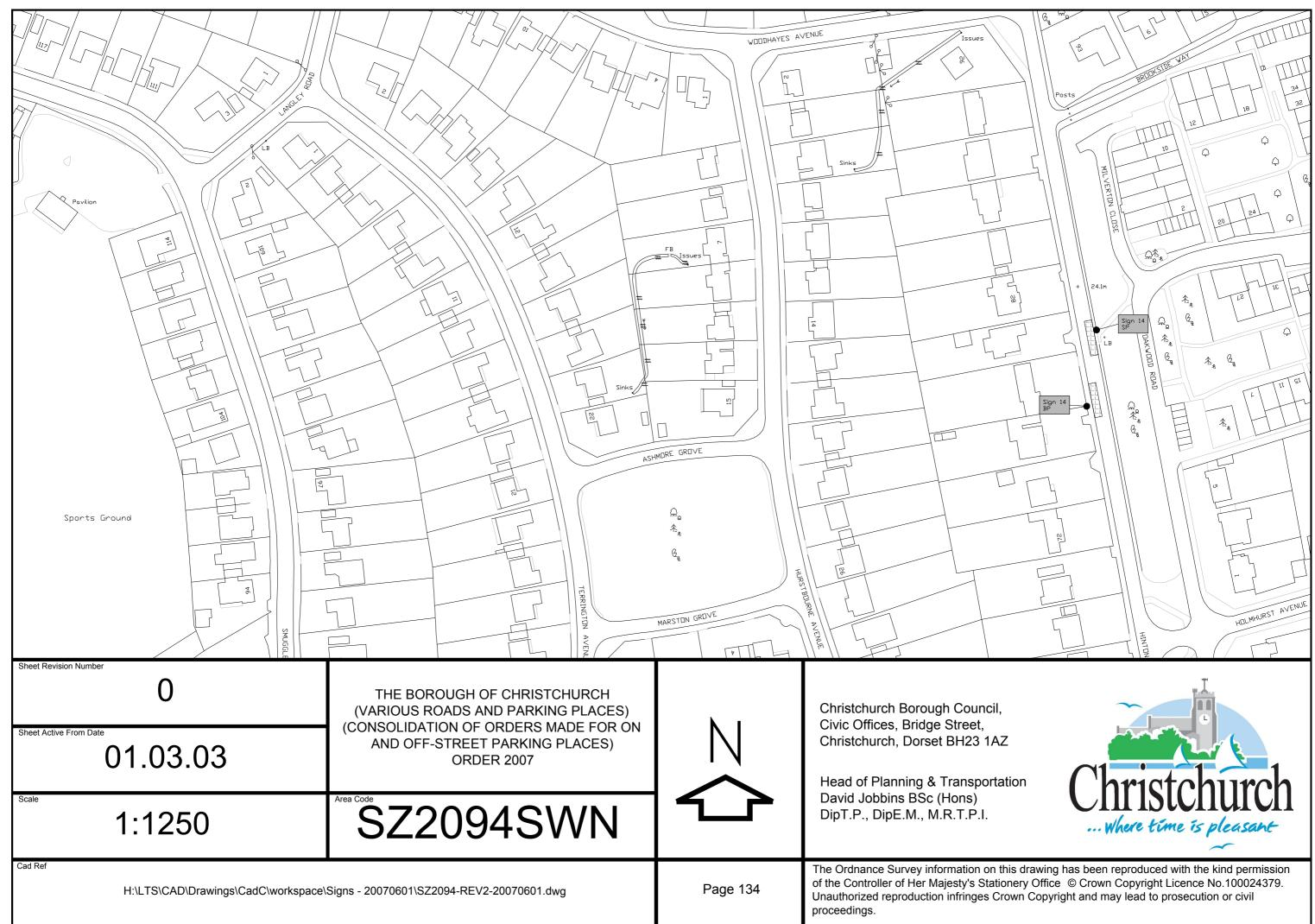




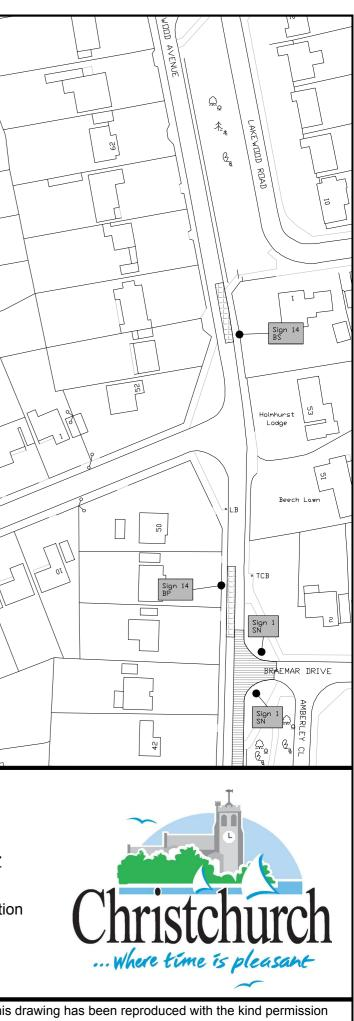


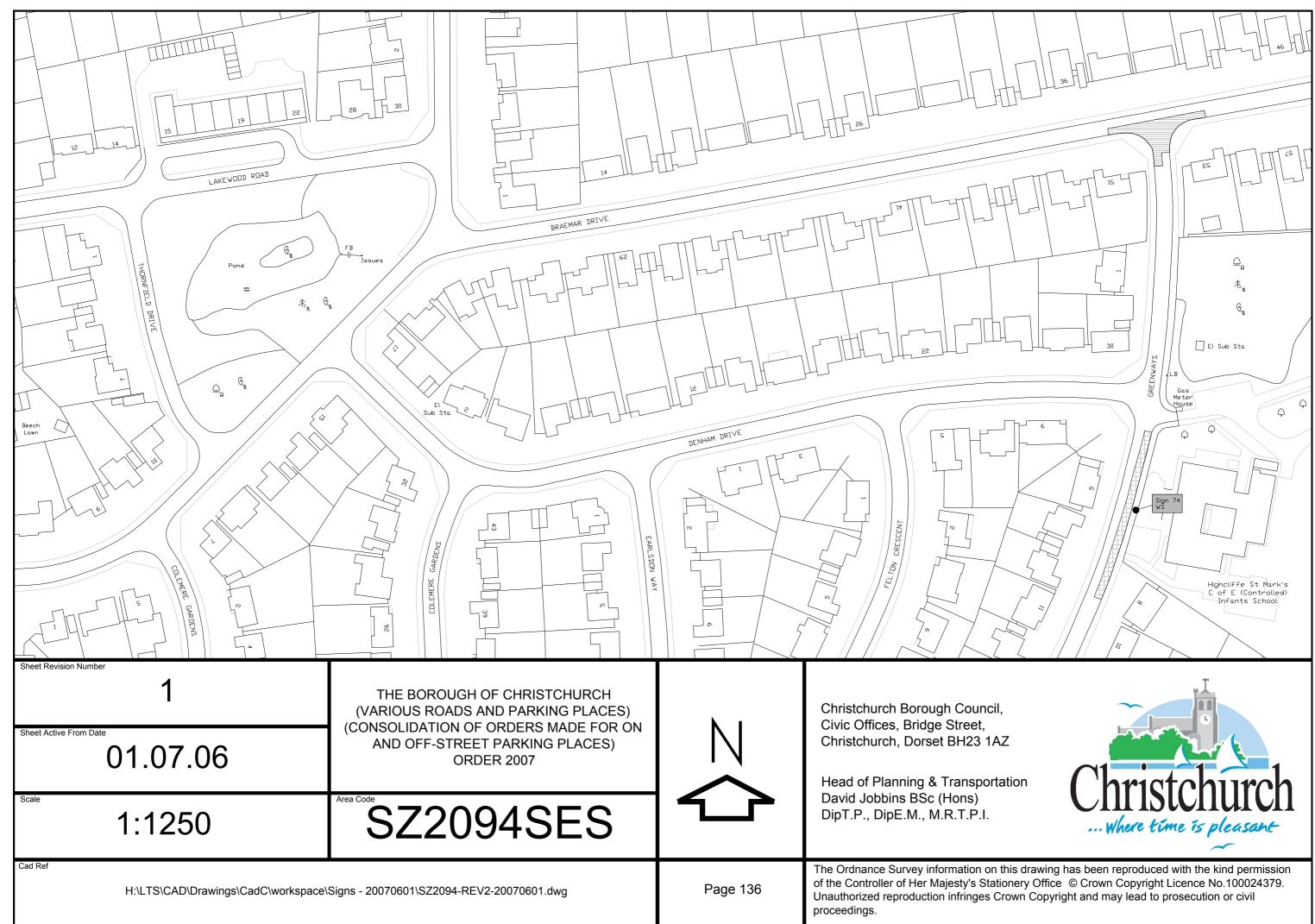


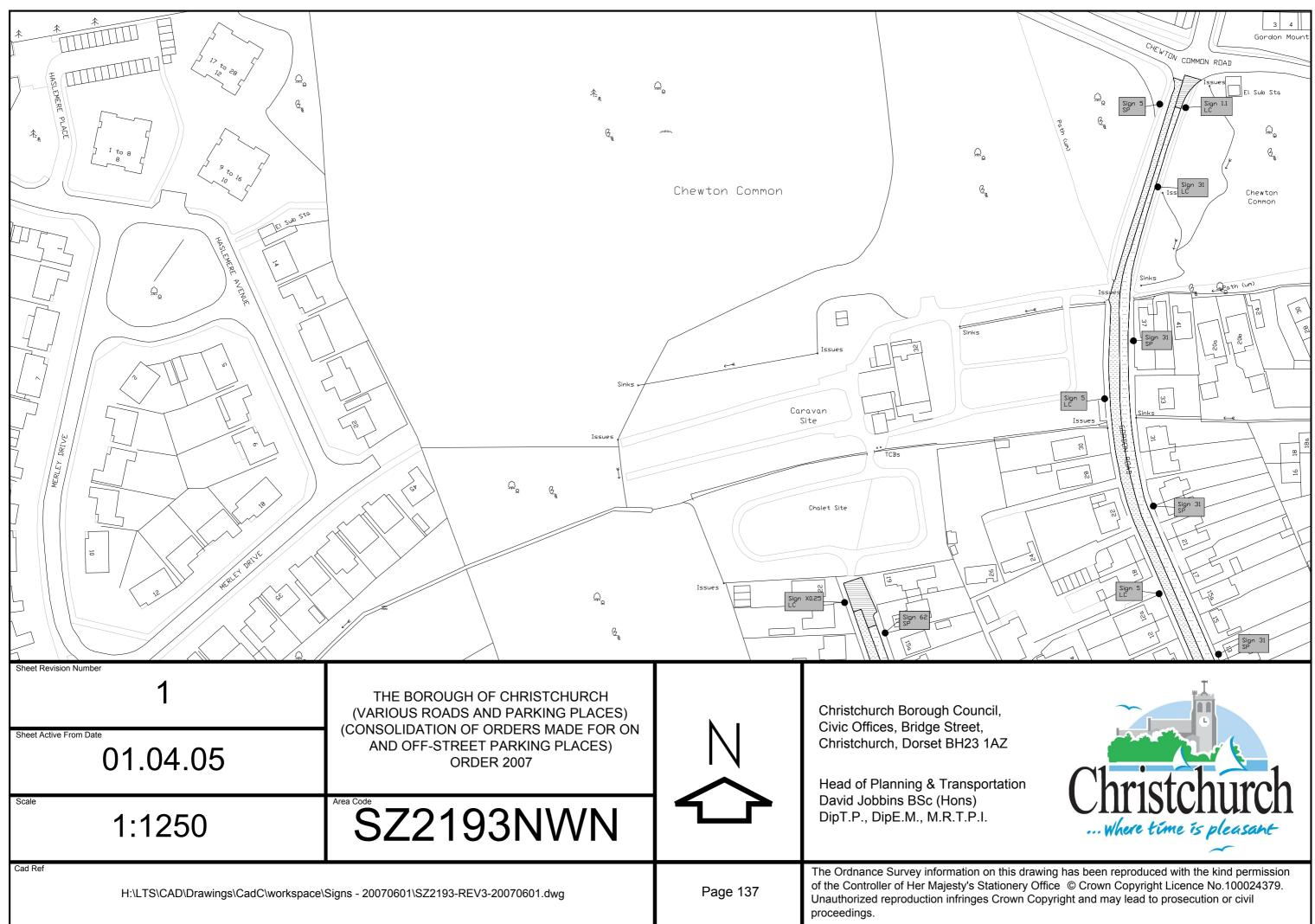


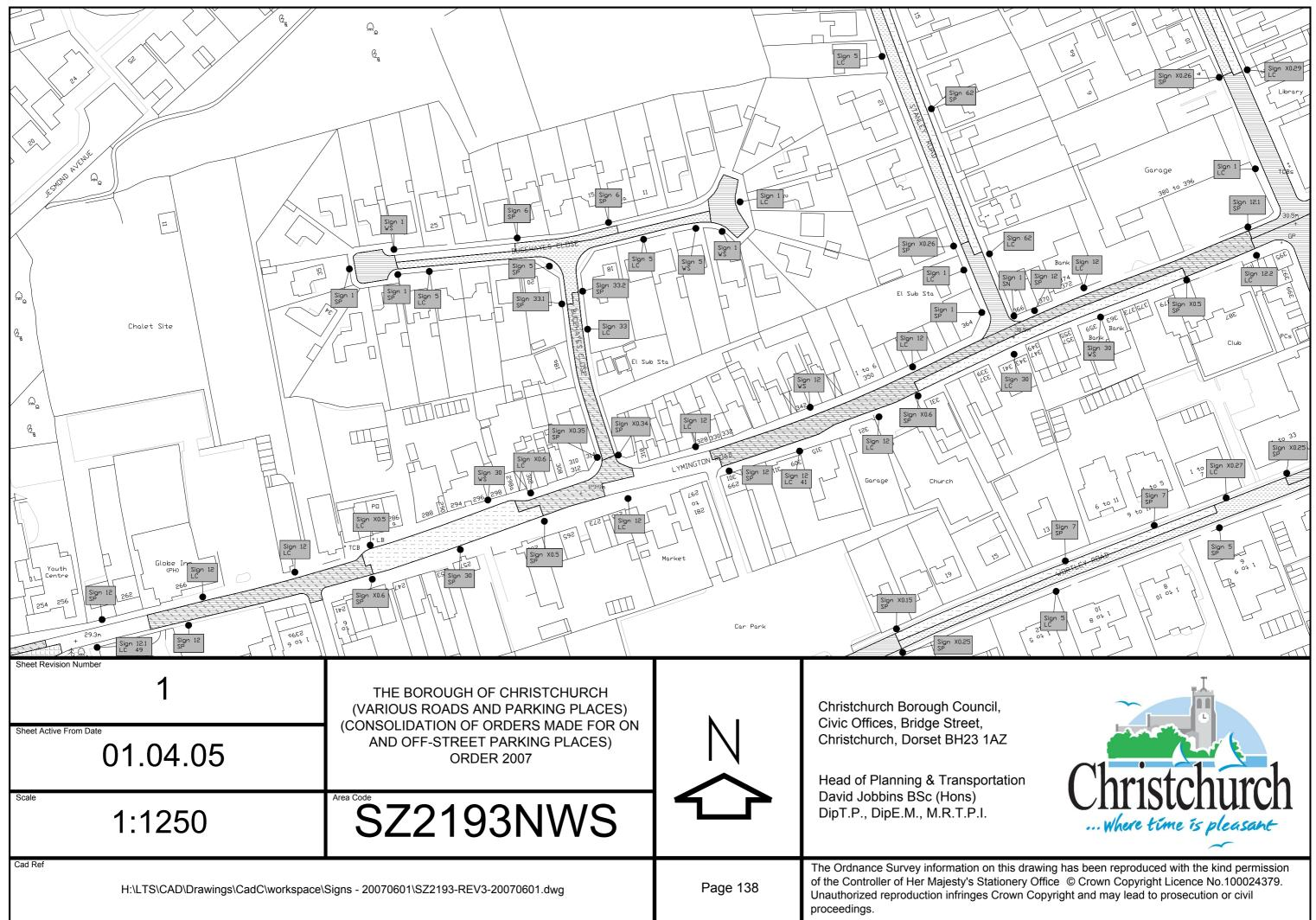


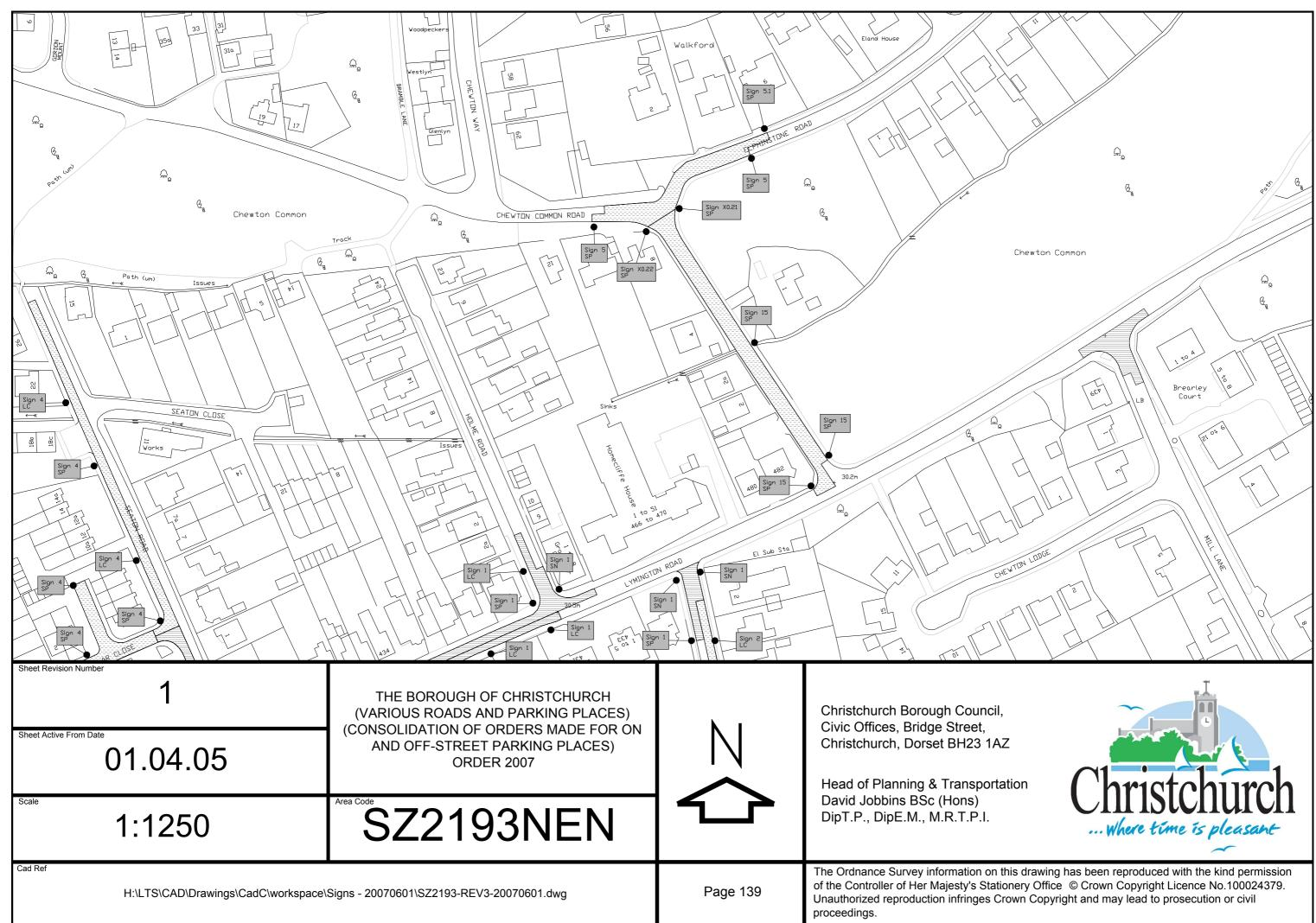
		Pissues	
Sheet Revision Number O Sheet Active From Date	THE BOROUGH OF CHRISTCHURCH (VARIOUS ROADS AND PARKING PLACES) (CONSOLIDATION OF ORDERS MADE FOR ON	NI	Christchurch Borough Council, Civic Offices, Bridge Street,
01.03.03	AND OFF-STREET PARKING PLACES) ORDER 2007		Christchurch, Dorset BH23 1AZ Head of Planning & Transportation
<sup>Scale</sup> 1:1250	Area Code SZ2094SWS		David Jobbins BSc (Hons) DipT.P., DipE.M., M.R.T.P.I.
Cad Ref H:\LTS\CAD\Drawings\CadC\workspace\	Signs - 20070601\SZ2094-REV2-20070601.dwg	Page 135	The Ordnance Survey information on this of the Controller of Her Majesty's Stationer Unauthorized reproduction infringes Crown proceedings.

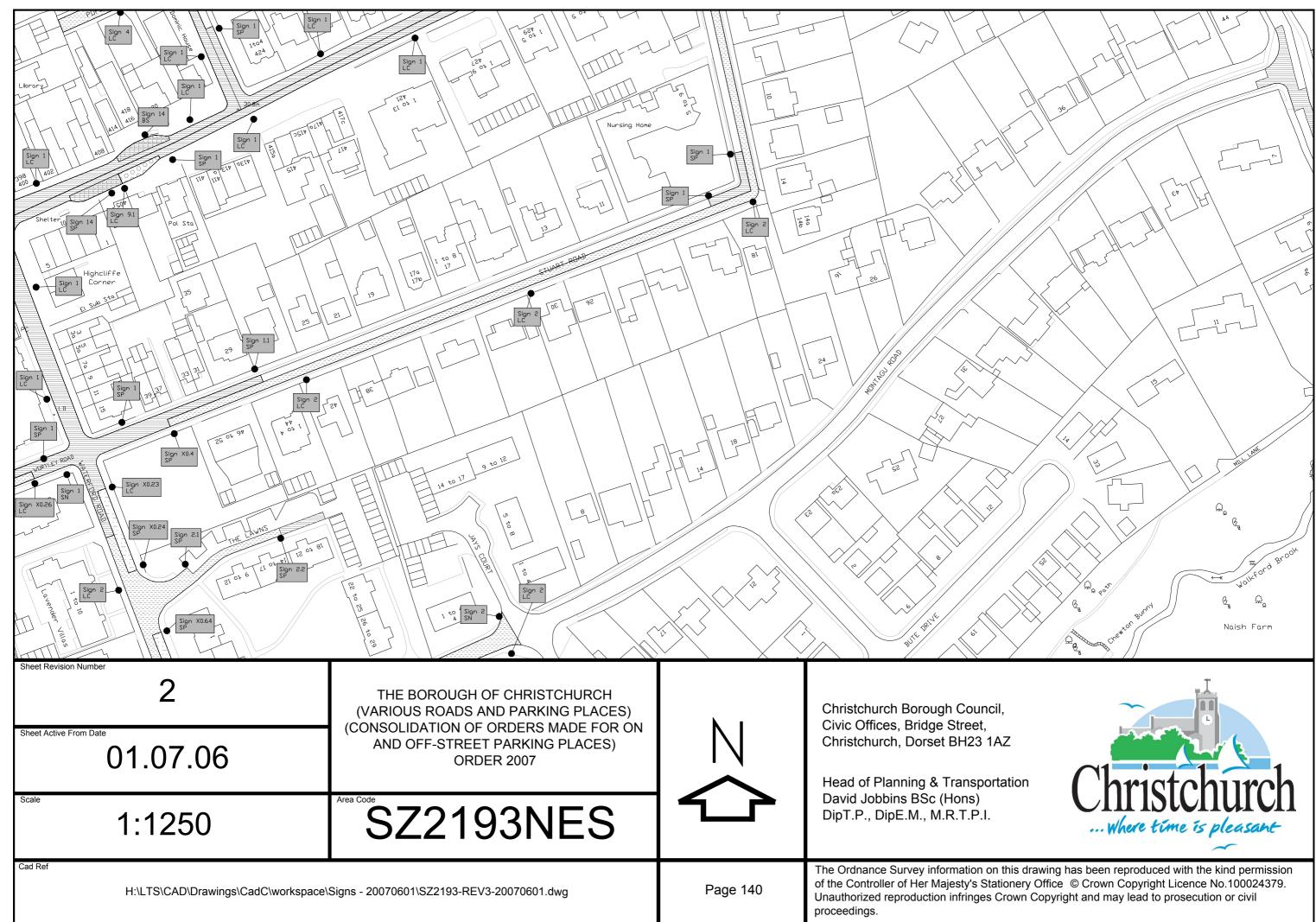


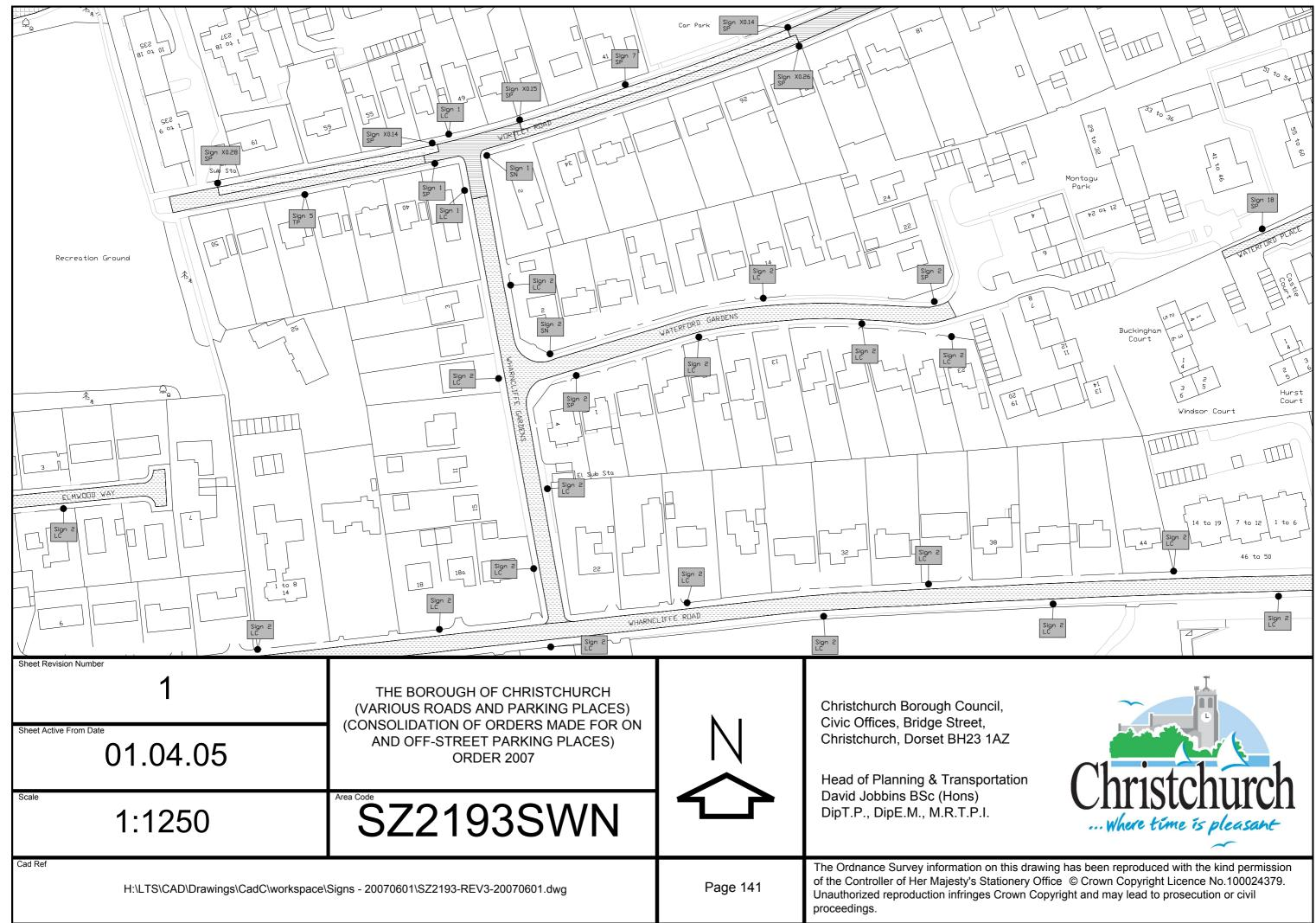


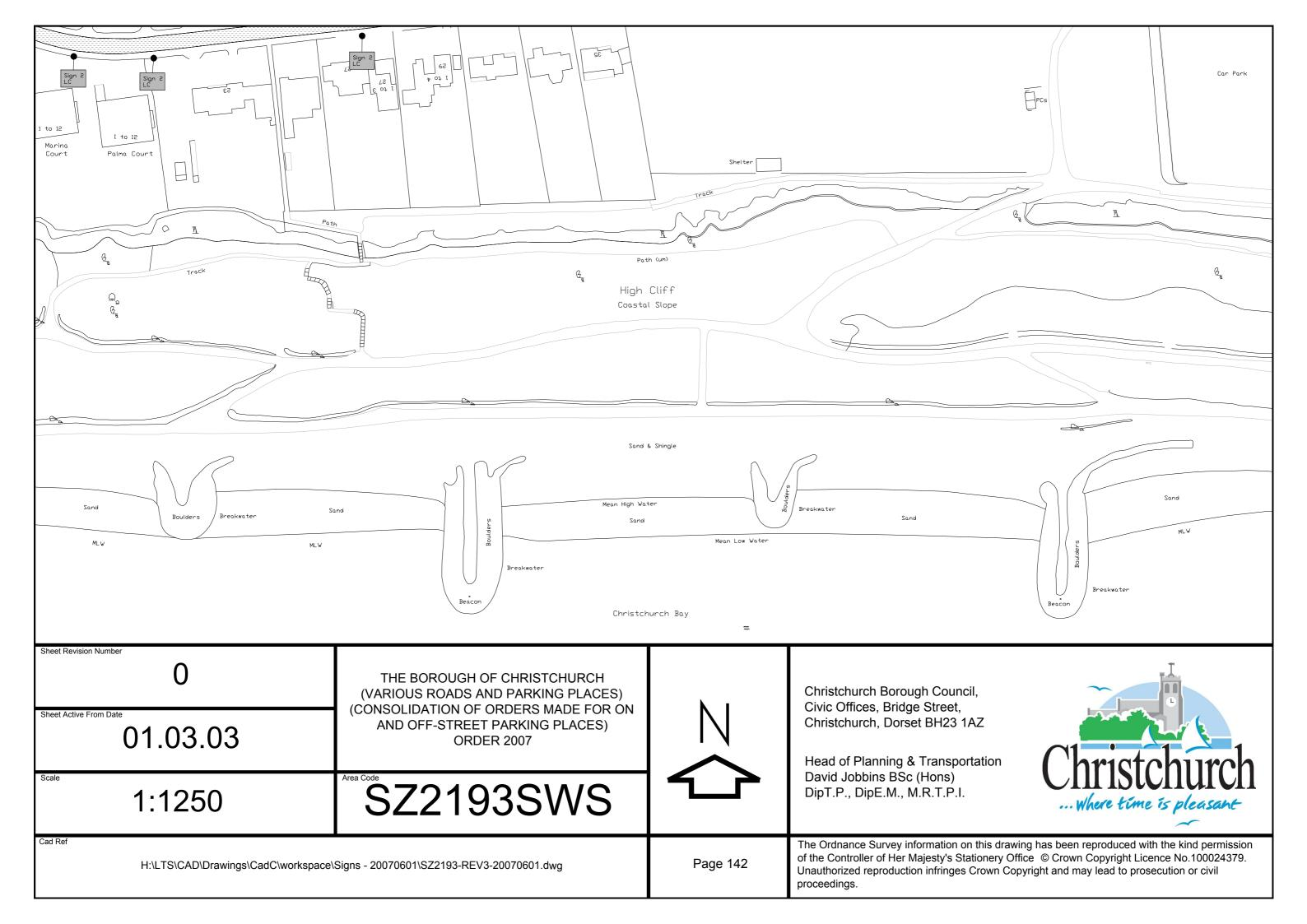


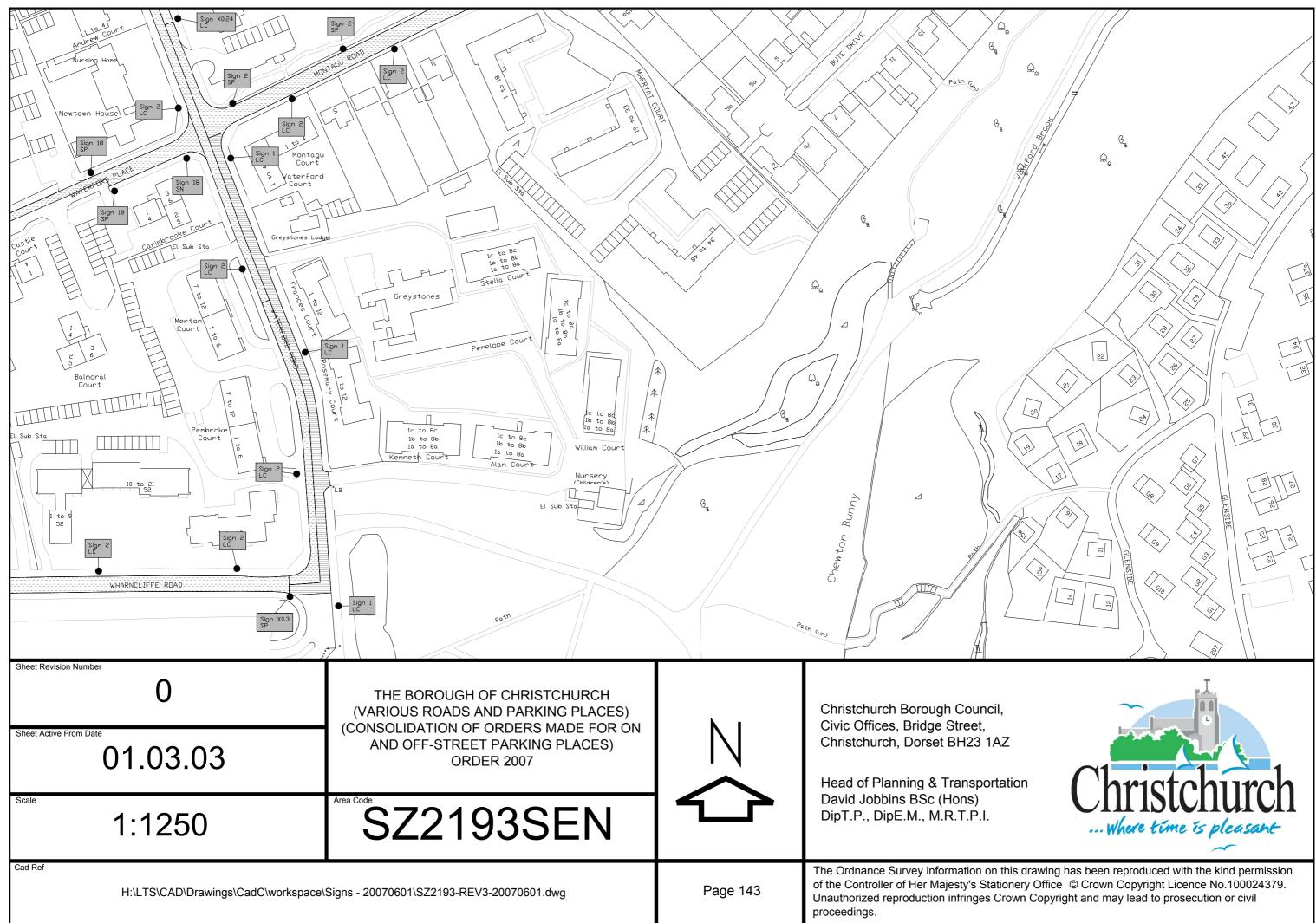


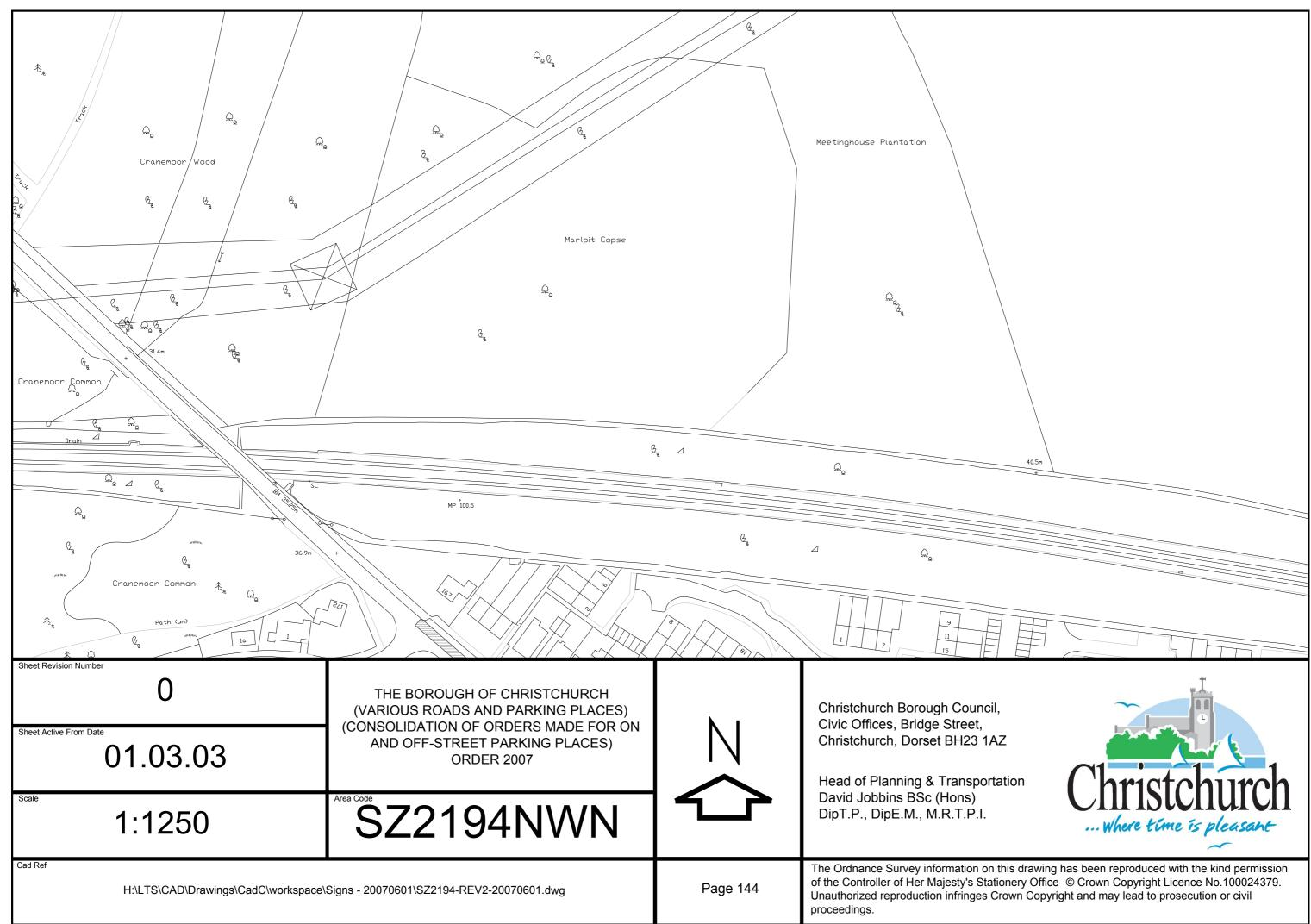


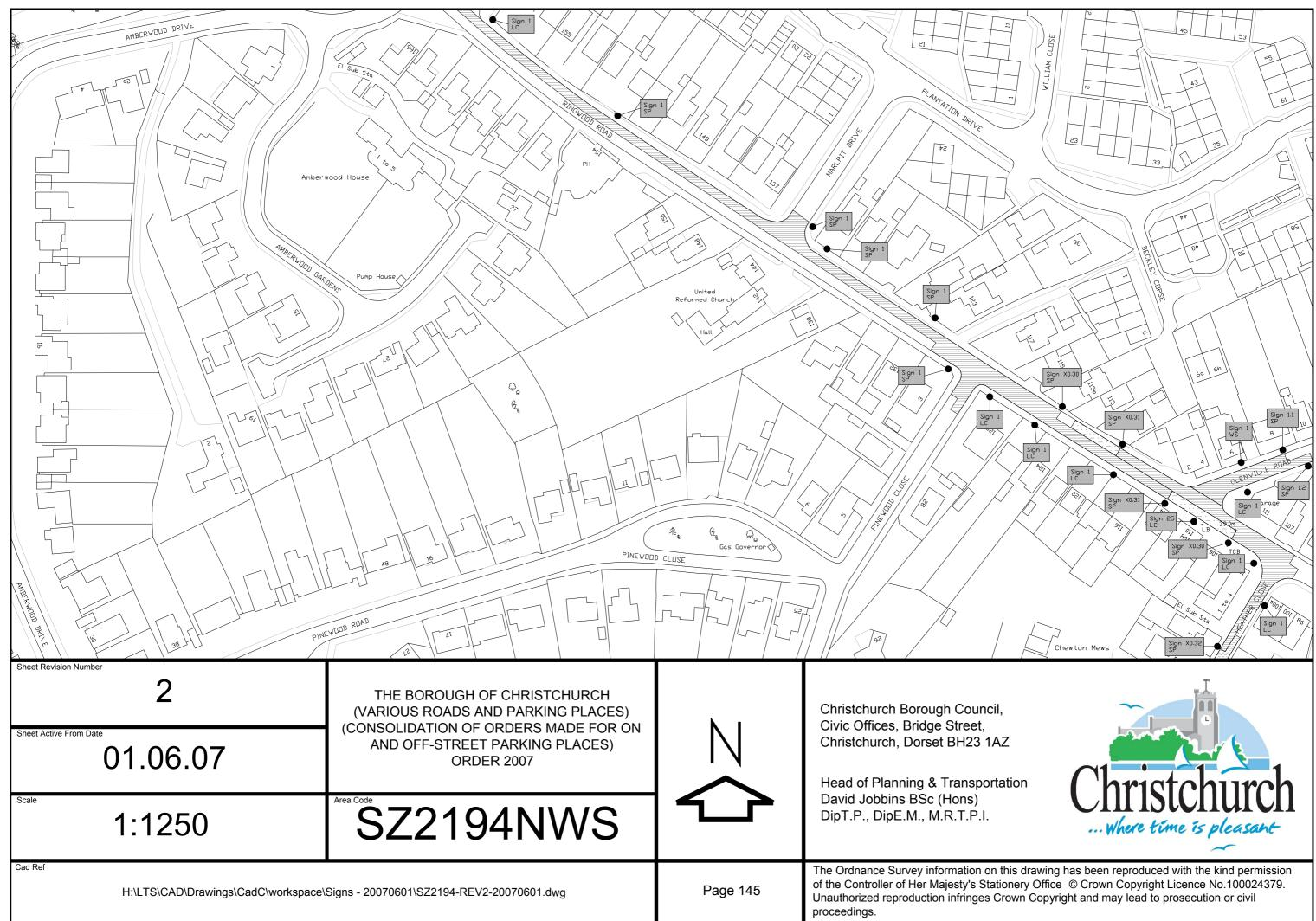


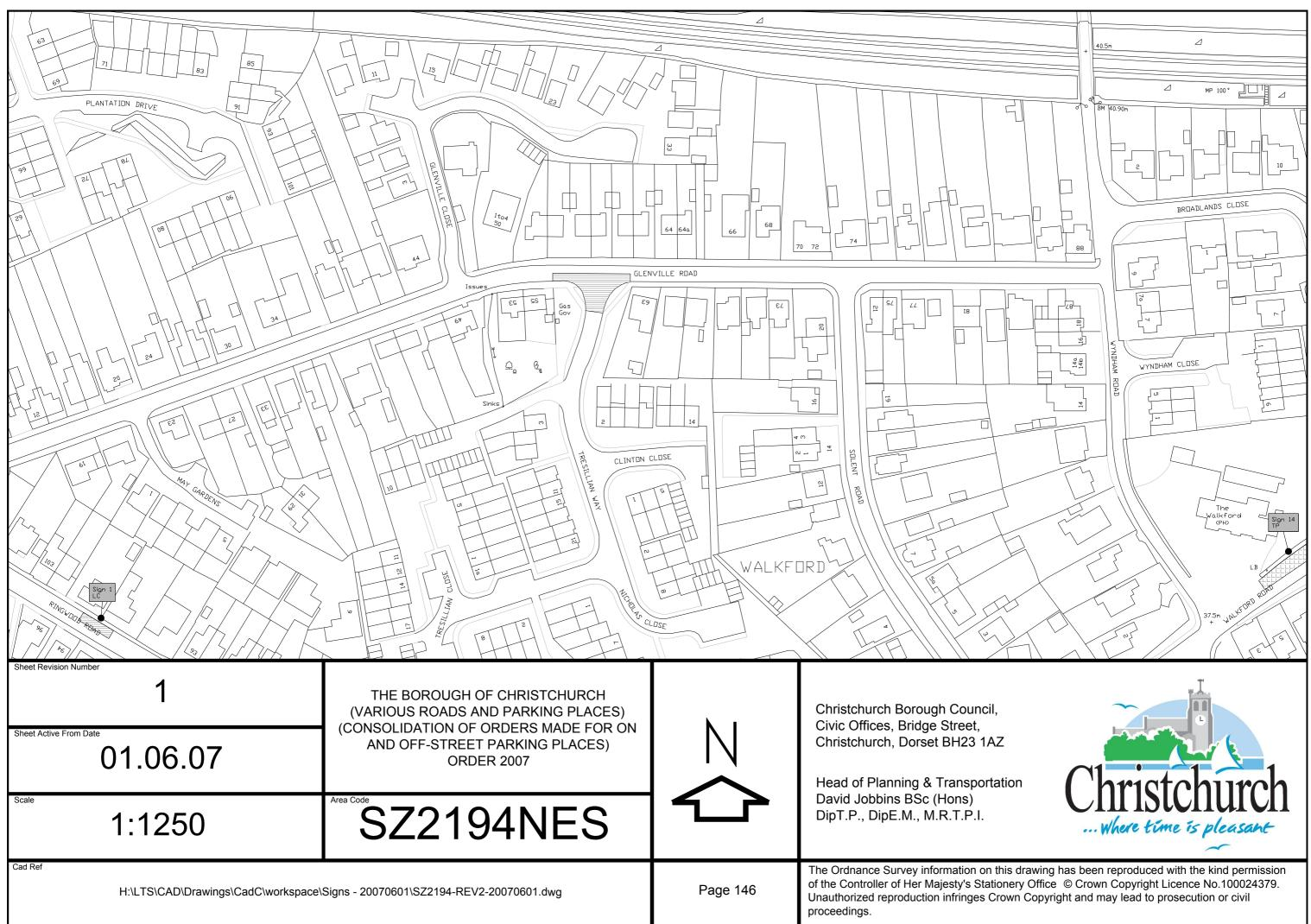


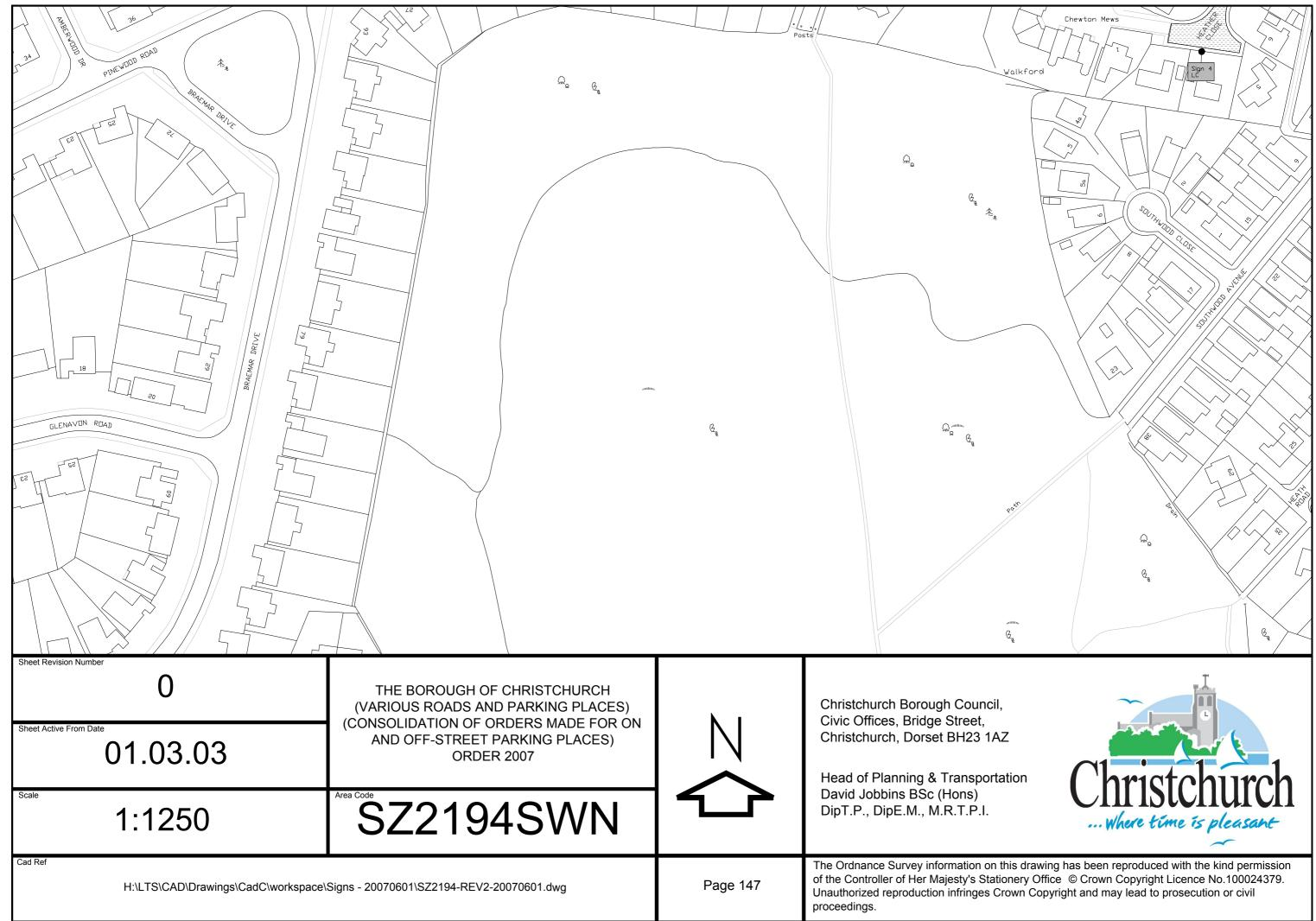


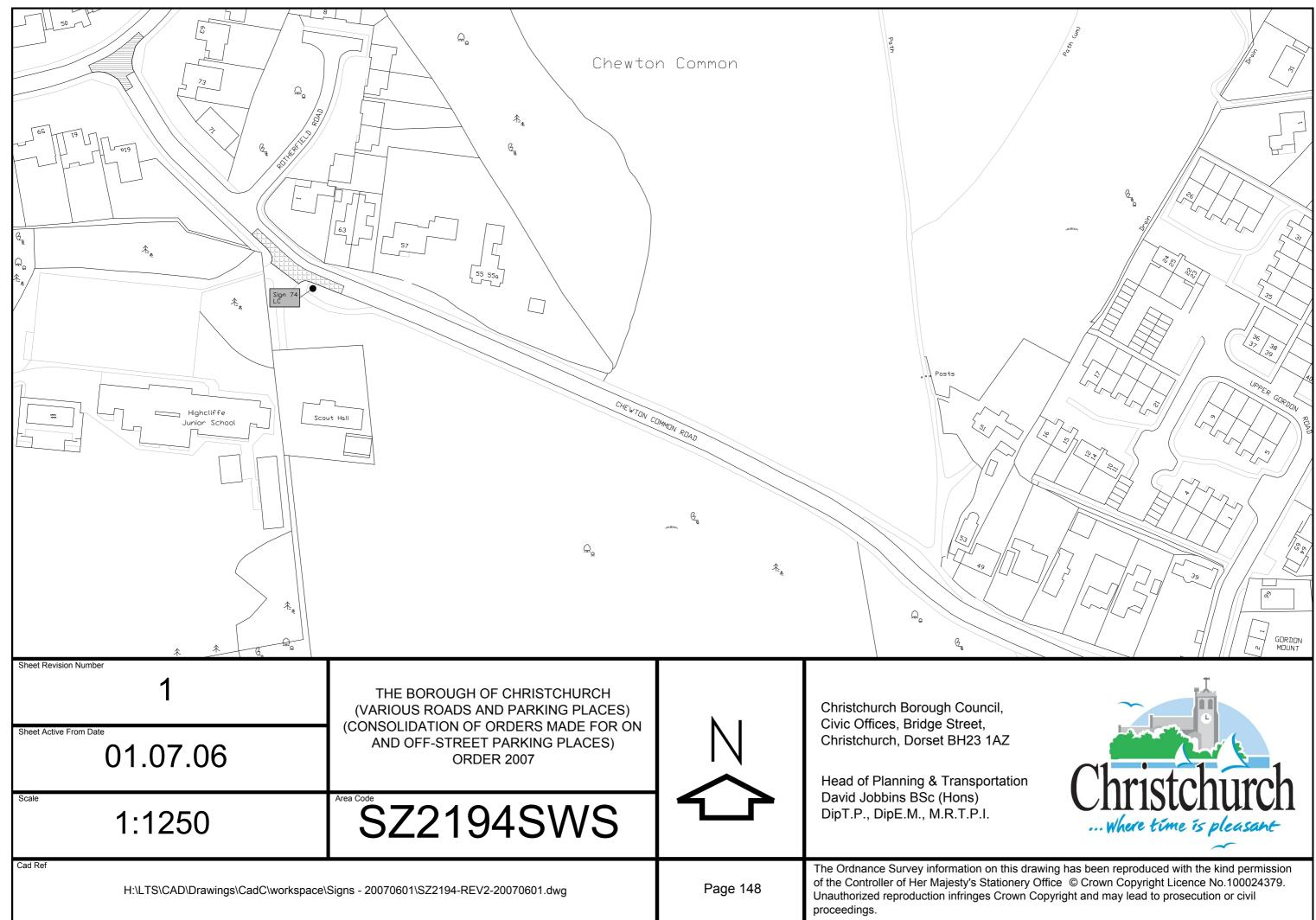






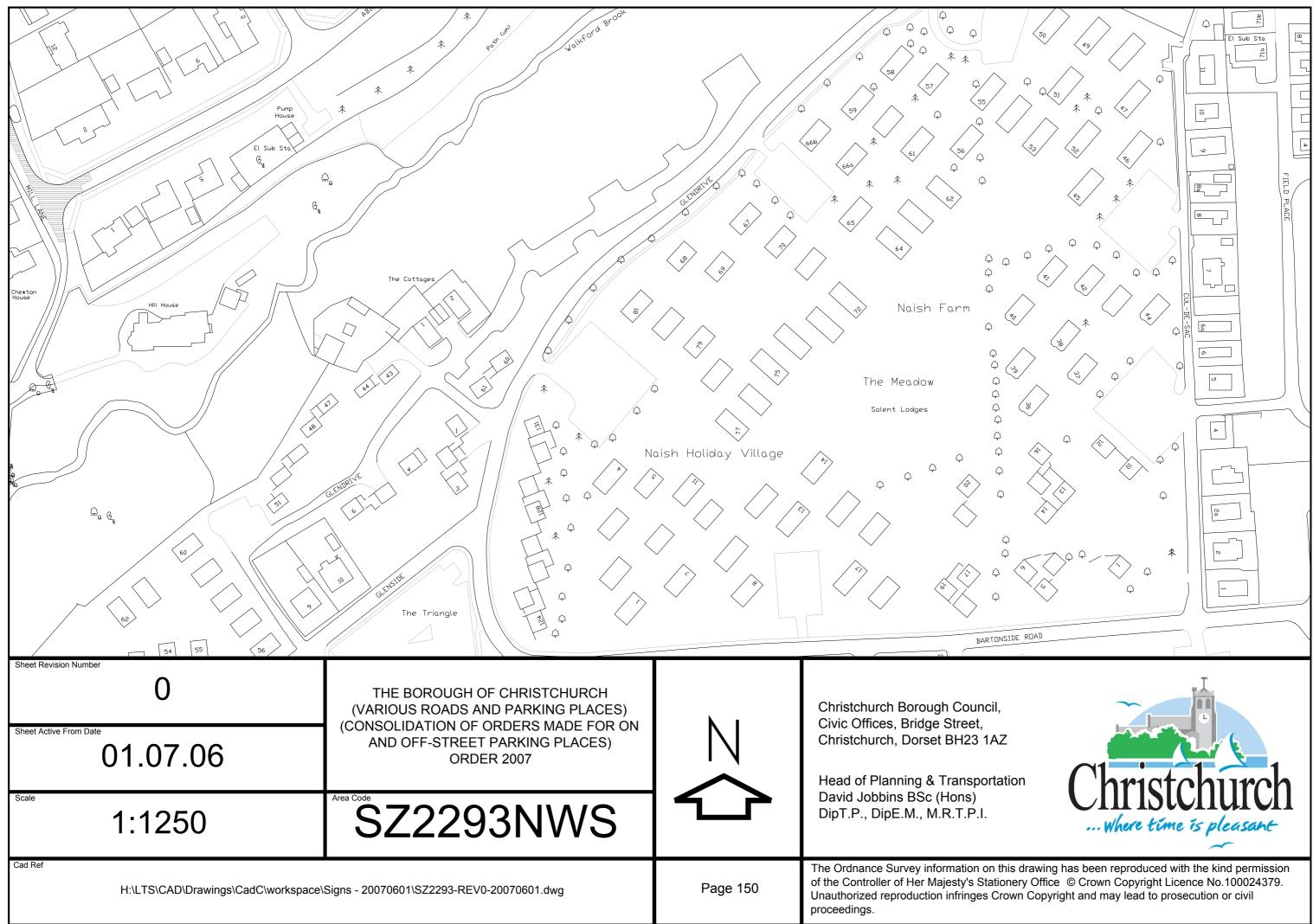






105 105 105 105 105 105 105 105	83 81 12 83 81 12 83 81 12 84 12 85 12 12 12 12 12 12 12 12 12 12	61 22	
SEUTHWEED AVENUE		Q	Re Ge CAD
	Lo Sta	e <sub>e</sub>	33.8m + Chewton Cor
HEATH READ			Sign 14
		Sign 14 BP	
Sheet Revision Number	THE BOROUGH OF CHRISTCHURCH (VARIOUS ROADS AND PARKING PLACES) (CONSOLIDATION OF ORDERS MADE FOR ON		Christchurch Borough Council, Civic Offices, Bridge Street,
Sheet Active From Date 01.03.03	AND OFF-STREET PARKING PLACES) ORDER 2007		Christchurch, Dorset BH23 1AZ Head of Planning & Transportation
<sup>Scale</sup> 1:1250	Area Code SZ2194SEN		David Jobbins BSc (Hons) DipT.P., DipE.M., M.R.T.P.I.
Cad Ref H:\LTS\CAD\Drawings\CadC\workspace\	Signs - 20070601\SZ2194-REV2-20070601.dwg	Page 149	The Ordnance Survey information on this of the Controller of Her Majesty's Stationer Unauthorized reproduction infringes Crown proceedings.





		BM 40.25m           A           OP	66 EL Sub Sta
El Sub Sta 28 30 32 34		567	
	t Gardens		
PREADLANES CI	15		
	ree look and a	T d dom	
			N FARM ROAD
			CHENTIAN
	Avenue	E ROAD	
Sheet Revision Number			
0	THE BOROUGH OF CHRISTCHURCH (VARIOUS ROADS AND PARKING PLACES)		Christchurch Borough Council,
Sheet Active From Date 01.03.03	(CONSOLIDATION OF ORDERS MADE FOR ON AND OFF-STREET PARKING PLACES) ORDER 2007	N	Civic Offices, Bridge Street, Christchurch, Dorset BH23 1AZ
UT.UJ.UJ Scale	Area Code		Head of Planning & Transportatio David Jobbins BSc (Hons)
1:1250	SZ2294NWS		DipT.P., DipE.M., M.R.T.P.I.
Cad Ref H:\LTS\CAD\Drawings\CadC\workspace\	Signs - 20070601\SZ2294-REV0-20070601.dwg	Page 151	The Ordnance Survey information on this of the Controller of Her Majesty's Stationer Unauthorized reproduction infringes Crown proceedings.

